# 2018-2019 ONE-YEAR ACTION PLAN FOR THE LOS ANGELES URBAN COUNTY VOLUME II of II

### DRAFT FOR PUBLIC REVIEW

**April 21, 2018** 

### COMMUNITY DEVELOPMENT COMMISSION/HOUSING AUTHORITY OF THE COUNTY OF LOS ANGELES

### MONIQUE KING-VIEHLAND

**Executive Director** 


Prepared by:
Western Economic Services, LLC
212 SE 18th Avenue
Portland, OR 97214
Phone: (503) 239-9091

www.westernes.com





### Introduction



### INTRODUCTION

Volume II of the 2018-2019 Action Plan comprises brief descriptions of all Fiscal Year 2018-2019 proposed activities, which will be implemented using Community Development Block Grant (CDBG), HOME Investment Partnerships Program (HOME), or Emergency Solutions Grant (ESG) funds. Volume II is organized by sections. Activities occurring primarily in the County's unincorporated areas are listed by District. Activities that provide services to all of the unincorporated areas and are not district specific are identified in the Countywide section. All city projects are listed by the city in which they occur. The Administrative section lists the amount of administrative costs funded for the Urban County. The amounts listed in the Unprogrammed Funds section represent the total unallocated funds for each city and district. Each activity summary includes the proposed accomplishments, national objective, the Housing and Urban Development (HUD) eligibility citation, priority need, and funding. This standard information is grouped into specific categories. Some of it appears in the form of codes prescribed by HUD or the Community Development Commission (CDC) (see Volume I, Appendix F). Below is an explanation of the various categories.

The **IDENTIFICATION** section provides basic information that classifies the activity for contact purposes.

- The **PROJECT NUMBER** is the administrative identification number assigned to the activity.
- The **PROJECT TITLE** identifies the activity's administrative title.
- The **OPERATING AGENCY** identifies the organization to receive federal funding.
- The **SUBRECIPIENT TYPE** identifies the type of organization receiving funding (e.g., a Community Based Organization (CBO), County Department, CDC Division or other).

The **ELIGIBILITY** section contains information and codes that identify under which HUD regulation the activity is eligible for funding.

- The **ACTIVITY CODE** describes the nature of the activity according to HUD prescribed categories.
- The **ELIGIBILITY CITATION** references the HUD regulation found in Title 24 of the Code of Federal Regulations, Part 570, which is the regulatory citation under which the activity is qualified.
- The **NATIONAL OBJECTIVE** identifies under which HUD prescribed national objective the activity qualifies.
- The **NATIONAL OBJECTIVE CITATION** references the HUD regulation found in Title 24 of the Code of Federal Regulations, Part 570, which is the national objective regulatory citation under which the activity is qualified.

The **PERFORMANCE MEASUREMENT** section identifies an objective and outcome measure for each activity.

- The **Objective** identifies the purpose of the activity. Each activity is assigned one of the following three objectives: (1) Creating Suitable Living Environments, (2) Providing Decent Housing, and (3) Creating Economic Opportunities.
- The **Outcome** identifies the type of change or result expected from the activity. Each activity is assigned one of the following three outcomes: (1) Availability/Accessibility, (2) Affordability, and (3) Sustainability.

The **GOALS AND ACCOMPLISHMENTS** section lists the specific need category the activity addresses and the proposed quantity of service.

- **PRIORITY NEED** identifies the specific need being addressed by the activity within categories prescribed by HUD.
- **PROPOSED ACCOMPLISHMENTS** lists the performance quantity to be achieved during the fiscal year.

• **PERFORMANCE INDICATOR** identifies the unit of measurement of the proposed accomplishment.


**FUNDING** lists the federal funding source and amount allocated to the activity. It also identifies other sources of leveraged funding.

The **PROJECT SUMMARY** describes the specific actions that the operating agency will undertake with the identified funding.

The **LOCATION** identifies the specific site address where an activity is being conducted.

The **SERVICE AREA** identifies each activity's location. For programs such as public service, the service area is defined by census tract. For site specific activities, such as building construction or rehabilitation, a specific site address is identified (see Location above).

### **Table of Contents**



### One-Year Action Plan for 2018-2019


### **VOLUME II**

Table	of	Contents
Table	Oi	Contents

Federal Regulation Citation	Section	Page
	Introduction	i-ii
§91.220(c)	1. 2018-2019 Action Plan Proposed Projects	
3 (-)	1.1 Districts	
	1 <sup>st</sup> District	
	2 <sup>nd</sup> District	
	3 <sup>rd</sup> District	
	4 <sup>th</sup> District	
	5 <sup>th</sup> District	89
	1.2 Cities	
	Agoura Hills	
	Arcadia	
	Azusa	113
	Bell	
	Beverly Hills	128
	Calabasas	
	Cerritos	133
	Claremont	135
	Commerce	139
	Covina	144
	Cudahy	157
	Culver City	164
	Diamond Bar	168
	Duarte	173
	El Segundo	175
	Hawaiian Gardens	177
	Hermosa Beach	180
	La Canada/Flintridge	182
	La Mirada	185
	La Puente	189
	La Verne	193
	Lawndale	196
	Lomita	199
	Malibu	204
	Manhattan Beach	206
	Maywood	208
	Monrovia	
	Rancho Palos Verdes	217

	Rolling Hills Estates	219
	San Dimas	221
	San Fernando	224
	San Gabriel	226
	San Marino	231
	Signal Hill	233
	South El Monte	235
	South Pasadena	238
	Temple City	241
	Torrance	
	Walnut	249
	West Hollywood	252
	Westlake Village	
1.3	County Loan Programs	
	County Economic Development Loan Program.	
1.4	Countywide	
	Countywide Proposed Projects	260
	ESG Activities	
	Float Loan	
	HOME Activities	
	Section 108 Repayment	
1.5	. ,	
1.6	Unprogrammed Funds	

### **Districts**



## 1st District

Thursday, April 12, 2018

#### Identification

Project No.: 1JP02X-18 Jurisdiction: 1st District

Project Title: Affordable Housing Disposition - District 1

Operating Agency: Economic and Housing Development Division

Subrecipient Type: Division of CDC

**Eligibility** 

Activity Code: 02 Disposition

Eligibility Citation: 570.201(b)

National Objective: LMH Low/Mod Housing

**Natl. Obj. Citation** 570.208(a)(3)

Performance Measurements

Objective: Decent Housing
Outcome: Affordability

Goals and Measurements

Priority Need: Housing

Proposed Accomplishments (Quantity): 1
Performance Indicator: Housing Units

**Funding** 

HUD Formula Grant Funding Source: CDBG Amount: \$20,000

### **Project Summary**

This project provides funding for the cost of disposing CDC-owned properties in the 1st Supervisorial District as well as the temporary property management of Community Development Commission-owned properties being held for the purposes of developing low- and moderate-income housing.

#### Identification

Project No.:1KE14A-18Jurisdiction:1st DistrictProject Title:Single Family Rehabilitation Loan Program (District 1)

Operating Agency: Economic and Housing Development Division

Subrecipient Type: Division of CDC

**Eligibility** 

Activity Code: 14A Rehabilitation: Single-Unit Residential

Eligibility Citation: 570.202

National Objective: LMH Low/Mod Housing

**Natl. Obj. Citation** 570.208(a)(3)

Performance Measurements

Objective: Decent Housing
Outcome: Affordability

Goals and Measurements

Priority Need: Housing

Proposed Accomplishments (Quantity): 37
Performance Indicator: Housing Units

**Funding** 

HUD Formula Grant Funding Source: CDBG Amount: \$1,500,000

#### **Project Summary**

This continuing activity provides loans not to exceed \$20,000 per household. Loan amounts for households approved for energy efficiency may be increased but not exceed \$30,000. Units must be owner occupied, single-family residential units located within the targeted areas of East Los Angeles, Walnut Park and Puente Valley. Improvements are for small scale safety related repairs including, but not limited to, roofing, electrical, plumbing, lead-based paint hazard measures, and accessibility modifications.

#### Identification

Project No.: 601224-18 Jurisdiction: 1st District

**Project Title:** F.I.E.S.T.A. Program

Operating Agency: New Horizons Caregivers Group

Subrecipient Type: CBO

**Eligibility** 

Activity Code: 05 Public Services (General)

Eligibility Citation: 570.201(e)

National Objective: LMC Low/Mod Limited Clientele

Natl. Obj. Citation 570.208(a)(2) (i)(B)

Performance Measurements

Objective: Suitable Living Environment
Outcome: Availability/Accessibility

Goals and Measurements

Priority Need: CD - Public Services
Proposed Accomplishments (Quantity): 335
Performance Indicator: People (General)

**Funding** 

**HUD Formula Grant Funding Source:** CDBG **Amount:** \$50,000

### **Project Summary**

This project will provide funds to run the FIESTA (Family Incentives Equals Students Taking Action) Program, which provides emergency food and free educational supplies to low-income families with at-risk students who attend Title I schools and live in the First Supervisoral District.

#### Service Area

Region	<u>Type</u>	<u>Population</u>	Low/Mod Pop
4066.01 Unincorporated - Covina	Census Tract	1,100	468
4066.02 Unincorporated - Covina	Census Tract	1,268	620
4069.01 Unincorporated - West Valinda	Census Tract	2,307	1,590
4069.02 Unincorporated - West Valinda	Census Tract	1,452	705
4070.01 Unincorporated - West Valinda	Census Tract	3,877	2,501
4070.02 Unincorporated - West Valinda	Census Tract	431	149
4070.02 Unincorporated - West Valinda/West Puente Valley	Census Tract	1,199	664
4073.01 Unincorporated - West Valinda	Census Tract	3,422	1,748
4073.02 Unincorporated - West Valinda/West Puente Valley	Census Tract	3,425	2,155
4075.01 Unincorporated - Valinda	Census Tract	2,562	1,415
4075.02 Unincorporated - Valinda	Census Tract	3,830	2,710
4078.01 Unincorporated - Valinda	Census Tract	4,875	2,715
4078.02 Unincorporated - Valinda	Census Tract	2,515	1,375
4079.00 Unincorporated - Covina	Census Tract	1,707	923

Thursday, April 12, 2018

Grand Total:			73,435	44,101	60.05 % Low/Mod
4083.03 Unincorporated - Avocado	D Heights/Bassett/North Whittier	Census Tract	4,195	1,610	
4083.02 Unincorporated - Pellissie	r	Census Tract	1,015	352	
4083.02 Unincorporated - Avocado	heights/Bassett/North Whittier	Census Tract	1,015	352	
4083.01 Unincorporated - Avocado	heights/Bassett/North Whittier	Census Tract	2,700	1,488	
4082.11 Unincorporated - East Val	linda (San Jose Hills)	Census Tract	600	245	
4082.02 Unincorporated - Avocado	D Heights/Bassett/North Whittier	Census Tract	703	456	
4082.02 Unincorporated - Avocado	D Heights/Bassett	Census Tract	168	111	
4081.41 Unincorporated - East Val	linda (San Jose Hills)	Census Tract	3,047	2,025	
4081.40 Unincorporated - East Val	linda (San Jose Hills)	Census Tract	2,485	1,810	
4081.40 Unincorporated - East Val	linda (San Jose Hills)	Census Tract	2,485	1,810	
4081.39 Unincorporated - East Val	linda (San Jose Hills)	Census Tract	4,360	3,085	
4081.38 Unincorporated - East Val	linda (San Jose Hills)	Census Tract	6,270	4,880	
4081.37 Unincorporated - East Val	linda (San Jose Hills)	Census Tract	2,213	1,274	
4081.33 Unincorporated - East Val	linda (San Jose Hills)	Census Tract	1,385	1,102	
4080.03 Unincorporated - Covina		Census Tract	3,857	2,335	
4079.00 Unincorporated - Valinda		Census Tract	2,967	1,428	
		•	•		

### Identification

Project No.: 601387-18 Jurisdiction: 1st District

Project Title: Senior Empowerment Program - Union Pacific

Operating Agency: YWCA of Greater Los Angeles

Subrecipient Type: CBO

**Eligibility** 

Activity Code: 05A Senior Services

Eligibility Citation: 570.201(e)

National Objective: LMC Low/Mod Limited Clientele

Natl. Obj. Citation 570.208(a)(2) (i)(A)

Performance Measurements

Objective: Suitable Living Environment
Outcome: Availability/Accessibility

Goals and Measurements

Priority Need: CD - Senior Programs
Proposed Accomplishments (Quantity): 100
Performance Indicator: People (General)

**Funding** 

HUD Formula Grant Funding Source: CDBG Amount: \$30,000

### **Project Summary**

This continuing program assists seniors in remaining healthy and active through participation in recreational, educational and leisure activities.

#### Service Area

Region 5302.02 Unincorporated - East Los Angeles	<u>Type</u> Census Tract	Population 1,280	Low/Mod Pop 948
5303.01 Unincorporated - East Los Angeles	Census Tract	2,275	1,080
5303.02 Unincorporated - East Los Angeles	Census Tract	6,555	4,960
5304.00 Unincorporated - East Los Angeles	Census Tract	2,535	1,988
5305.00 Unincorporated - East Los Angeles	Census Tract	4,640	3,115
5306.01 Unincorporated - East Los Angeles	Census Tract	3,480	2,415
5306.02 Unincorporated - East Los Angeles	Census Tract	1,100	840
5307.00 Unincorporated - East Los Angeles	Census Tract	2,065	1,405
5308.01 Unincorporated - East Los Angeles	Census Tract	6,185	5,135
5308.02 Unincorporated - East Los Angeles	Census Tract	3,380	2,130
5309.01 Unincorporated - East Los Angeles	Census Tract	3,860	2,880
5309.02 Unincorporated - East Los Angeles	Census Tract	3,940	3,265
5310.00 Unincorporated - East Los Angeles	Census Tract	5,225	3,615
5311.01 Unincorporated - East Los Angeles	Census Tract	5,080	4,040

5311.02 Unincorporated - East Los Angeles	Census Tract	2,905	2,025	
5312.01 Unincorporated - East Los Angeles	Census Tract	5,390	4,345	
5312.02 Unincorporated - East Los Angeles	Census Tract	4,165	3,440	
5313.01 Unincorporated - East Los Angeles	Census Tract	5,420	3,925	
5313.02 Unincorporated - East Los Angeles	Census Tract	6,355	5,460	
5315.02 Unincorporated - East Los Angeles	Census Tract	3,230	2,410	
5315.03 Unincorporated - East Los Angeles	Census Tract	3,180	2,580	
5315.04 Unincorporated - East Los Angeles	Census Tract	4,325	3,340	
5316.02 Unincorporated - East Los Angeles	Census Tract	4,555	3,725	
5316.03 Unincorporated - East Los Angeles	Census Tract	3,595	2,910	
5316.04 Unincorporated - East Los Angeles	Census Tract	3,655	3,030	
5317.01 Unincorporated - East Los Angeles	Census Tract	5,910	4,335	
5317.02 Unincorporated - East Los Angeles	Census Tract	4,315	3,545	
5318.00 Unincorporated - East Los Angeles	Census Tract	4,267	3,150	
5319.01 Unincorporated - East Los Angeles	Census Tract	6,010	4,345	
5319.02 Unincorporated - East Los Angeles	Census Tract	3,972	2,568	
Grand Total:		122,849	92,949	75.66 % Low/Mod

#### Identification

Project No.: 601388-18 Jurisdiction: 1st District

Project Title: Youth Development Program - Union Pacific

Operating Agency: YWCA of Greater Los Angeles

Subrecipient Type: CBO

#### **Eligibility**

Activity Code: 05D Youth Services

Eligibility Citation: 570.201(e)

National Objective: LMC Low/Mod Limited Clientele

**Natl. Obj. Citation** 570.208(a)(2) (i)(B)

#### Performance Measurements

Objective: Suitable Living Environment
Outcome: Availability/Accessibility

#### Goals and Measurements

Priority Need: CD - Youth Programs
Proposed Accomplishments (Quantity): 50
Performance Indicator: People (General)

#### Funding

**HUD Formula Grant Funding Source**: CDBG **Amount**: \$30,000

#### **Project Summary**

This continuing youth program provides educatinal tools, life skills, financial literacy, cultural awareness, preparation for the California High School Exit Exam to both girls and boys aged 13 to 19 during the critical hours after school.

### Service Area

Region	<u>Type</u>	<u>Population</u>	Low/Mod Pop
5302.02 Unincorporated - East Los Angeles	Census Tract	1,280	948
5303.01 Unincorporated - East Los Angeles	Census Tract	2,275	1,080
5303.02 Unincorporated - East Los Angeles	Census Tract	6,555	4,960
5304.00 Unincorporated - East Los Angeles	Census Tract	2,535	1,988
5305.00 Unincorporated - East Los Angeles	Census Tract	4,640	3,115
5306.01 Unincorporated - East Los Angeles	Census Tract	3,480	2,415
5306.02 Unincorporated - East Los Angeles	Census Tract	1,100	840
5307.00 Unincorporated - East Los Angeles	Census Tract	2,065	1,405
5308.01 Unincorporated - East Los Angeles	Census Tract	6,185	5,135
5308.02 Unincorporated - East Los Angeles	Census Tract	3,380	2,130
5309.01 Unincorporated - East Los Angeles	Census Tract	3,860	2,880
5309.02 Unincorporated - East Los Angeles	Census Tract	3,940	3,265
5310.00 Unincorporated - East Los Angeles	Census Tract	5,225	3,615
5311.01 Unincorporated - East Los Angeles	Census Tract	5,080	4,040

Grand Total:		122,849	92,949	75.66 % Low/Mod
5319.02 Unincorporated - East Los Angeles	Census Tract	3,972	2,568	
5319.01 Unincorporated - East Los Angeles	Census Tract	6,010	4,345	
5318.00 Unincorporated - East Los Angeles	Census Tract	4,267	3,150	
5317.02 Unincorporated - East Los Angeles	Census Tract	4,315	3,545	
5317.01 Unincorporated - East Los Angeles	Census Tract	5,910	4,335	
5316.04 Unincorporated - East Los Angeles	Census Tract	3,655	3,030	
5316.03 Unincorporated - East Los Angeles	Census Tract	3,595	2,910	
5316.02 Unincorporated - East Los Angeles	Census Tract	4,555	3,725	
5315.04 Unincorporated - East Los Angeles	Census Tract	4,325	3,340	
5315.03 Unincorporated - East Los Angeles	Census Tract	3,180	2,580	
5315.02 Unincorporated - East Los Angeles	Census Tract	3,230	2,410	
5313.02 Unincorporated - East Los Angeles	Census Tract	6,355	5,460	
5313.01 Unincorporated - East Los Angeles	Census Tract	5,420	3,925	
5312.02 Unincorporated - East Los Angeles	Census Tract	4,165	3,440	
5312.01 Unincorporated - East Los Angeles	Census Tract	5,390	4,345	
5311.02 Unincorporated - East Los Angeles	Census Tract	2,905	2,025	

#### Identification

Project No.: 601469-18 Jurisdiction: 1st District

Project Title: Maravilla/Disposition

Operating Agency: Economic and Housing Development Division

Subrecipient Type: Division of CDC

Eligibility

Activity Code: 02 Disposition

Eligibility Citation: 570.201(b)

National Objective: LMA Low/Mod Area

Natl. Obj. Citation 570.208(a)(1) (i)

Performance Measurements

**Objective:** Creating Economic Opportunity

Outcome: Sustainability

Goals and Measurements

Priority Need: CD - Economic

Development

Proposed Accomplishments (Quantity): 4,640 Performance Indicator: People (General)

**Funding** 

HUD Formula Grant Funding Source: CDBG Amount: \$35,000

### **Project Summary**

This continuing activity provides funding for the cost of disposing CDC-owned properties located in Maravilla as well as the temporary property management of properties being held until they can be disposed of for neighborhood commercial-retail or medical/office uses.

#### Identification

Project No.: 601638-18 Jurisdiction: 1st District

Project Title: Project STAR (Sunkist)

Operating Agency: County of L.A. Public Library

Subrecipient Type: L.A. County Dept.

**Eligibility** 

Activity Code: 05L Child Care Services

Eligibility Citation: 570.201(e)

National Objective: LMC Low/Mod Limited Clientele

Natl. Obj. Citation 570.208(a)(2) (i)(B)

Performance Measurements

Objective: Suitable Living Environment
Outcome: Availability/Accessibility

**Goals and Measurements** 

Priority Need: CD - Youth Programs
Proposed Accomplishments (Quantity): 50
Performance Indicator: People (General)

**Funding** 

HUD Formula Grant Funding Source: CDBG Amount: \$30,000

### **Project Summary**

This continuing project provides assistance to predominately low and moderate-income "at risk" students to guide them to meet their homework and tutorial needs resulting in students becoming more successful in school.

#### Identification

Project No.: 601753-18 Jurisdiction: 1st District

Project Title: Senior Empowerment Program - Walnut Park

Operating Agency: YWCA of Greater Los Angeles

Subrecipient Type: CBO

#### **Eligibility**

Activity Code: 05A Senior Services

Eligibility Citation: 570.201(e)

National Objective: LMC Low/Mod Limited Clientele

**Natl. Obj. Citation** 570.208(a)(2) (i)(A)

#### Performance Measurements

Objective: Suitable Living Environment
Outcome: Availability/Accessibility

#### Goals and Measurements

Priority Need: CD - Senior Programs
Proposed Accomplishments (Quantity): 75
Performance Indicator: People (General)

#### **Funding**

HUD Formula Grant Funding Source: CDBG Amount: \$30,000

### **Project Summary**

This new program assists seniors in remaining healthy and active through participation in educational seminars to increase and maintain health, recreation activities to increase movement and empowerment skills, social networking events to increase socialization and decrease isolation, financial literacy seminars to increase financial stability, and strategic ways to eliminate racism.

#### Service Area

Region	<u>Type</u>	<u>Population</u>	Low/Mod Pop
5327.00 BG 1 Unincorporated - Florence-Firestone	Block Groups	1,025	635
5327.00 BG 2 Unincorporated - Florence-Firestone	Block Groups	755	610
5328.00 BG 1 Unincorporated - Florence-Firestone	Block Groups	1,685	1,110
5328.00 BG 2 Unincorporated - Florence-Firestone	Block Groups	2,305	1,930
5329.00 BG 1 Unincorporated - Florence-Firestone	Block Groups	670	640
5329.00 BG 2 Unincorporated - Florence-Firestone	Block Groups	1,430	1,220
5329.00 BG 3 Unincorporated - Florence-Firestone	Block Groups	2,550	2,025
5329.00 BG 4 Unincorporated - Florence-Firestone	Block Groups	1,665	1,620
5330.01 BG 1 Unincorporated - Florence-Firestone	Block Groups	2,110	1,500
5330.01 BG 2 Unincorporated - Florence-Firestone	Block Groups	570	465
5330.01 BG 3 Unincorporated - Florence-Firestone	Block Groups	1,255	850
5330.02 BG 1 Unincorporated - Florence-Firestone	Block Groups	995	755
5330.02 BG 2 Unincorporated - Florence-Firestone	Block Groups	802	542

	•	•		
5347.00 BG 1 Unincorporated - Walnut Park	Block Groups	4,135	2,685	
5348.02 BG 1 Unincorporated - Walnut Park	Block Groups	2,025	1,035	
5348.02 BG 2 Unincorporated - Walnut Park	Block Groups	1,155	660	
5348.03 BG 1 Unincorporated - Walnut Park	Block Groups	3,975	3,380	
5348.03 BG 2 Unincorporated - Walnut Park	Block Groups	1,365	1,240	
5348.04 BG 1 Unincorporated - Walnut Park	Block Groups	2,465	2,210	
5348.04 BG 2 Unincorporated - Walnut Park	Block Groups	1,565	1,500	
5349.00 BG 1 Unincorporated - Florence-Firestone	Block Groups	1,425	1,380	
5349.00 BG 2 Unincorporated - Florence-Firestone	Block Groups	1,850	1,470	
5349.00 BG 3 Unincorporated - Florence-Firestone	Block Groups	1,945	1,390	
5349.00 BG 4 Unincorporated - Florence-Firestone	Block Groups	1,655	895	
5350.01 BG 1 Unincorporated - Florence-Firestone	Block Groups	2,260	1,400	
5350.01 BG 2 Unincorporated - Florence-Firestone	Block Groups	870	650	
5350.01 BG 3 Unincorporated - Florence-Firestone	Block Groups	1,630	1,355	
5350.02 BG 1 Unincorporated - Florence-Firestone	Block Groups	1,425	1,175	
5350.02 BG 2 Unincorporated - Florence-Firestone	Block Groups	585	445	
5350.02 BG 3 Unincorporated - Florence-Firestone	Block Groups	1,155	1,085	
5351.01 BG 1 Unincorporated - Florence-Firestone	Block Groups	1,765	1,270	
5351.01 BG 2 Unincorporated - Florence-Firestone	Block Groups	1,015	915	
5351.01 BG 3 Unincorporated - Florence-Firestone	Block Groups	525	340	
5351.01 BG 4 Unincorporated - Florence-Firestone	Block Groups	2,245	1,865	
5351.01 BG 5 Unincorporated - Florence-Firestone	Block Groups	1,635	1,295	
5351.02 BG 2 Unincorporated - Florence-Firestone	Block Groups	2,285	1,935	
5353.00 BG 1 Unincorporated - Florence-Firestone	Block Groups	1,065	905	
5353.00 BG 2 Unincorporated - Florence-Firestone	Block Groups	820	820	
5353.00 BG 3 Unincorporated - Florence-Firestone	Block Groups	1,575	1,365	
Grand Total:		62,232	48,567	78.04 % Low/Mod

#### Identification

Project No.: 601826-18 Jurisdiction: 1st District

Project Title: Valleydale Park Recreation Programs

Operating Agency: Department of Parks and Recreation

Subrecipient Type: L.A. County Dept.

Eligibility

Activity Code: 05D Youth Services

Eligibility Citation: 570.201(e)

National Objective: LMC Low/Mod Limited Clientele

Natl. Obj. Citation 570.208(a)(2) (i)(B)

Performance Measurements

Objective: Suitable Living Environment
Outcome: Availability/Accessibility

Goals and Measurements

Priority Need: CD - Youth Programs
Proposed Accomplishments (Quantity): 68
Performance Indicator: People (General)

**Funding** 

HUD Formula Grant Funding Source: CDBG Amount: \$25,000

### **Project Summary**

The continuing educational and recreational CDBG programs offered at Valleydale Park are designed to meet the needs of youth from low- and moderate-income households, of the unincorporated areas of the County of Los Angeles First Supervisorial District.

### Service Area

Region	<u>Type</u>	<u>Population</u>	Low/Mod Pop	
Unincorporated - Azusa	City/Community	13,017	7,961	
Unincorporated - Covina	City/Community	34,524	16,818	
Grand Total:		47,541	24,779	52.12 % Low/Mod

#### Identification

Project No.: 601827-18 Jurisdiction: 1st District

**Project Title:** Unincorporated Areas Small Business Initiative **Operating Agency:** Department of Consumer and Business Affairs

Subrecipient Type: L.A. County Dept.

**Eligibility** 

Activity Code: 18B ED Direct: Technical Assistance

Eligibility Citation: 570.203(b)

National Objective: LMA Low/Mod Area

Natl. Obj. Citation 570.208(a)(1) (i)

Performance Measurements

**Objective:** Creating Economic Opportunity

Outcome: Sustainability

Goals and Measurements

Priority Need: CD - Economic

Development

**Proposed Accomplishments (Quantity):** 150

Performance Indicator: Businesses

**Funding** 

**HUD Formula Grant Funding Source:** CDBG **Amount:** \$111,000

### **Project Summary**

This continuing program funds a Small Business District Liaison ("Liaison") to interact directly and consistently with the community, business associations, and local merchants to receive ongoing feedback on their needs to stimulate local business growth. The Liaison maintains business relationships and provides technical assistance to local business organizations in low- and moderate-income areas.

#### Service Area

Region	<u>Type</u>	<u>Population</u>	Low/Mod Pop
4079.00 Unincorporated - Covina	Census Tract	1,707	923
4080.03 Unincorporated - Covina	Census Tract	3,857	2,335
4081.33 Unincorporated - East Valinda (San Jose Hills)	Census Tract	1,385	1,102
4081.37 Unincorporated - East Valinda (San Jose Hills)	Census Tract	2,213	1,274
4081.38 Unincorporated - East Valinda (San Jose Hills)	Census Tract	6,270	4,880
4081.39 Unincorporated - East Valinda (San Jose Hills)	Census Tract	4,360	3,085
4081.40 Unincorporated - East Valinda (San Jose Hills)	Census Tract	2,485	1,810
4081.41 Unincorporated - East Valinda (San Jose Hills)	Census Tract	3,047	2,025
4082.02 Unincorporated - Avocado Heights/Bassett	Census Tract	168	111
4082.02 Unincorporated - Avocado Heights/Bassett/North Whittier	Census Tract	703	456
4082.02 Unincorporated - Hacienda Heights	Census Tract	168	111
4083.01 Unincorporated - Avocado Heights/Bassett/North Whittier	Census Tract	2,700	1,488
4331.02 Unincorporated - El Monte	Census Tract	1,010	810

4340.03 Unincorporated - South El Monte	Census Tract	1,389	883
5302.02 Unincorporated - East Los Angeles	Census Tract	1,280	948
5303.02 Unincorporated - East Los Angeles	Census Tract	6,555	4,960
5304.00 Unincorporated - East Los Angeles	Census Tract	2,535	1,988
5305.00 Unincorporated - East Los Angeles	Census Tract	4,640	3,115
5306.01 Unincorporated - East Los Angeles	Census Tract	3,480	2,415
5306.02 Unincorporated - East Los Angeles	Census Tract	1,100	840
5307.00 Unincorporated - East Los Angeles	Census Tract	2,065	1,405
5308.01 Unincorporated - East Los Angeles	Census Tract	6,185	5,135
5308.02 Unincorporated - East Los Angeles	Census Tract	3,380	2,130
5309.01 Unincorporated - East Los Angeles	Census Tract	3,860	2,880
5309.02 Unincorporated - East Los Angeles	Census Tract	3,940	3,265
5310.00 Unincorporated - East Los Angeles	Census Tract	5,225	3,615
5311.01 Unincorporated - East Los Angeles	Census Tract	5,080	4,040
5311.02 Unincorporated - East Los Angeles	Census Tract	2,905	2,025
5312.01 Unincorporated - East Los Angeles	Census Tract	5,390	4,345
5312.02 Unincorporated - East Los Angeles	Census Tract	4,165	3,440
5313.01 Unincorporated - East Los Angeles	Census Tract	5,420	3,925
5313.02 Unincorporated - East Los Angeles	Census Tract	6,355	5,460
5315.02 Unincorporated - East Los Angeles	Census Tract	3,230	2,410
5315.03 Unincorporated - East Los Angeles	Census Tract	3,180	2,580
5315.04 Unincorporated - East Los Angeles	Census Tract	4,325	3,340
5316.02 Unincorporated - East Los Angeles	Census Tract	4,555	3,725
5316.03 Unincorporated - East Los Angeles	Census Tract	3,595	2,910
5316.04 Unincorporated - East Los Angeles	Census Tract	3,655	3,030
5317.01 Unincorporated - East Los Angeles	Census Tract	5,910	4,335
5317.02 Unincorporated - East Los Angeles	Census Tract	4,315	3,545
5318.00 Unincorporated - East Los Angeles	Census Tract	4,267	3,150
5319.01 Unincorporated - East Los Angeles	Census Tract	6,010	4,345
5319.02 Unincorporated - East Los Angeles	Census Tract	3,972	2,568
5347.00 Unincorporated - Walnut Park	Census Tract	4,135	2,685

	<b>P C C C C C C C C C C</b>	. 0,000		
5348.02 Unincorporated - Walnut Park	Census Tract	3,180	1,695	
5348.03 Unincorporated - Walnut Park	Census Tract	5,340	4,620	
5348.04 Unincorporated - Walnut Park	Census Tract	4,030	3,710	
4006.04 Unincorporated - Azusa	Census Tract	640	463	
4017.04 Unincorporated - Claremont	Census Tract	1,032	645	
4041.00 Unincorporated - Azusa	Census Tract	3,287	1,973	
4042.02 Unincorporated - Azusa	Census Tract	1,607	1,088	
4045.01 Unincorporated - Azusa	Census Tract	1,318	778	
4045.03 Unincorporated - Azusa	Census Tract	1,662	1,090	
4045.04 Unincorporated - Azusa	Census Tract	2,477	1,923	
4047.03 Unincorporated - West Valinda	Census Tract	1,450	728	
4053.01 Unincorporated - Covina	Census Tract	792	558	
4054.00 Unincorporated - Covina	Census Tract	3,745	1,875	
4055.00 Unincorporated - Covina	Census Tract	755	390	
4069.01 Unincorporated - West Valinda	Census Tract	2,307	1,590	
4070.01 Unincorporated - West Valinda	Census Tract	3,877	2,501	
4070.02 Unincorporated - West Valinda	Census Tract	431	149	
4073.01 Unincorporated - West Valinda	Census Tract	3,422	1,748	
4073.02 Unincorporated - West Valinda/West Puente Valley	Census Tract	3,425	2,155	
4075.01 Unincorporated - Valinda	Census Tract	2,562	1,415	
4075.02 Unincorporated - Valinda	Census Tract	3,830	2,710	
4078.01 Unincorporated - Valinda	Census Tract	4,875	2,715	
4078.02 Unincorporated - Valinda	Census Tract	2,515	1,375	
Grand Total:		214,730	153,741	71.60 % Low/Mod

#### Identification

Project No.: 601829-18 Jurisdiction: 1st District

Project Title: Salazar Park Recreation Program

Operating Agency: Department of Parks and Recreation

Subrecipient Type: L.A. County Dept.

**Eligibility** 

Activity Code: 05 Public Services (General)

Eligibility Citation: 570.201(e)

National Objective: LMC Low/Mod Limited Clientele

Natl. Obj. Citation 570.208(a)(2) (i)(B)

Performance Measurements

Objective: Suitable Living Environment
Outcome: Availability/Accessibility

Goals and Measurements

Priority Need: CD - Public Services
Proposed Accomplishments (Quantity): 125
Performance Indicator: People (General)

**Funding** 

HUD Formula Grant Funding Source: CDBG Amount: \$30,000

### **Project Summary**

The continuing educational and recreational program offered at Salazar Park is designed to meet the needs of low- and moderate-income families, from the targeted unincorporated areas of the County of Los Angeles First Supervisorial District.

Location

Name: Ruben Salazar Park
Address: 3864 Whittier Blvd

City: Los Angeles ZIP: 90023

Service Area

RegionTypePopulationLow/Mod PopUnincorporated - Bandini IslandsCity/Community623465Unincorporated - East Los AngelesCity/Community122,84992,949

Grand Total: 123,472 93,414 75.66 % Low/Mod

#### Identification

Project No.: 601899-18 Jurisdiction: 1st District

Project Title: Rimgrove Park Recreation Program

Operating Agency: Department of Parks and Recreation

Subrecipient Type: L.A. County Dept.

**Eligibility** 

Activity Code: 05D Youth Services

Eligibility Citation: 570.201(e)

National Objective: LMC Low/Mod Limited Clientele

Natl. Obj. Citation 570.208(a)(2) (i)(B)

Performance Measurements

Objective: Suitable Living Environment
Outcome: Availability/Accessibility

Goals and Measurements

Priority Need: CD - Youth Programs
Proposed Accomplishments (Quantity): 100
Performance Indicator: People (General)

**Funding** 

HUD Formula Grant Funding Source: CDBG Amount: \$20,000

### **Project Summary**

The Teen Club program offered at Rimgrove Park is designed to meet the needs of low- and moderate-income families, from the targeted unincorporated areas of the County of Los Angeles First Supervisorial District.

Location

Name: Rimgrove Drive Park
Address: 747 N Rimgrove Dr

City: Valinda ZIP: 91744

Service Area

RegionTypePopulationLow/Mod Pop4078.01 Unincorporated - ValindaCensus Tract4,8752,7154078.02 Unincorporated - ValindaCensus Tract2,5151,375

Grand Total: 7,390 4,090 55.35 % Low/Mod

#### Identification

Project No.: 601905-18 Jurisdiction: 1st District

Project Title: 1st District Clean-Up and Graffiti Deterrent Projects

Operating Agency: Los Angeles Conservation Corps, Inc.

Subrecipient Type: CBO

**Eligibility** 

Activity Code: 05 Public Services (General)

**Eligibility Citation:** 570.201(e)

National Objective: LMA Low/Mod Area

**Natl. Obj. Citation** 570.208(a)(1)

Performance Measurements

Objective: Suitable Living Environment

Outcome: Sustainability

Goals and Measurements

Priority Need: CD - Public Services

Proposed Accomplishments (Quantity): 122,849

Performance Indicator: People (General)

**Funding** 

HUD Formula Grant Funding Source: CDBG Amount: \$300,000

**Project Summary** 

This new project provides for a short-term clean-up campaign in community commercial areas of the Unincorporated 1st District implemented by the Los Angeles Conversation Corps.

Service Area

RegionTypePopulationLow/Mod PopUnincorporated - East Los AngelesCity/Community122,84992,949

Grand Total: 122,849 92,949 75.66 % Low/Mod

### Identification

Project No.: 601906-18 Jurisdiction: 1st District

Project Title: Handyworker Program

Operating Agency: WINTER Subrecipient Type: CBO

**Eligibility** 

Activity Code: 14A Rehabilitation: Single-Unit Residential

Eligibility Citation: 570.202

National Objective: LMH Low/Mod Housing

**Natl. Obj. Citation** 570.208(a)(3)

Performance Measurements

Objective:Decent HousingOutcome:Affordability

Goals and Measurements

Priority Need: Housing

Proposed Accomplishments (Quantity): 12 Performance Indicator: Housing Units

**Funding** 

HUD Formula Grant Funding Source: CDBG Amount: \$100,000

### **Project Summary**

This new program provides grants within targeted neighborhoods for minor home repairs to eligible low- and moderate income households.

#### Service Area

Region Unincorporated - Avocado Heights/Bassett	<u>Type</u> City/Community	Population 168	Low/Mod Pop 111	
Unincorporated - Avocado Heights/Bassett/North Whittier	City/Community	8,613	3,906	
Unincorporated - East Los Angeles	City/Community	122,849	92,949	
Unincorporated - East Valinda (San Jose Hills)	City/Community	20,360	14,421	
Unincorporated - Valinda	City/Community	16,749	9,643	
Unincorporated - Walnut Park	City/Community	16,685	12,710	
Unincorporated - West Valinda	City/Community	12,939	7,421	
Grand Total:		198,363	141,161	71.16 % Low/Mod

#### Identification

Project No.: 601913-18 Jurisdiction: 1st District

Project Title: Business Outreach & Assistance

Operating Agency: San Gabriel Valley Economic Partnership

Subrecipient Type: CBO

Eligibility

Activity Code: 18B ED Direct: Technical Assistance

Eligibility Citation: 570.203(b)

National Objective: LMA Low/Mod Area

Natl. Obj. Citation 570.208(a)(1) (i)

Performance Measurements

**Objective:** Creating Economic Opportunity

Outcome: Sustainability

Goals and Measurements

Priority Need: CD - Economic

Development

Proposed Accomplishments (Quantity): 200

Performance Indicator: Businesses

**Funding** 

HUD Formula Grant Funding Source: CDBG Amount: \$23,851

#### **Project Summary**

This new project will provide businesses access to support services through outreach and service delivery. Surveys and face-to-face meetings with businesses will be conducted at no cost to identify problems and offer referrals and resources for technical guidance. Public and private partner information will be provided to assist businesses on best business practices, incentive programs, tax credits, marketing, and business plan development.

#### Service Area

RegionTypePopulationLow/Mod PopDistrict 1 - UnincorporatedUnincorporated District259,039173,249

Grand Total: 259,039 173,249 66.88 % Low/Mod

#### Identification

Project No.: 601931-18 Jurisdiction: 1st District

Project Title: East County Public Housing Scattered Sites Kitchens and Bathroom Rehabilitation

Operating Agency: Housing Authority of the County of Los Angeles - HMD

Subrecipient Type: Division of CDC

**Eligibility** 

Activity Code: 14C Public Housing Modernization

Eligibility Citation: 570.202

National Objective: LMH Low/Mod Housing

**Natl. Obj. Citation** 570.208(a)(3)

Performance Measurements

Objective: Decent Housing
Outcome: Affordability

**Goals and Measurements** 

Priority Need: Housing

Proposed Accomplishments (Quantity): 18
Performance Indicator: Housing Units

**Funding** 

**HUD Formula Grant Funding Source**: CDBG **Amount**: \$265,924

### **Project Summary**

This new project remodels kitchens and bathrooms in eighteen (18) housing units at five (5) East County Public Housing Sites (Triggs, Williamson, Simmons, McBride, and Mednik).

### Service Area

Region	<u>Type</u>	<u>Population</u>	Low/Mod Pop	
5313.02 BG 3 Unincorporated - East Los Angeles	Block Groups	2,185	1,615	
5315.02 BG 1 Unincorporated - East Los Angeles	Block Groups	905	820	
5316.03 BG 1 Unincorporated - East Los Angeles	Block Groups	1,285	1,165	
5317.01 BG 2 Unincorporated - East Los Angeles	Block Groups	2,335	1,920	
5319.01 BG 1 Unincorporated - East Los Angeles	Block Groups	1,890	1,520	
Grand Total:		8,600	7,040	81.86 % Low/Mod

#### Identification

Project No.: 601940-18 Jurisdiction: 1st District

Project Title: Nueva Maravilla Plumbing System Improvement

Operating Agency: Housing Authority of the County of Los Angeles - HMD

Subrecipient Type: Division of CDC

Eligibility

Activity Code: 14C Public Housing Modernization

Eligibility Citation: 570.202

National Objective: LMH Low/Mod Housing

**Natl. Obj. Citation** 570.208(a)(3)

Performance Measurements

Objective: Decent Housing
Outcome: Affordability

Goals and Measurements

Priority Need: Housing

Proposed Accomplishments (Quantity): 504
Performance Indicator: Housing Units

**Funding** 

HUD Formula Grant Funding Source: CDBG Amount: \$1,000,000

**Project Summary** 

This new project provides for plumbing system improvement for all five hundred four (504) units at the Nueva Maravilla Housing Development.

Location

Name: Nueva Maravilla Housing Development

Address: 4919 Cesar E. Chavez Ave

City: Los Angeles ZIP: 90022

Service Area

RegionTypePopulationLow/Mod Pop5304.00 BG 1 Unincorporated - East Los AngelesBlock Groups1,520

Grand Total: 1,520 1,520 100.0 % Low/Mod

#### Identification

Project No.: 601942-18 Jurisdiction: 1st District

Project Title: East County Senior Sites Power Generators

Operating Agency: Housing Authority of the County of Los Angeles - HMD

Subrecipient Type: Division of CDC

**Eligibility** 

Activity Code: 14C Public Housing Modernization

**Eligibility Citation:** 570.202

National Objective: LMH Low/Mod Housing

**Natl. Obj. Citation** 570.208(a)(3)

Performance Measurements

Objective: Decent Housing
Outcome: Affordability

**Goals and Measurements** 

Priority Need: Housing

Proposed Accomplishments (Quantity): 285
Performance Indicator: Housing Units

**Funding** 

**HUD Formula Grant Funding Source:** CDBG **Amount:** \$300,000

### **Project Summary**

This new project provides the installation of power generators for three (3) senior housing developments: Nueva Maravilla (Rosas), Francisquito Villa, and Herbert Apartments.

### Service Area

Region	<u>Type</u> Po	<u>opulation</u>	Low/Mod Pop	
4069.02 BG 1 Unincorporated - West Valinda	Block Groups	1,130	525	
5304.00 BG 1 Unincorporated - East Los Angeles	Block Groups	1,520	1,520	
5311.02 BG 1 Unincorporated - East Los Angeles	Block Groups	2,270	1,700	
Grand Total:		4,920	3,745	76.12 % Low/Mod

#### Identification

Project No.: 601956-18 Jurisdiction: 1st District

Project Title: Code Enforcement - First District

Operating Agency: Department of Regional Planning

Subrecipient Type: L.A. County Dept.

**Eligibility** 

Activity Code: 15 Code Enforcement

Eligibility Citation: 570.202(c)

National Objective: LMA Low/Mod Area

Natl. Obj. Citation 570.208(a)(1) (i)

Performance Measurements

Objective: Suitable Living Environment

Outcome: Sustainability

**Goals and Measurements** 

Priority Need: Housing

Proposed Accomplishments (Quantity): 209,980

Performance Indicator: People (General)

**Funding** 

**HUD Formula Grant Funding Source**: CDBG **Amount**: \$188,250

### **Project Summary**

This continuing code enforcement program aids in arresting the decline of primarily residential, low-moderate income census tracts/block groups in the unincorporated areas of the First District, which have been deemed to be deteriorating or deteriorated.

### Service Area

Region	<u>Type</u>	<u>Population</u>	Low/Mod Pop
4081.41 Unincorporated - East Valinda (San Jose Hills)	Census Tract	3,047	2,025
4082.02 Unincorporated - Avocado Heights/Bassett/North Whittier	Census Tract	703	456
4083.01 Unincorporated - Avocado Heights/Bassett/North Whittier	Census Tract	2,700	1,488
4340.03 Unincorporated - South El Monte	Census Tract	1,389	883
4825.21 BG 2 Unincorporated - South San Gabriel	Block Groups	610	362
5004.03 Unincorporated - Whittier/Sunrise	Census Tract	848	448
5302.02 Unincorporated - East Los Angeles	Census Tract	1,280	948
5303.01 BG 1 Unincorporated - East Los Angeles	Block Groups	490	350
5303.02 Unincorporated - East Los Angeles	Census Tract	6,555	4,960
5304.00 Unincorporated - East Los Angeles	Census Tract	2,535	1,988
5305.00 Unincorporated - East Los Angeles	Census Tract	4,640	3,115
5306.01 Unincorporated - East Los Angeles	Census Tract	3,480	2,415
5306.02 Unincorporated - East Los Angeles	Census Tract	1,100	840
5307.00 Unincorporated - East Los Angeles	Census Tract	2,065	1,405

	•	•	
5308.01 Unincorporated - East Los Angeles	Census Tract	6,185	5,135
5308.02 Unincorporated - East Los Angeles	Census Tract	3,380	2,130
5309.01 Unincorporated - East Los Angeles	Census Tract	3,860	2,880
5309.02 Unincorporated - East Los Angeles	Census Tract	3,940	3,265
5310.00 Unincorporated - East Los Angeles	Census Tract	5,225	3,615
5311.01 Unincorporated - East Los Angeles	Census Tract	5,080	4,040
5311.02 Unincorporated - East Los Angeles	Census Tract	2,905	2,025
5312.01 Unincorporated - East Los Angeles	Census Tract	5,390	4,345
5312.02 Unincorporated - East Los Angeles	Census Tract	4,165	3,440
5313.01 Unincorporated - East Los Angeles	Census Tract	5,420	3,925
5313.02 Unincorporated - East Los Angeles	Census Tract	6,355	5,460
5315.02 Unincorporated - East Los Angeles	Census Tract	3,230	2,410
5315.03 Unincorporated - East Los Angeles	Census Tract	3,180	2,580
5315.04 Unincorporated - East Los Angeles	Census Tract	4,325	3,340
5316.02 Unincorporated - East Los Angeles	Census Tract	4,555	3,725
5316.03 Unincorporated - East Los Angeles	Census Tract	3,595	2,910
5316.04 Unincorporated - East Los Angeles	Census Tract	3,655	3,030
5317.01 Unincorporated - East Los Angeles	Census Tract	5,910	4,335
5317.02 Unincorporated - East Los Angeles	Census Tract	4,315	3,545
5318.00 Unincorporated - East Los Angeles	Census Tract	4,267	3,150
5319.01 Unincorporated - East Los Angeles	Census Tract	6,010	4,345
5319.02 Unincorporated - East Los Angeles	Census Tract	3,972	2,568
5347.00 Unincorporated - Walnut Park	Census Tract	4,135	2,685
5348.02 Unincorporated - Walnut Park	Census Tract	3,180	1,695
5348.03 Unincorporated - Walnut Park	Census Tract	5,340	4,620
5348.04 Unincorporated - Walnut Park	Census Tract	4,030	3,710
4041.00 Unincorporated - Azusa	Census Tract	3,287	1,973
4042.02 Unincorporated - Azusa	Census Tract	1,607	1,088
4045.01 Unincorporated - Azusa	Census Tract	1,318	778
4045.03 Unincorporated - Azusa	Census Tract	1,662	1,090
4045.04 Unincorporated - Azusa	Census Tract	2,477	1,923

	<b>P</b> • • • • • • • • • • • • • • • • • • •	,		
4053.01 Unincorporated - Covina	Census Tract	792	558	
4054.00 BG 2 Unincorporated - Covina	Block Groups	832	512	
4054.00 BG 3 Unincorporated - Covina	Block Groups	978	608	
4055.00 BG 4 Unincorporated - Covina	Block Groups	755	390	
4069.01 Unincorporated - West Valinda	Census Tract	2,307	1,590	
4069.02 BG 2 Unincorporated - West Valinda	Block Groups	322	180	
4070.01 Unincorporated - West Valinda	Census Tract	3,877	2,501	
4070.02 Unincorporated - West Valinda/West Puente Valley	Census Tract	1,199	664	
4073.01 Unincorporated - West Valinda	Census Tract	3,422	1,748	
4073.02 Unincorporated - West Valinda/West Puente Valley	Census Tract	3,425	2,155	
4075.01 Unincorporated - Valinda	Census Tract	2,562	1,415	
4075.02 Unincorporated - Valinda	Census Tract	3,830	2,710	
4078.01 Unincorporated - Valinda	Census Tract	4,875	2,715	
4078.02 Unincorporated - Valinda	Census Tract	2,515	1,375	
4079.00 BG 1 Unincorporated - Valinda	Block Groups	1,707	923	
4080.03 Unincorporated - Covina	Census Tract	3,857	2,335	
4081.37 Unincorporated - East Valinda (San Jose Hills)	Census Tract	2,213	1,274	
4081.38 Unincorporated - East Valinda (San Jose Hills)	Census Tract	6,270	4,880	
4081.39 Unincorporated - East Valinda (San Jose Hills)	Census Tract	4,360	3,085	
4081.40 Unincorporated - East Valinda (San Jose Hills)	Census Tract	2,485	1,810	
Grand Total:		209,980	150,871	71.85 % Low/Mod

### Identification

Project No.: 602006-18 Jurisdiction: 1st District

Project Title: East Los Angeles Farmer's Market

Operating Agency: CDD Division
Subrecipient Type: Division of CDC

**Eligibility** 

Activity Code: 17D Other Commercial/Industrial Improvements

**Eligibility Citation:** 570.204

National Objective: LMA Low/Mod Area

**Natl. Obj. Citation** 570.208(a)(1)

Performance Measurements

**Objective:** Creating Economic Opportunity

Outcome: Sustainability

Goals and Measurements

Priority Need: CD - Economic

Development

Proposed Accomplishments (Quantity): 28

Performance Indicator: Businesses

**Funding** 

**HUD Formula Grant Funding Source:** CDBG **Amount:** \$183,000

### **Project Summary**

This project has a goal of increasing economic opportunity and stimulating businesses within the unincorporated area of the East Los Angeles, a predominately low- and moderate-income area.

### Identification

Project No.: 602007-18 Jurisdiction: 1st District

Project Title: Saybrook Park Recreation Program

Operating Agency: Department of Parks and Recreation

Subrecipient Type: L.A. County Dept.

**Eligibility** 

Activity Code: 01 Acquisition

**Eligibility Citation:** 570.201(a)

National Objective: LMA Low/Mod Area

**Natl. Obj. Citation** 570.208(a)(1)

Performance Measurements

**Objective:** Creating Economic Opportunity

Outcome: Sustainability

**Goals and Measurements** 

Priority Need: CD - Economic Development

Proposed Accomplishments (Quantity): 150
Performance Indicator: People (General)

**Funding** 

HUD Formula Grant Funding Source: CDBG Amount: \$45,000

### **Project Summary**

This new program will foster healthy adolescents by developing leadership skills and civic engagement. Teens participate in activities such as field outings, team sports, and volunteer opportunities.

### Identification

Project No.: 602017-18 Jurisdiction: 1st District

Project Title: First District-Wide CBR

Operating Agency: Economic and Housing Development Division

Subrecipient Type: Division of CDC

**Eligibility** 

Activity Code: 14E Rehabilitation: Publicly or Privately-Owned Commercial/Industrial

Eligibility Citation: 570.202

National Objective: LMA Low/Mod Area

**Natl. Obj. Citation** 570.208(a)(1)

Performance Measurements

Objective: Creating Economic Opportunity

Outcome: Sustainability

Goals and Measurements

Priority Need: CD - Economic

Development

Proposed Accomplishments (Quantity): 4

Performance Indicator: Businesses

**Funding** 

HUD Formula Grant Funding Source: CDBG Amount: \$500,000

### **Project Summary**

This continuing Community Business Revitalization Program provides grants up to \$300,000 to yet to be identified property owners for design and construction of improvements to the exterior of commercial buildings. Exterior improvements may include painting, signage, windows, awnings, lighting, correction of code violations including ADA improvements and lead-based paint and/or asbestos abatement. This activity will also allow for interior work when necessary to correct violations of the County Building Code and other public health and safety issues. The program is offered to local businesses in the unincorporated areas of the First Supervisorial District. This year's program will target the unincorporated areas of East Los Angeles, Southeast Office, South El Monte Office, and Pomona.

#### Location

Name: Residence at 1011 De Garmo Dr

Address: 1011 De Garmo Dr

City: Los Angeles ZIP: 90063

### Service Area

Region	<u>Type</u>	<u>Population</u>	Low/Mod Pop
4047.03 Unincorporated - West Valinda	Census Tract	1,450	728
4069.01 Unincorporated - West Valinda	Census Tract	2,307	1,590
4069.02 Unincorporated - West Valinda	Census Tract	1,452	705
4070.01 Unincorporated - West Valinda	Census Tract	3,877	2,501
4070.02 Unincorporated - West Valinda	Census Tract	431	149
4070.02 Unincorporated - West Valinda/West Puente Valley	Census Tract	1,199	664
4073.01 Unincorporated - West Valinda	Census Tract	3,422	1,748
4073.02 Unincorporated - West Valinda/West Puente Valley	Census Tract	3,425	2,155
4075.01 Unincorporated - Valinda	Census Tract	2,562	1,415

4075.02 Unincorporated - Valinda	Census Tract	3,830	2,710
4078.01 Unincorporated - Valinda	Census Tract	4,875	2,715
4078.02 Unincorporated - Valinda	Census Tract	2,515	1,375
4079.00 Unincorporated - Valinda	Census Tract	2,967	1,428
4082.02 Unincorporated - Avocado Heights/Bassett	Census Tract	168	111
4082.02 Unincorporated - Avocado Heights/Bassett/North Whittier	Census Tract	703	456
4083.01 Unincorporated - Avocado Heights/Bassett/North Whittier	Census Tract	2,700	1,488
4083.02 Unincorporated - Avocado Heights/Bassett/North Whittier	Census Tract	1,015	352
4083.02 Unincorporated - Pellissier	Census Tract	1,015	352
4083.03 Unincorporated - Avocado Heights/Bassett/North Whittier	Census Tract	4,195	1,610
5302.02 Unincorporated - East Los Angeles	Census Tract	1,280	948
5303.01 Unincorporated - East Los Angeles	Census Tract	2,275	1,080
5303.02 Unincorporated - East Los Angeles	Census Tract	6,555	4,960
5304.00 Unincorporated - East Los Angeles	Census Tract	2,535	1,988
5305.00 Unincorporated - East Los Angeles	Census Tract	4,640	3,115
5306.01 Unincorporated - East Los Angeles	Census Tract	3,480	2,415
5306.02 Unincorporated - East Los Angeles	Census Tract	1,100	840
5307.00 Unincorporated - East Los Angeles	Census Tract	2,065	1,405
5308.01 Unincorporated - East Los Angeles	Census Tract	6,185	5,135
5308.02 Unincorporated - East Los Angeles	Census Tract	3,380	2,130
5309.01 Unincorporated - East Los Angeles	Census Tract	3,860	2,880
5309.02 Unincorporated - East Los Angeles	Census Tract	3,940	3,265
5310.00 Unincorporated - East Los Angeles	Census Tract	5,225	3,615
5311.01 Unincorporated - East Los Angeles	Census Tract	5,080	4,040
5311.02 Unincorporated - East Los Angeles	Census Tract	2,905	2,025
5312.01 Unincorporated - East Los Angeles	Census Tract	5,390	4,345
5312.02 Unincorporated - East Los Angeles	Census Tract	4,165	3,440
5313.01 Unincorporated - East Los Angeles	Census Tract	5,420	3,925
5313.02 Unincorporated - East Los Angeles	Census Tract	6,355	5,460
5315.02 Unincorporated - East Los Angeles	Census Tract	3,230	2,410
5315.03 Unincorporated - East Los Angeles	Census Tract	3,180	2,580

5315.04 Unincorporated - East Los Angeles       Census Tract       4,325       3,340         5316.02 Unincorporated - East Los Angeles       Census Tract       4,555       3,725         5316.03 Unincorporated - East Los Angeles       Census Tract       3,695       2,910         5316.04 Unincorporated - East Los Angeles       Census Tract       3,655       3,030         5317.01 Unincorporated - East Los Angeles       Census Tract       5,910       4,335         5318.00 Unincorporated - East Los Angeles       Census Tract       4,267       3,150         5319.01 Unincorporated - East Los Angeles       Census Tract       6,010       4,345         5319.02 Unincorporated - East Los Angeles       Census Tract       3,972       2,568         5347.00 Unincorporated - Walnut Park       Census Tract       4,135       2,685         5348.02 Unincorporated - Walnut Park       Census Tract       3,180       1,695         5348.03 Unincorporated - Walnut Park       Census Tract       5,340       4,620         5348.04 Unincorporated - Walnut Park       Census Tract       4,030       3,710         5348.04 Unincorporated - Walnut Park       Census Tract       4,030       3,710         Census Tract       4,030       3,710       4,000       3,710         Census Trac		- I			
5316.03 Unincorporated - East Los Angeles       Census Tract       3,595       2,910         5316.04 Unincorporated - East Los Angeles       Census Tract       3,655       3,030         5317.01 Unincorporated - East Los Angeles       Census Tract       5,910       4,335         5317.02 Unincorporated - East Los Angeles       Census Tract       4,315       3,545         5318.00 Unincorporated - East Los Angeles       Census Tract       4,267       3,150         5319.01 Unincorporated - East Los Angeles       Census Tract       6,010       4,345         5319.02 Unincorporated - East Los Angeles       Census Tract       3,972       2,568         5347.00 Unincorporated - Walnut Park       Census Tract       4,135       2,685         5348.02 Unincorporated - Walnut Park       Census Tract       5,340       4,620         5348.03 Unincorporated - Walnut Park       Census Tract       4,030       3,710         District 1 - Unincorporated       Unincorporated District       259,039       173,249	5315.04 Unincorporated - East Los Angeles	Census Tract	4,325	3,340	
5316.04 Unincorporated - East Los Angeles         Census Tract         3,655         3,030           5317.01 Unincorporated - East Los Angeles         Census Tract         5,910         4,335           5317.02 Unincorporated - East Los Angeles         Census Tract         4,315         3,545           5318.00 Unincorporated - East Los Angeles         Census Tract         4,267         3,150           5319.01 Unincorporated - East Los Angeles         Census Tract         6,010         4,345           5319.02 Unincorporated - East Los Angeles         Census Tract         3,972         2,568           5347.00 Unincorporated - Walnut Park         Census Tract         4,135         2,685           5348.02 Unincorporated - Walnut Park         Census Tract         3,180         1,695           5348.03 Unincorporated - Walnut Park         Census Tract         5,340         4,620           5348.04 Unincorporated - Walnut Park         Census Tract         4,030         3,710           District 1 - Unincorporated         Unincorporated District         259,039         173,249	5316.02 Unincorporated - East Los Angeles	Census Tract	4,555	3,725	
5317.01 Unincorporated - East Los Angeles       Census Tract       5,910       4,335         5317.02 Unincorporated - East Los Angeles       Census Tract       4,315       3,545         5318.00 Unincorporated - East Los Angeles       Census Tract       4,267       3,150         5319.01 Unincorporated - East Los Angeles       Census Tract       6,010       4,345         5319.02 Unincorporated - East Los Angeles       Census Tract       3,972       2,568         5347.00 Unincorporated - Walnut Park       Census Tract       4,135       2,685         5348.02 Unincorporated - Walnut Park       Census Tract       3,180       1,695         5348.03 Unincorporated - Walnut Park       Census Tract       5,340       4,620         5348.04 Unincorporated - Walnut Park       Census Tract       4,030       3,710         District 1 - Unincorporated       Unincorporated District       259,039       173,249	5316.03 Unincorporated - East Los Angeles	Census Tract	3,595	2,910	
5317.02 Unincorporated - East Los Angeles       Census Tract       4,315       3,545         5318.00 Unincorporated - East Los Angeles       Census Tract       4,267       3,150         5319.01 Unincorporated - East Los Angeles       Census Tract       6,010       4,345         5319.02 Unincorporated - East Los Angeles       Census Tract       3,972       2,568         5347.00 Unincorporated - Walnut Park       Census Tract       4,135       2,685         5348.02 Unincorporated - Walnut Park       Census Tract       3,180       1,695         5348.03 Unincorporated - Walnut Park       Census Tract       5,340       4,620         5348.04 Unincorporated - Walnut Park       Census Tract       4,030       3,710         District 1 - Unincorporated       Unincorporated District       259,039       173,249	5316.04 Unincorporated - East Los Angeles	Census Tract	3,655	3,030	
5318.00 Unincorporated - East Los Angeles       Census Tract       4,267       3,150         5319.01 Unincorporated - East Los Angeles       Census Tract       6,010       4,345         5319.02 Unincorporated - East Los Angeles       Census Tract       3,972       2,568         5347.00 Unincorporated - Walnut Park       Census Tract       4,135       2,685         5348.02 Unincorporated - Walnut Park       Census Tract       3,180       1,695         5348.03 Unincorporated - Walnut Park       Census Tract       5,340       4,620         5348.04 Unincorporated - Walnut Park       Census Tract       4,030       3,710         District 1 - Unincorporated       Unincorporated District       259,039       173,249	5317.01 Unincorporated - East Los Angeles	Census Tract	5,910	4,335	
5319.01 Unincorporated - East Los Angeles       Census Tract       6,010       4,345         5319.02 Unincorporated - East Los Angeles       Census Tract       3,972       2,568         5347.00 Unincorporated - Walnut Park       Census Tract       4,135       2,685         5348.02 Unincorporated - Walnut Park       Census Tract       3,180       1,695         5348.03 Unincorporated - Walnut Park       Census Tract       5,340       4,620         5348.04 Unincorporated - Walnut Park       Census Tract       4,030       3,710         District 1 - Unincorporated       Unincorporated District       259,039       173,249	5317.02 Unincorporated - East Los Angeles	Census Tract	4,315	3,545	
5319.02 Unincorporated - East Los Angeles  Census Tract 3,972 2,568  5347.00 Unincorporated - Walnut Park Census Tract 4,135 2,685  5348.02 Unincorporated - Walnut Park Census Tract 5,340 4,620  5348.04 Unincorporated - Walnut Park Census Tract 5,340 4,620  District 1 - Unincorporated Unincorporated District 259,039 173,249	5318.00 Unincorporated - East Los Angeles	Census Tract	4,267	3,150	
5347.00 Unincorporated - Walnut Park  Census Tract  4,135  2,685  5348.02 Unincorporated - Walnut Park  Census Tract  3,180  1,695  5348.03 Unincorporated - Walnut Park  Census Tract  5,340  4,620  5348.04 Unincorporated - Walnut Park  Census Tract  4,030  3,710  District 1 - Unincorporated  Unincorporated District  259,039  173,249	5319.01 Unincorporated - East Los Angeles	Census Tract	6,010	4,345	
5348.02 Unincorporated - Walnut Park  Census Tract  5,340  4,620  5348.04 Unincorporated - Walnut Park  Census Tract  Census Tract  4,030  3,710  District 1 - Unincorporated  Unincorporated District  259,039  173,249	5319.02 Unincorporated - East Los Angeles	Census Tract	3,972	2,568	
5348.03 Unincorporated - Walnut Park  Census Tract  5,340  4,620  5348.04 Unincorporated - Walnut Park  Census Tract  4,030  3,710  District 1 - Unincorporated  Unincorporated District  259,039  173,249	5347.00 Unincorporated - Walnut Park	Census Tract	4,135	2,685	
5348.04 Unincorporated - Walnut Park  Census Tract 4,030 3,710  District 1 - Unincorporated District 259,039 173,249	5348.02 Unincorporated - Walnut Park	Census Tract	3,180	1,695	
District 1 - Unincorporated Unincorporated District 259,039 173,249	5348.03 Unincorporated - Walnut Park	Census Tract	5,340	4,620	
Creed Table	5348.04 Unincorporated - Walnut Park	Census Tract	4,030	3,710	
Grand Total: 442,681 303,160 68.48 % Low/Mod	District 1 - Unincorporated	Unincorporated District	259,039	173,249	
	Grand Total:		442,681	303,160	68.48 % Low/Mod

### Identification

Project No.: F96125-18 Jurisdiction: 1st District

**Project Title:** Project S.T.A.R. (Studying, Tutoring, and Reading)

Operating Agency: County of L.A. Public Library

Subrecipient Type: L.A. County Dept.

**Eligibility** 

Activity Code: 05L Child Care Services

Eligibility Citation: 570.201(e)

National Objective: LMC Low/Mod Limited Clientele

**Natl. Obj. Citation** 570.208(a)(2) (i)(B)

Performance Measurements

Objective: Suitable Living Environment
Outcome: Availability/Accessibility

**Goals and Measurements** 

Priority Need: CD - Youth Programs
Proposed Accomplishments (Quantity): 150
Performance Indicator: People (General)

**Funding** 

**HUD Formula Grant Funding Source:** CDBG **Amount:** \$90,000

### **Project Summary**

This continuing project provides assistance to predominately low and moderate-income "at risk" children to meet their homework and tutorial needs in order to be successful in school.

# 2nd District

### Identification

Project No.: 2BF02X-18 Jurisdiction: 2nd District

Project Title: Willowbrook Community Project Area /Disposition

Operating Agency: Economic and Housing Development Division

Subrecipient Type: Division of CDC

**Eligibility** 

Activity Code: 02 Disposition

Eligibility Citation: 570.201(b)

National Objective: LMA Low/Mod Area

Natl. Obj. Citation 570.208(a)(1) (i)

Performance Measurements

**Objective:** Creating Economic Opportunity

Outcome: Sustainability

Goals and Measurements

Priority Need: CD - Economic Development

Proposed Accomplishments (Quantity): 5,630
Performance Indicator: People (General)

**Funding** 

HUD Formula Grant Funding Source: CDBG Amount: \$90,000

### **Project Summary**

This continuing activity provides funding for the cost of disposing CDC-owned properties in the Second Supervisorial District as well as the temporary property management of Community Development Commission-owned properties being held for the purposes of developing low- and moderate-income housing. Specific property management tasks include weed abatement, graffiti removal, "board-ups" to prevent vandalism, bulk-item removal, and fence rentals on an as-needed basis.

### Identification

Project No.: 2JP02X-18 Jurisdiction: 2nd District

Project Title: Affordable Housing/Disposition - District 2

Operating Agency: Economic and Housing Development Division

Subrecipient Type: Division of CDC

**Eligibility** 

Activity Code: 02 Disposition

**Eligibility Citation:** 570.201(b)

National Objective: LMH Low/Mod Housing

**Natl. Obj. Citation** 570.208(a)(3)

Performance Measurements

Objective: Decent Housing
Outcome: Affordability

Goals and Measurements

Priority Need: Housing

Proposed Accomplishments (Quantity): 1
Performance Indicator: Housing Units

**Funding** 

HUD Formula Grant Funding Source: CDBG Amount: \$90,000

### **Project Summary**

This continuing activity provides funding for the cost of disposing CDC-owned properties in the 2nd Supervisorial District as well as the temporary property management of Community Development Commission-owned properties being held for the purposes of developing low- and moderate-income housing. Specific property management tasks include weed abatement, graffiti removal, "board-ups" to prevent vandalism, bulk-item removal, and fence rentals on an as-needed basis.

### Identification

Project No.:2KC14A-18Jurisdiction:2nd DistrictProject Title:Single Family Rehabilitation Loan Program (District 2)

Operating Agency: Economic and Housing Development Division

Subrecipient Type: Division of CDC

**Eligibility** 

Activity Code: 14A Rehabilitation: Single-Unit Residential

Eligibility Citation: 570.202

National Objective: LMH Low/Mod Housing

**Natl. Obj. Citation** 570.208(a)(3)

Performance Measurements

Objective: Decent Housing
Outcome: Affordability

Goals and Measurements

Priority Need: Housing

Proposed Accomplishments (Quantity): 14
Performance Indicator: Housing Units

**Funding** 

HUD Formula Grant Funding Source: CDBG Amount: \$584,951

### **Project Summary**

This continuing activity provides loans to income-eligible homeowners of owner occupied single-family residential units located within the unincorporated areas of the Second Supervisorial District for small scale safety related repairs including, but not limited to, roofing, electrical, plumbing, and lead-based paint hazard measures.

### Identification

Project No.:2KR14A-18Jurisdiction:2nd DistrictProject Title:Lennox Health & Safety Correction/Single-Unit/District 2

Operating Agency: Economic and Housing Development Division

Subrecipient Type: Division of CDC

Eligibility

Activity Code: 14A Rehabilitation: Single-Unit Residential

Eligibility Citation: 570.202

National Objective: SBS Slum/Blight Spot

**Natl. Obj. Citation** 570.208(b)(2)

Performance Measurements

Objective: Decent Housing
Outcome: Sustainability

**Goals and Measurements** 

Priority Need: Housing

Proposed Accomplishments (Quantity): 82
Performance Indicator: Housing Units

**Funding** 

**HUD Formula Grant Funding Source**: CDBG **Amount**: \$252,000

### **Project Summary**

This continuing activity facilitates the preservation of single-family housing within the Lennox Area Airport Noise Compatibility Program boundaries (within 65 CNEL contour) by providing grants to families for corrections to health and safety code violations.

### Identification

Project No.:2KR14B-18Jurisdiction:2nd DistrictProject Title:Lennox Health & Safety Correction/Multi-Unit/District 2

Operating Agency: Economic and Housing Development Division

Subrecipient Type: Division of CDC

Eligibility

Activity Code: 14B Rehabilitation: Multi-Unit Residential

**Eligibility Citation:** 570.202

National Objective: SBS Slum/Blight Spot

**Natl. Obj. Citation** 570.208(b)(2)

Performance Measurements

Objective: Decent Housing
Outcome: Sustainability

**Goals and Measurements** 

Priority Need: Housing

Proposed Accomplishments (Quantity): 165
Performance Indicator: Housing Units

**Funding** 

HUD Formula Grant Funding Source: CDBG Amount: \$415,000

### **Project Summary**

This continuing activity facilitates the preservation of multi-family housing within the Lennox Area Airport Noise Compatibility Program boundaries (within 65 CNEL contour) by providing grants to families for corrections to health and safety code violations.

### Identification

Project No.:600909-18Jurisdiction:2nd DistrictProject Title:La Alameda Shopping Center- Section 108 Loan Repayment

Operating Agency: Economic and Housing Development Division

Subrecipient Type: Division of CDC

**Eligibility** 

Activity Code: 19F Repayments of Section 108 Loan Principal

**Eligibility Citation:** 570.705(c)

National Objective: EXE Exempt

Natl. Obj. Citation N/A

Performance Measurements

Objective: N/A
Outcome: N/A

Goals and Measurements

Priority Need: CD - Other

Proposed Accomplishments (Quantity): 0

Performance Indicator: Other

**Funding** 

HUD Formula Grant Funding Source: CDBG Amount: \$374,000

### **Project Summary**

This project funds the repayment of a Section 108 Loan for the La Alameda Shopping Center. The loan was issued to fund the commercial shopping center project located in the unincorporated Florence Firestone area.

### Identification

Project No.: 600919-18 Jurisdiction: 2nd District

Project Title: Capacity Building - 2nd District

Operating Agency: Florence/Firestone Chamber of Commerce

Subrecipient Type: CBO

**Eligibility** 

Activity Code: 19C CDBG Non-Profit Organization Capacity Building

**Eligibility Citation:** 570.201(p)

National Objective: LMA Low/Mod Area

Natl. Obj. Citation 570.208(a)(1) (i)

Performance Measurements

**Objective:** Creating Economic Opportunity

Outcome: Sustainability

Goals and Measurements

Priority Need: CD - Economic

Development

Proposed Accomplishments (Quantity): 1
Performance Indicator: Organizations

**Funding** 

HUD Formula Grant Funding Source: CDBG Amount: \$25,000

### **Project Summary**

This project provides training to the Florence-Firestone/Walnut Park Chamber of Commerce (FFCC) board members and staff with the skills needed to manage projects effectively, develop new economic development programs to revitalize the Florence-Firestone commercial corridor and to run an effective board and organization. The Florence-Firestone commercial corridor provides goods and services to the predominantly low- and moderate-income residents in the surrounding area.

### Service Area

Region 5327.00 Unincorporated - Florence-Firestone	<u>Type</u> Census Tract	Population 1,780	Low/Mod Pop 1,245
5328.00 Unincorporated - Florence-Firestone	Census Tract	3,990	3,040
5329.00 Unincorporated - Florence-Firestone	Census Tract	6,315	5,505
5330.01 Unincorporated - Florence-Firestone	Census Tract	3,935	2,815
5330.02 Unincorporated - Florence-Firestone	Census Tract	1,797	1,297
5349.00 Unincorporated - Florence-Firestone	Census Tract	6,875	5,135
5350.01 Unincorporated - Florence-Firestone	Census Tract	4,760	3,405
5350.02 Unincorporated - Florence-Firestone	Census Tract	3,165	2,705
5351.01 Unincorporated - Florence-Firestone	Census Tract	7,185	5,685
5351.02 Unincorporated - Florence-Firestone	Census Tract	4,010	2,805
5352.00 Unincorporated - Florence-Firestone	Census Tract	5,995	4,175
5353.00 Unincorporated - Florence-Firestone	Census Tract	5,870	5,000
5354.00 Unincorporated - Florence-Firestone	Census Tract	3,600	2,950

Grand Total: 59,277 45,762 77.20 % Low/Mod

### Identification

Project No.: 600920-18 Jurisdiction: 2nd District

Project Title: Technical Assistance - 2nd District

Operating Agency: Florence/Firestone Chamber of Commerce

Subrecipient Type: CBO

Eligibility

Activity Code: 18B ED Direct: Technical Assistance

Eligibility Citation: 570.203(b)

National Objective: LMA Low/Mod Area

Natl. Obj. Citation 570.208(a)(1) (i)

Performance Measurements

**Objective:** Creating Economic Opportunity

Outcome: Sustainability

Goals and Measurements

Priority Need: CD - Economic

Development

Proposed Accomplishments (Quantity): 90

Performance Indicator: Businesses

**Funding** 

HUD Formula Grant Funding Source: CDBG Amount: \$50,000

### **Project Summary**

This project enables the Florence-Firestone/Walnut Park Chamber of Commerce to fund project coordinators and/or to fund consultants, and an Executive Director to provide technical assistance training to businesses.

### Service Area

**Grand Total:** 

Region	<u>Type</u>	<u>Population</u>	Low/Mod Pop
5327.00 Unincorporated - Florence-Firestone	Census Tract	1,780	1,245
5328.00 Unincorporated - Florence-Firestone	Census Tract	3,990	3,040
5329.00 Unincorporated - Florence-Firestone	Census Tract	6,315	5,505
5330.01 Unincorporated - Florence-Firestone	Census Tract	3,935	2,815
5330.02 Unincorporated - Florence-Firestone	Census Tract	1,797	1,297
5349.00 Unincorporated - Florence-Firestone	Census Tract	6,875	5,135
5350.01 Unincorporated - Florence-Firestone	Census Tract	4,760	3,405
5350.02 Unincorporated - Florence-Firestone	Census Tract	3,165	2,705
5351.01 Unincorporated - Florence-Firestone	Census Tract	7,185	5,685
5351.02 Unincorporated - Florence-Firestone	Census Tract	4,010	2,805
5352.00 Unincorporated - Florence-Firestone	Census Tract	5,995	4,175
5353.00 Unincorporated - Florence-Firestone	Census Tract	5,870	5,000
5354.00 Unincorporated - Florence-Firestone	Census Tract	3,600	2,950

Thursday, April 12, 2018 44

59,277

45,762 77.20 % Low/Mod

### Identification

Project No.: 600928-18 Jurisdiction: 2nd District

Project Title: Transition Youth Services

Operating Agency: Peace4Kids
Subrecipient Type: CBO

Eligibility

Activity Code: 05 Public Services (General)

**Eligibility Citation:** 570.201(e)

National Objective: LMC Low/Mod Limited Clientele

Natl. Obj. Citation 570.208(a)(2) (i)(A)

Performance Measurements

Objective: Suitable Living Environment
Outcome: Availability/Accessibility

Goals and Measurements

Priority Need: CD - Public Services
Proposed Accomplishments (Quantity): 18
Performance Indicator: People (General)

**Funding** 

HUD Formula Grant Funding Source: CDBG Amount: \$30,000

### **Project Summary**

This continuing project provides current and former foster-care youth (ages 13 to 21 years-old) with a support system and access to vital community services during the year prior-to and after their separation from the foster care system.

Service Area

RegionTypePopulationLow/Mod PopDistrict 2 - UnincorporatedUnincorporated District234,479154,899

Grand Total: 234,479 154,899 66.06 % Low/Mod

### Identification

Project No.: 601356-18 Jurisdiction: 2nd District

Project Title: Mary B. Henry Community Clinic
Operating Agency: Wilmington Community Clinic

Subrecipient Type: CBO

**Eligibility** 

Activity Code: 05M Health Services

Eligibility Citation: 570.201(e)

National Objective: LMC Low/Mod Limited Clientele

**Natl. Obj. Citation** 570.208(a)(2) (i)(B)

Performance Measurements

Objective: Suitable Living Environment
Outcome: Availability/Accessibility

Goals and Measurements

Priority Need: CD - Public Services
Proposed Accomplishments (Quantity): 60
Performance Indicator: People (General)

**Funding** 

HUD Formula Grant Funding Source: CDBG Amount: \$84,015

### **Project Summary**

This provides funding to support the operations of the Mary B. Henry Community Clinic, a satellite clinic of the Wilmington Community Clinic. The satellite clinic serves low and moderate-income persons residing in eligible areas of the unincorporated 2nd Supervisorial District.

### Service Area

Region	<u>Type</u>	<u>Population</u>	Low/Mod Pop
2920.00 Unincorporated - Harbor Gateway	Census Tract	715	495
5327.00 Unincorporated - Florence-Firestone	Census Tract	1,780	1,245
5328.00 Unincorporated - Florence-Firestone	Census Tract	3,990	3,040
5329.00 Unincorporated - Florence-Firestone	Census Tract	6,315	5,505
5330.01 Unincorporated - Florence-Firestone	Census Tract	3,935	2,815
5330.02 Unincorporated - Florence-Firestone	Census Tract	1,797	1,297
5349.00 Unincorporated - Florence-Firestone	Census Tract	6,875	5,135
5350.01 Unincorporated - Florence-Firestone	Census Tract	4,760	3,405
5350.02 Unincorporated - Florence-Firestone	Census Tract	3,165	2,705
5351.01 Unincorporated - Florence-Firestone	Census Tract	7,185	5,685
5351.02 Unincorporated - Florence-Firestone	Census Tract	4,010	2,805
5352.00 Unincorporated - Florence-Firestone	Census Tract	5,995	4,175
5353.00 Unincorporated - Florence-Firestone	Census Tract	5,870	5,000
5354.00 Unincorporated - Florence-Firestone	Census Tract	3,600	2,950

5404.00 Unincorporated - Willowbrook	Census Tract	2,265	2,035
5406.00 Unincorporated - Willowbrook	Census Tract	3,550	2,960
5407.00 Unincorporated - Willowbrook	Census Tract	2,890	1,935
5408.00 Unincorporated - Willowbrook	Census Tract	5,285	3,290
5409.01 Unincorporated - Athens Village	Census Tract	4,790	3,820
5409.02 Unincorporated - Willowbrook	Census Tract	4,770	3,065
5410.01 Unincorporated - Rosewood/East Gardena	Census Tract	1,085	645
5411.00 Unincorporated - Rosewood/West Rancho Dominguez	Census Tract	3,147	2,002
5412.00 Unincorporated - Rosewood	Census Tract	1,148	466
5412.00 Unincorporated - Willowbrook	Census Tract	195	130
5414.00 Unincorporated - Willowbrook	Census Tract	7,455	5,895
5415.00 Unincorporated - Willowbrook	Census Tract	5,645	4,865
5418.02 Unincorporated - East Rancho Dominguez	Census Tract	370	163
5420.00 Unincorporated - East Rancho Dominguez	Census Tract	1,440	1,113
5421.03 Unincorporated - East Rancho Dominguez	Census Tract	1,568	1,152
5421.04 Unincorporated - East Rancho Dominguez	Census Tract	1,556	990
5421.05 Unincorporated - East Rancho Dominguez	Census Tract	2,452	2,243
5421.06 Unincorporated - East Rancho Dominguez	Census Tract	1,701	1,375
5422.00 Unincorporated - East Rancho Dominguez	Census Tract	3,490	2,674
5430.00 Unincorporated - West Rancho Dominguez	Census Tract	1,760	1,170
5433.05 Unincorporated - Rancho Dominguez	Census Tract	1,368	585
5435.01 Unincorporated - West Carson	Census Tract	300	110
5435.02 Unincorporated - West Carson	Census Tract	4,635	2,310
5435.03 Unincorporated - West Carson	Census Tract	4,735	1,705
5436.02 Unincorporated - West Carson	Census Tract	7,040	3,000
5436.03 Unincorporated - West Carson	Census Tract	4,090	1,550
6001.00 Unincorporated - Athens-Westmont	Census Tract	6,230	4,600
6002.01 Unincorporated - Athens-Westmont	Census Tract	4,415	3,260
6002.02 Unincorporated - Athens-Westmont	Census Tract	6,310	5,235
6003.02 Unincorporated - Athens-Westmont	Census Tract	3,120	2,030
6003.03 Unincorporated - Athens-Westmont	Census Tract	3,820	3,390

6003.04 Unincorporated - Athens-Westmont	Census Tract	2,850	2,500	
6004.00 Unincorporated - Athens-Westmont	Census Tract	4,350	2,410	
6022.00 Unincorporated - Del Aire	Census Tract	2,960	1,172	
6023.01 Unincorporated - Wiseburn	Census Tract	3,772	1,320	
6025.09 Unincorporated - Hawthorne	Census Tract	978	666	
6027.00 Unincorporated - Athens-Westmont	Census Tract	592	128	
6028.01 Unincorporated - Athens-Westmont	Census Tract	3,415	2,615	
6028.02 Unincorporated - Athens-Westmont	Census Tract	4,235	2,485	
6037.02 Unincorporated - El Camino Village	Census Tract	4,145	1,475	
6037.04 Unincorporated - El Camino Village	Census Tract	4,607	3,777	
Grand Total:		194,521	134,568	69.18 % Low/Mod

### Identification

Project No.: 601374-18 Jurisdiction: 2nd District

Project Title: Florence Parking Lot - Section 108 Loan Repayment

Operating Agency: Economic and Housing Development Division

Subrecipient Type: Division of CDC

**Eligibility** 

Activity Code: 19F Repayments of Section 108 Loan Principal

Eligibility Citation: 570.705(c)

National Objective: EXE Exempt

Natl. Obj. Citation N/A

Performance Measurements

Objective: N/A
Outcome: N/A

**Goals and Measurements** 

Priority Need: CD - Other

Proposed Accomplishments (Quantity): 0

Performance Indicator: Other

**Funding** 

HUD Formula Grant Funding Source: CDBG Amount: \$90,000

### **Project Summary**

This project funds the repayment of a \$840,000 Section 108 Loan and fees associated with permanent funding for the Florence Parking Lot. The loan was issued to the Community Development Commission to fund the purchase and development of a public parking lot located at 1616 East Florence Avenue in the Florence Firestone Revitalization Target Area.

### Identification

Project No.: 601526-18 Jurisdiction: 2nd District

Project Title: Rehabilitation Program (CCEO Youthbuild)

Operating Agency: Century Center for Economic Opportunity

Subrecipient Type: CBO

**Eligibility** 

Activity Code: 14A Rehabilitation: Single-Unit Residential

**Eligibility Citation:** 570.202

National Objective: LMH Low/Mod Housing

**Natl. Obj. Citation** 570.208(a)(3)

Performance Measurements

Objective: Decent Housing
Outcome: Affordability

**Goals and Measurements** 

Priority Need: Housing

Proposed Accomplishments (Quantity): 18
Performance Indicator: Housing Units

**Funding** 

HUD Formula Grant Funding Source: CDBG Amount: \$150,000

### **Project Summary**

This program provides housing rehabilitation grants to low- and moderate-income single-unit residences of the Unincorporated 2nd Supervisorial District and Athens-Westmont.

### Service Area

Region	<u>Type</u>	<u>Population</u>	Low/Mod Pop
5409.01 Unincorporated - Athens Village	Census Tract	4,790	3,820
5410.01 Unincorporated - Rosewood/East Gardena	Census Tract	1,085	645
5411.00 Unincorporated - Rosewood/West Rancho Dominguez	Census Tract	3,147	2,002
5418.02 Unincorporated - East Rancho Dominguez	Census Tract	370	163
5420.00 Unincorporated - East Rancho Dominguez	Census Tract	1,440	1,113
5421.03 Unincorporated - East Rancho Dominguez	Census Tract	1,568	1,152
5421.04 Unincorporated - East Rancho Dominguez	Census Tract	1,556	990
5421.05 Unincorporated - East Rancho Dominguez	Census Tract	2,452	2,243
5421.06 Unincorporated - East Rancho Dominguez	Census Tract	1,701	1,375
5422.00 Unincorporated - East Rancho Dominguez	Census Tract	3,490	2,674
5430.00 Unincorporated - West Rancho Dominguez	Census Tract	1,760	1,170
5433.05 Unincorporated - Rancho Dominguez	Census Tract	1,368	585
5435.01 Unincorporated - West Carson	Census Tract	300	110
5435.02 Unincorporated - West Carson	Census Tract	4,635	2,310

2010 2010 7.000011 10111 1000000 110,0000					
5435.03 Unincorporated - West Carson	Census Tract	4,735	1,705		
5436.02 Unincorporated - West Carson	Census Tract	7,040	3,000		
5436.03 Unincorporated - West Carson	Census Tract	4,090	1,550		
6001.00 Unincorporated - Athens-Westmont	Census Tract	6,230	4,600		
6002.01 Unincorporated - Athens-Westmont	Census Tract	4,415	3,260		
6002.02 Unincorporated - Athens-Westmont	Census Tract	6,310	5,235		
6003.02 Unincorporated - Athens-Westmont	Census Tract	3,120	2,030		
6003.03 Unincorporated - Athens-Westmont	Census Tract	3,820	3,390		
6003.04 Unincorporated - Athens-Westmont	Census Tract	2,850	2,500		
6004.00 Unincorporated - Athens-Westmont	Census Tract	4,350	2,410		
6015.01 Unincorporated - Lennox	Census Tract	1,900	1,622		
6015.02 Unincorporated - Lennox	Census Tract	3,285	2,660		
6016.00 Unincorporated - Lennox	Census Tract	4,020	3,402		
6017.00 Unincorporated - Lennox	Census Tract	2,133	1,786		
6018.01 Unincorporated - Lennox	Census Tract	1,905	1,450		
6018.02 Unincorporated - Lennox	Census Tract	2,897	2,003		
6022.00 Unincorporated - Del Aire	Census Tract	2,960	1,172		
6023.01 Unincorporated - Wiseburn	Census Tract	3,772	1,320		
6027.00 Unincorporated - Athens-Westmont	Census Tract	592	128		
6028.01 Unincorporated - Athens-Westmont	Census Tract	3,415	2,615		
6028.02 Unincorporated - Athens-Westmont	Census Tract	4,235	2,485		
Grand Total:		107,736	70,675	65.60 % Low/Mod	

#### Identification

 Project No.:
 601591-18
 Jurisdiction:
 2nd District

 Project Title:
 Food Distribution & CalFresh Applicants Outreach Project

 Operating Agency:
 West Angeles Community Development Corporation

Subrecipient Type: CBO

**Eligibility** 

Activity Code: 05W Food Bank

Eligibility Citation: 570.201(e)

National Objective: LMC Low/Mod Limited Clientele

Natl. Obj. Citation 570.208(a)(2) (i)(B)

Performance Measurements

Objective: Suitable Living Environment
Outcome: Availability/Accessibility

Goals and Measurements

Priority Need: CD - Public Services
Proposed Accomplishments (Quantity): 1,100
Performance Indicator: People (General)

**Funding** 

HUD Formula Grant Funding Source: CDBG Amount: \$52,657

### **Project Summary**

This continuing program provides fresh and non-perishable foods to low- and moderate-income individuals and families to increase the immediate health outcomes of these individuals and families. In addition, participants will be assisted in accessing additional resources for food assistance.

### Service Area

RegionTypePopulationLow/Mod PopDistrict 2 - UnincorporatedUnincorporated District234,479154,899

Grand Total: 234,479 154,899 66.06 % Low/Mod

### Identification

Project No.:601834-18Jurisdiction:2nd DistrictProject Title:Second District Wide Community Business Revitalization Program

Operating Agency: Economic and Housing Development Division

Subrecipient Type: Division of CDC

**Eligibility** 

Activity Code: 14E Rehabilitation: Publicly or Privately-Owned Commercial/Industrial

**Eligibility Citation:** 570.202

National Objective: LMA Low/Mod Area

**Natl. Obj. Citation** 570.208(a)(1)

Performance Measurements

**Objective:** Creating Economic Opportunity

Outcome: Sustainability

Goals and Measurements

Priority Need: CD - Economic

Development

Proposed Accomplishments (Quantity): 1
Performance Indicator: Businesses

<u>Funding</u>

HUD Formula Grant Funding Source: CDBG Amount: \$100,000

### **Project Summary**

This Community Business Revitalization Program provides grants up to \$300,000 to commercial property owners for the design and construction of improvements to the exterior of commercial buildings including, but not limited to, painting, signage, windows, awnings, lighting, and lead-based paint and/or asbestos abatement. This activity also allows for exterior and interior work when necessary to correct violations of the County Building Code, ADA, and other public health and safety issues. The program is offered to local businesses in the low- and moderate income unincorporated areas within the Second Supervisorial District.

### Identification

Project No.:601898-18Jurisdiction:2nd DistrictProject Title:Wilmington and 118th Library Section 108 Loan Repayment

Operating Agency: Economic and Housing Development Division

Subrecipient Type: Division of CDC

Eligibility

Activity Code: 19F Repayments of Section 108 Loan Principal

Eligibility Citation: 570.705(c)

National Objective: EXE Exempt

Natl. Obj. Citation N/A

Performance Measurements

Objective: N/A
Outcome: N/A

Goals and Measurements

Priority Need: CD - Other

Proposed Accomplishments (Quantity): 0

Performance Indicator: Other

Funding

HUD Formula Grant Funding Source: CDBG Amount: \$60,000

### **Project Summary**

This project funds the repayment of an \$1,853,000 Section 108 Loan and fees associated with interim funding for the Willowbrook Library. The loan was issued to the Community Development Commission to fund the development of a public library located on the northwest corner of 118th Street and Wilmington Avenue in the unincorporated area of Willowbrook.

#### Identification

**Project No.:** 601944-18 **Jurisdiction:** 2nd District

Project Title: South Bay Gardens Unit Flooring

Operating Agency: Housing Authority of the County of Los Angeles - HMD

Subrecipient Type: Division of CDC

Eligibility

Activity Code: 14C Public Housing Modernization

Eligibility Citation: 570.202

National Objective: LMH Low/Mod Housing

**Natl. Obj. Citation** 570.208(a)(3)

Performance Measurements

Objective: Decent Housing
Outcome: Affordability

Goals and Measurements

Priority Need: Housing

Proposed Accomplishments (Quantity): 100
Performance Indicator: Housing Units

**Funding** 

HUD Formula Grant Funding Source: CDBG Amount: \$300,000

**Project Summary** 

This new project provides for the replacement of all one hundred (100) units flooring at the South Bay Gardens Senior complex.

Location

Name: South County Scattered Sites Southbay Gardens

Address: 230 E 130th St

City: Los Angeles ZIP: 90061

Service Area

RegionTypePopulationLow/Mod Pop5409.02 BG 3 Unincorporated - WillowbrookBlock Groups1,9101,585

Grand Total: 1,910 1,585 82.98 % Low/Mod

### Identification

**Project No.:** 601946-18 **Jurisdiction:** 2nd District

Project Title: Ujima Disposition

Operating Agency: Housing Authority of the County of Los Angeles - HMD

Subrecipient Type: Division of CDC

Eligibility

Activity Code: 02 Disposition

Eligibility Citation: 570.201(b)

National Objective: LMA Low/Mod Area

Natl. Obj. Citation 570.208(a)(1) (i)

Performance Measurements

Objective: Suitable Living Environment

Outcome: Sustainability

Goals and Measurements

Priority Need: CD - Public Facilities
Proposed Accomplishments (Quantity): 1
Performance Indicator: Public Facilities

**Funding** 

HUD Formula Grant Funding Source: CDBG Amount: \$20,000

**Project Summary** 

This project temporarily maintains the vacant and demolished Ujima Village housing development pending disposition of the property to Los Angeles County for recreational use.

Location

Name: Ujima Village Housing Development

Address: 941 E 126th St

City: Los Angeles ZIP: 90059

Service Area

RegionTypePopulationLow/Mod Pop5408.00 BG 4 Unincorporated - WillowbrookBlock Groups1,290940

Grand Total: 1,290 940 72.87 % Low/Mod

### Identification

Project No.: E96201-18 Jurisdiction: 2nd District

Project Title: Homeless Shelter and Ancillary Services

Operating Agency: 1736 Family Crisis Center

Subrecipient Type: CBO

Eligibility

Activity Code: 05G Battered and Abused Spouses

Eligibility Citation: 570.201(e)

National Objective: LMC Low/Mod Limited Clientele

Natl. Obj. Citation 570.208(a)(2) (i)(A)

Performance Measurements

Objective: Suitable Living Environment
Outcome: Availability/Accessibility

Goals and Measurements

Priority Need: Special Needs/Non-

Homeless

Proposed Accomplishments (Quantity): 230
Performance Indicator: People (General)

**Funding** 

HUD Formula Grant Funding Source: CDBG Amount: \$48,000

### **Project Summary**

This project provides comprehensive shelter, 24-hour crisis hotline responses, emergency walk-in assistance, and case management at the Homeless Shelter Ancillary (HSA) Project.

Service Area

RegionTypePopulationLow/Mod PopDistrict 2 - UnincorporatedUnincorporated District234,479154,899

Grand Total: 234,479 154,899 66.06 % Low/Mod

### Identification

Project No.: E96212-18 Jurisdiction: 2nd District

Project Title: Children's Project-CRP

Operating Agency: Wayfinder Family Services

Subrecipient Type: CBO

Eligibility

Activity Code: 05B Services for the Disabled

Eligibility Citation: 570.201(e)

National Objective: LMC Low/Mod Limited Clientele

Natl. Obj. Citation 570.208(a)(2) (i)(A)

Performance Measurements

Objective: Suitable Living Environment
Outcome: Availability/Accessibility

Goals and Measurements

Priority Need: Special Needs/Non-

Homeless

Proposed Accomplishments (Quantity): 30 Performance Indicator: People (General)

**Funding** 

HUD Formula Grant Funding Source: CDBG Amount: \$25,000

### **Project Summary**

This continuing Children's Residential Program provides for the purchase of toys and equipment for behavioral and therapeutic service to young persons aged 5-22 years that are blind/visually impaired and/or have multiple disabilities.

Service Area

RegionTypePopulationLow/Mod PopDistrict 2 - UnincorporatedUnincorporated District234,479154,899

Grand Total: 234,479 154,899 66.06 % Low/Mod

### Identification

Project No.: F96227-18 Jurisdiction: 2nd District

Project Title: Homeowners Fraud Prevention Project

Operating Agency: Department of Consumer and Business Affairs

Subrecipient Type: L.A. County Dept.

**Eligibility** 

Activity Code: 05I Crime Awareness/Prevention

Eligibility Citation: 570.201(e)

National Objective: LMC Low/Mod Limited Clientele

Natl. Obj. Citation 570.208(a)(2) (i)(B)

Performance Measurements

Objective: Suitable Living Environment
Outcome: Availability/Accessibility

Goals and Measurements

Priority Need: CD - Anti-Crime
Proposed Accomplishments (Quantity): 20

Performance Indicator: People (General)

**Funding** 

HUD Formula Grant Funding Source: CDBG Amount: \$50,000

### **Project Summary**

This Project will provide assistance to low- and moderate-income homeowners from being victims of fraud in the purchase of a home; equity transactions including identity theft; and in the purchase of household goods and services.

### Service Area

Region	<u>Type</u>	<u>Population</u>	Low/Mod Pop
5327.00 Unincorporated - Florence-Firestone	Census Tract	1,780	1,245
5328.00 Unincorporated - Florence-Firestone	Census Tract	3,990	3,040
5329.00 Unincorporated - Florence-Firestone	Census Tract	6,315	5,505
5330.01 Unincorporated - Florence-Firestone	Census Tract	3,935	2,815
5330.02 Unincorporated - Florence-Firestone	Census Tract	1,797	1,297
5349.00 Unincorporated - Florence-Firestone	Census Tract	6,875	5,135
5350.01 Unincorporated - Florence-Firestone	Census Tract	4,760	3,405
5350.02 Unincorporated - Florence-Firestone	Census Tract	3,165	2,705
5351.01 Unincorporated - Florence-Firestone	Census Tract	7,185	5,685
5351.02 Unincorporated - Florence-Firestone	Census Tract	4,010	2,805
5352.00 Unincorporated - Florence-Firestone	Census Tract	5,995	4,175
5353.00 Unincorporated - Florence-Firestone	Census Tract	5,870	5,000
5354.00 Unincorporated - Florence-Firestone	Census Tract	3,600	2,950
5404.00 Unincorporated - Willowbrook	Census Tract	2,265	2,035

	•	•	
5406.00 Unincorporated - Willowbrook	Census Tract	3,550	2,960
5407.00 Unincorporated - Willowbrook	Census Tract	2,890	1,935
5408.00 Unincorporated - Willowbrook	Census Tract	5,285	3,290
5409.01 Unincorporated - Athens Village	Census Tract	4,790	3,820
5409.02 Unincorporated - Willowbrook	Census Tract	4,770	3,065
5410.01 Unincorporated - Rosewood/East Gardena	Census Tract	1,085	645
5411.00 Unincorporated - Rosewood/West Rancho Dominguez	Census Tract	3,147	2,002
5412.00 Unincorporated - Rosewood	Census Tract	1,148	466
5412.00 Unincorporated - Willowbrook	Census Tract	195	130
5414.00 Unincorporated - Willowbrook	Census Tract	7,455	5,895
5415.00 Unincorporated - Willowbrook	Census Tract	5,645	4,865
5418.02 Unincorporated - East Rancho Dominguez	Census Tract	370	163
5420.00 Unincorporated - East Rancho Dominguez	Census Tract	1,440	1,113
5421.03 Unincorporated - East Rancho Dominguez	Census Tract	1,568	1,152
5421.04 Unincorporated - East Rancho Dominguez	Census Tract	1,556	990
5421.05 Unincorporated - East Rancho Dominguez	Census Tract	2,452	2,243
5421.06 Unincorporated - East Rancho Dominguez	Census Tract	1,701	1,375
5422.00 Unincorporated - East Rancho Dominguez	Census Tract	3,490	2,674
5430.00 Unincorporated - West Rancho Dominguez	Census Tract	1,760	1,170
5433.05 Unincorporated - Rancho Dominguez	Census Tract	1,368	585
5435.01 Unincorporated - West Carson	Census Tract	300	110
5435.02 Unincorporated - West Carson	Census Tract	4,635	2,310
5435.03 Unincorporated - West Carson	Census Tract	4,735	1,705
5436.02 Unincorporated - West Carson	Census Tract	7,040	3,000
5436.03 Unincorporated - West Carson	Census Tract	4,090	1,550
6001.00 Unincorporated - Athens-Westmont	Census Tract	6,230	4,600
6002.01 Unincorporated - Athens-Westmont	Census Tract	4,415	3,260
6002.02 Unincorporated - Athens-Westmont	Census Tract	6,310	5,235
6003.02 Unincorporated - Athens-Westmont	Census Tract	3,120	2,030
6003.03 Unincorporated - Athens-Westmont	Census Tract	3,820	3,390
6003.04 Unincorporated - Athens-Westmont	Census Tract	2,850	2,500

		,,,,,,,,,,,,,,,,,,,,,,,,,,,,,,,,,,,,,,,		
6004.00 Unincorporated - Athens-Westmont	Census Tract	4,350	2,410	
6015.01 Unincorporated - Lennox	Census Tract	1,900	1,622	
6015.02 Unincorporated - Lennox	Census Tract	3,285	2,660	
6016.00 Unincorporated - Lennox	Census Tract	4,020	3,402	
6017.00 Unincorporated - Lennox	Census Tract	2,133	1,786	
6018.01 Unincorporated - Lennox	Census Tract	1,905	1,450	
6018.02 Unincorporated - Lennox	Census Tract	2,897	2,003	
6022.00 Unincorporated - Del Aire	Census Tract	2,960	1,172	
6025.09 Unincorporated - Hawthorne	Census Tract	978	666	
6027.00 Unincorporated - Athens-Westmont	Census Tract	592	128	
6028.01 Unincorporated - Athens-Westmont	Census Tract	3,415	2,615	
6028.02 Unincorporated - Athens-Westmont	Census Tract	4,235	2,485	
6037.02 Unincorporated - El Camino Village	Census Tract	4,145	1,475	
6037.04 Unincorporated - El Camino Village	Census Tract	4,607	3,777	
7030.01 Unincorporated - Ladera Heights	Census Tract	2,922	1,087	
7030.02 Unincorporated - Ladera Heights	Census Tract	5,640	965	
7031.00 Unincorporated - View Park/Windsor Hills	Census Tract	5,370	1,615	
7032.00 Unincorporated - View Park/Windsor Hills	Census Tract	5,400	1,840	
Grand Total:		225,506	151,183	67.04 % Low/Mod

#### Identification

Project No.: F96228-18 Jurisdiction: 2nd District

Project Title: Team Ridley-Thomas Drug Prevention and Gang Intervention Program

Operating Agency: Department of Parks and Recreation

Subrecipient Type: L.A. County Dept.

Eligibility

Activity Code: 05L Child Care Services

Eligibility Citation: 570.201(e)

National Objective: LMC Low/Mod Limited Clientele

**Natl. Obj. Citation** 570.208(a)(2) (i)(B)

Performance Measurements

Objective: Suitable Living Environment
Outcome: Availability/Accessibility

Goals and Measurements

Priority Need: CD - Youth Programs
Proposed Accomplishments (Quantity): 220
Performance Indicator: People (General)

**Funding** 

HUD Formula Grant Funding Source: CDBG Amount: \$138,000

### **Project Summary**

This continuing recreational and educational youth program is offered at East Rancho Dominguez, Washington, Lennox, and Ted Watkins Park. Programs include: arts and crafts, sports, summer day camp art, tutoring, environmental and nature education. Guest speakers address drug prevention and gang intervention by discussing self-pride, nutrition, and career awareness. Educational field trips and cultural events are also held throughout the year.

### Service Area

unity 16.140	) 12.923	
unity 59,27	45,762	
<del></del>		
	unity 12,577 unity 59,277	unity 12,577 9,710

### Identification

Project No.: F96232-18 Jurisdiction: 2nd District

Project Title: Century Station Code Enforcement Project
Operating Agency: Sheriff's Dept., Los Angeles County

Subrecipient Type: L.A. County Dept.

Eligibility

Activity Code: 15 Code Enforcement

**Eligibility Citation:** 570.202(c)

National Objective: LMA Low/Mod Area

Natl. Obj. Citation 570.208(a)(1) (i)

Performance Measurements

Objective: Suitable Living Environment

Outcome: Sustainability

Goals and Measurements

Priority Need: Housing

Proposed Accomplishments (Quantity): 5,200 Performance Indicator: People (General)

**Funding** 

HUD Formula Grant Funding Source: CDBG Amount: \$200,000

### **Project Summary**

This continuing project provides for inspections and the issuance of citations for violations pertaining to neglectful or hazardous conditions within buildings and/or on yards located within the predominantly low-to moderate-income census tracts in the specified unincorporated areas of the Second District.

### Service Area

Region	<u>Type</u>	<u>Population</u>	Low/Mod Pop
5327.00 Unincorporated - Florence-Firestone	Census Tract	1,780	1,245
5328.00 Unincorporated - Florence-Firestone	Census Tract	3,990	3,040
5329.00 Unincorporated - Florence-Firestone	Census Tract	6,315	5,505
5330.01 Unincorporated - Florence-Firestone	Census Tract	3,935	2,815
5330.02 Unincorporated - Florence-Firestone	Census Tract	1,797	1,297
5349.00 Unincorporated - Florence-Firestone	Census Tract	6,875	5,135
5350.01 Unincorporated - Florence-Firestone	Census Tract	4,760	3,405
5350.02 Unincorporated - Florence-Firestone	Census Tract	3,165	2,705
5351.01 Unincorporated - Florence-Firestone	Census Tract	7,185	5,685
5351.02 Unincorporated - Florence-Firestone	Census Tract	4,010	2,805
5352.00 Unincorporated - Florence-Firestone	Census Tract	5,995	4,175
5353.00 Unincorporated - Florence-Firestone	Census Tract	5,870	5,000
5354.00 Unincorporated - Florence-Firestone	Census Tract	3,600	2,950
5404.00 Unincorporated - Willowbrook	Census Tract	2,265	2,035

5406.00 Unincorporated - Willowbrook	Census Tract	3,550	2,960
5407.00 Unincorporated - Willowbrook	Census Tract	2,890	1,935
5408.00 Unincorporated - Willowbrook	Census Tract	5,285	3,290
5409.01 Unincorporated - Athens Village	Census Tract	4,790	3,820
5409.02 Unincorporated - Willowbrook	Census Tract	4,770	3,065
5410.01 Unincorporated - Rosewood/East Gardena	Census Tract	1,085	645
5411.00 Unincorporated - Rosewood/West Rancho Dominguez	Census Tract	3,147	2,002
5412.00 Unincorporated - Rosewood	Census Tract	1,148	466
5412.00 Unincorporated - Willowbrook	Census Tract	195	130
5414.00 Unincorporated - Willowbrook	Census Tract	7,455	5,895
5415.00 Unincorporated - Willowbrook	Census Tract	5,645	4,865
5418.02 Unincorporated - East Rancho Dominguez	Census Tract	370	163
5420.00 Unincorporated - East Rancho Dominguez	Census Tract	1,440	1,113
5421.03 Unincorporated - East Rancho Dominguez	Census Tract	1,568	1,152
5421.04 Unincorporated - East Rancho Dominguez	Census Tract	1,556	990
5421.05 Unincorporated - East Rancho Dominguez	Census Tract	2,452	2,243
5421.06 Unincorporated - East Rancho Dominguez	Census Tract	1,701	1,375
5422.00 Unincorporated - East Rancho Dominguez	Census Tract	3,490	2,674
6001.00 Unincorporated - Athens-Westmont	Census Tract	6,230	4,600
6002.01 Unincorporated - Athens-Westmont	Census Tract	4,415	3,260
6002.02 Unincorporated - Athens-Westmont	Census Tract	6,310	5,235
6003.02 Unincorporated - Athens-Westmont	Census Tract	3,120	2,030
6003.03 Unincorporated - Athens-Westmont	Census Tract	3,820	3,390
6003.04 Unincorporated - Athens-Westmont	Census Tract	2,850	2,500
6004.00 Unincorporated - Athens-Westmont	Census Tract	4,350	2,410
6015.01 Unincorporated - Lennox	Census Tract	1,900	1,622
6015.02 Unincorporated - Lennox	Census Tract	3,285	2,660
6016.00 Unincorporated - Lennox	Census Tract	4,020	3,402
6017.00 Unincorporated - Lennox	Census Tract	2,133	1,786
6018.01 Unincorporated - Lennox	Census Tract	1,905	1,450
6018.02 Unincorporated - Lennox	Census Tract	2,897	2,003

6027.00 Unincorporated - Athens-Westmont	Census Tract	592	128	
6028.01 Unincorporated - Athens-Westmont	Census Tract	3,415	2,615	
6028.02 Unincorporated - Athens-Westmont	Census Tract	4,235	2,485	
6037.02 Unincorporated - El Camino Village	Census Tract	4,145	1,475	
6037.04 Unincorporated - El Camino Village	Census Tract	4,607	3,777	
Grand Total:		178,308	133,408	74.82 % Low/Mod

## Identification

Project No.: L96217-18 Jurisdiction: 2nd District

**Project Title:** Handyworker Program (PACE)

Operating Agency: Pacific Asian Consortium in Employment

Subrecipient Type: CBO

**Eligibility** 

Activity Code: 14A Rehabilitation: Single-Unit Residential

Eligibility Citation: 570.202

National Objective: LMH Low/Mod Housing

**Natl. Obj. Citation** 570.208(a)(3)

Performance Measurements

Objective: Decent Housing
Outcome: Affordability

**Goals and Measurements** 

Priority Need: Housing

Proposed Accomplishments (Quantity): 34
Performance Indicator: Housing Units

**Funding** 

**HUD Formula Grant Funding Source:** CDBG **Amount:** \$157,000

## **Project Summary**

This continuing program provides minor home repair services for low- and moderate-income homeowners residing within the unincorporated Willowbrook, Florence-Firestone, Athens-Westmont, Ladera Heights, View Park-Windsor Hills, and Camino Village areas of the Second Supervisorial District

## Service Area

Region	<u>Type</u>	<u>Population</u>	Low/Mod Pop
5327.00 BG 1 Unincorporated - Florence-Firestone	Block Groups	1,025	635
5327.00 BG 2 Unincorporated - Florence-Firestone	Block Groups	755	610
5328.00 BG 1 Unincorporated - Florence-Firestone	Block Groups	1,685	1,110
5328.00 BG 2 Unincorporated - Florence-Firestone	Block Groups	2,305	1,930
5329.00 BG 1 Unincorporated - Florence-Firestone	Block Groups	670	640
5329.00 BG 2 Unincorporated - Florence-Firestone	Block Groups	1,430	1,220
5329.00 BG 3 Unincorporated - Florence-Firestone	Block Groups	2,550	2,025
5329.00 BG 4 Unincorporated - Florence-Firestone	Block Groups	1,665	1,620
5349.00 BG 1 Unincorporated - Florence-Firestone	Block Groups	1,425	1,380
5349.00 BG 2 Unincorporated - Florence-Firestone	Block Groups	1,850	1,470
5349.00 BG 3 Unincorporated - Florence-Firestone	Block Groups	1,945	1,390
5349.00 BG 4 Unincorporated - Florence-Firestone	Block Groups	1,655	895
5351.01 BG 1 Unincorporated - Florence-Firestone	Block Groups	1,765	1,270
5351.01 BG 2 Unincorporated - Florence-Firestone	Block Groups	1,015	915

5351.01 BG 3 Unincorporated - Florence-Firestone	Block Groups	525	340
5351.01 BG 4 Unincorporated - Florence-Firestone	Block Groups	2,245	1,865
5351.01 BG 5 Unincorporated - Florence-Firestone	Block Groups	1,635	1,295
5351.02 BG 1 Unincorporated - Florence-Firestone	Block Groups	910	350
5351.02 BG 2 Unincorporated - Florence-Firestone	Block Groups	2,285	1,935
5351.02 BG 3 Unincorporated - Florence-Firestone	Block Groups	815	520
5352.00 BG 1 Unincorporated - Florence-Firestone	Block Groups	1,980	1,460
5352.00 BG 2 Unincorporated - Florence-Firestone	Block Groups	2,435	1,870
5352.00 BG 3 Unincorporated - Florence-Firestone	Block Groups	1,580	845
5353.00 BG 1 Unincorporated - Florence-Firestone	Block Groups	1,065	905
5353.00 BG 2 Unincorporated - Florence-Firestone	Block Groups	820	820
5353.00 BG 3 Unincorporated - Florence-Firestone	Block Groups	1,575	1,365
5353.00 BG 4 Unincorporated - Florence-Firestone	Block Groups	1,395	1,005
5353.00 BG 5 Unincorporated - Florence-Firestone	Block Groups	1,015	905
5354.00 BG 1 Unincorporated - Florence-Firestone	Block Groups	1,815	1,450
5354.00 BG 2 Unincorporated - Florence-Firestone	Block Groups	1,105	850
5354.00 BG 3 Unincorporated - Florence-Firestone	Block Groups	680	650
5404.00 BG 1 Unincorporated - Willowbrook	Block Groups	1,145	975
5404.00 BG 2 Unincorporated - Willowbrook	Block Groups	1,120	1,060
5406.00 BG 1 Unincorporated - Willowbrook	Block Groups	2,375	1,885
5406.00 BG 2 Unincorporated - Willowbrook	Block Groups	1,175	1,075
5407.00 BG 1 Unincorporated - Willowbrook	Block Groups	810	775
5407.00 BG 2 Unincorporated - Willowbrook	Block Groups	1,030	695
5407.00 BG 3 Unincorporated - Willowbrook	Block Groups	1,050	465
5408.00 BG 1 Unincorporated - Willowbrook	Block Groups	485	270
5408.00 BG 2 Unincorporated - Willowbrook	Block Groups	1,115	895
5408.00 BG 3 Unincorporated - Willowbrook	Block Groups	1,035	655
5408.00 BG 4 Unincorporated - Willowbrook	Block Groups	1,290	940
5408.00 BG 5 Unincorporated - Willowbrook	Block Groups	1,360	530
5409.01 BG 1 Unincorporated - Athens Village	Block Groups	1,600	1,380
5409.01 BG 2 Unincorporated - Athens Village	Block Groups	1,385	1,130

5409.01 BG 3 Unincorporated - Athens Village	Block Groups	990	655
5409.01 BG 4 Unincorporated - Athens Village	Block Groups	815	655
5409.02 BG 1 Unincorporated - Willowbrook	Block Groups	1,540	615
5409.02 BG 2 Unincorporated - Willowbrook	Block Groups	1,320	865
5409.02 BG 3 Unincorporated - Willowbrook	Block Groups	1,910	1,585
5409.02 BG 4 Unincorporated - Willowbrook	Block Groups		
5412.00 BG 4 Unincorporated - Willowbrook	Block Groups	195	130
5414.00 BG 1 Unincorporated - Willowbrook	Block Groups	2,125	1,630
5414.00 BG 2 Unincorporated - Willowbrook	Block Groups	1,275	985
5414.00 BG 3 Unincorporated - Willowbrook	Block Groups	790	630
5414.00 BG 4 Unincorporated - Willowbrook	Block Groups	1,035	795
5414.00 BG 5 Unincorporated - Willowbrook	Block Groups	2,230	1,855
5415.00 BG 1 Unincorporated - Willowbrook	Block Groups	1,490	1,375
5415.00 BG 2 Unincorporated - Willowbrook	Block Groups	1,130	985
5415.00 BG 3 Unincorporated - Willowbrook	Block Groups	1,440	920
5415.00 BG 4 Unincorporated - Willowbrook	Block Groups	1,585	1,585
6001.00 BG 1 Unincorporated - Athens-Westmont	Block Groups	2,525	1,965
6001.00 BG 2 Unincorporated - Athens-Westmont	Block Groups	1,890	1,015
6001.00 BG 3 Unincorporated - Athens-Westmont	Block Groups	1,815	1,620
6002.01 BG 1 Unincorporated - Athens-Westmont	Block Groups	2,220	1,760
6002.01 BG 2 Unincorporated - Athens-Westmont	Block Groups	1,430	775
6002.01 BG 3 Unincorporated - Athens-Westmont	Block Groups	765	725
6002.02 BG 1 Unincorporated - Athens-Westmont	Block Groups	2,450	1,995
6002.02 BG 2 Unincorporated - Athens-Westmont	Block Groups	2,850	2,470
6002.02 BG 3 Unincorporated - Athens-Westmont	Block Groups	1,010	770
6003.02 BG 1 Unincorporated - Athens-Westmont	Block Groups	1,695	1,170
6003.02 BG 2 Unincorporated - Athens-Westmont	Block Groups	640	300
6003.02 BG 3 Unincorporated - Athens-Westmont	Block Groups	785	560
6004.00 BG 1 Unincorporated - Athens-Westmont	Block Groups	1,540	1,075
6004.00 BG 2 Unincorporated - Athens-Westmont	Block Groups	940	415
6004.00 BG 3 Unincorporated - Athens-Westmont	Block Groups	560	265

		,		
6004.00 BG 4 Unincorporated - Athens-Westmont	Block Groups	1,310	655	
6027.00 BG 1 Unincorporated - Athens-Westmont	Block Groups	592	128	
6037.02 BG 1 Unincorporated - El Camino Village	Block Groups	1,140	660	
6037.02 BG 2 Unincorporated - El Camino Village	Block Groups	1,425	440	
6037.02 BG 3 Unincorporated - El Camino Village	Block Groups	1,005	205	
6037.02 BG 4 Unincorporated - El Camino Village	Block Groups	575	170	
6037.04 BG 1 Unincorporated - El Camino Village	Block Groups	622	535	
6037.04 BG 2 Unincorporated - El Camino Village	Block Groups	1,375	942	
6037.04 BG 3 Unincorporated - El Camino Village	Block Groups	2,610	2,300	
7030.02 BG 1 Unincorporated - Ladera Heights	Block Groups	1,485	155	
7030.02 BG 2 Unincorporated - Ladera Heights	Block Groups	1,370	240	
7030.02 BG 3 Unincorporated - Ladera Heights	Block Groups	1,220	360	
7030.02 BG 4 Unincorporated - Ladera Heights	Block Groups	1,565	210	
7031.00 BG 1 Unincorporated - View Park/Windsor Hills	Block Groups	665	35	
7031.00 BG 2 Unincorporated - View Park/Windsor Hills	Block Groups	1,330	340	
7031.00 BG 3 Unincorporated - View Park/Windsor Hills	Block Groups	1,135	430	
7031.00 BG 4 Unincorporated - View Park/Windsor Hills	Block Groups	815	330	
7031.00 BG 5 Unincorporated - View Park/Windsor Hills	Block Groups	805	310	
7031.00 BG 6 Unincorporated - View Park/Windsor Hills	Block Groups	620	170	
7032.00 BG 1 Unincorporated - View Park/Windsor Hills	Block Groups	1,055	410	
7032.00 BG 2 Unincorporated - View Park/Windsor Hills	Block Groups	660	185	
7032.00 BG 3 Unincorporated - View Park/Windsor Hills	Block Groups	840	660	
7032.00 BG 4 Unincorporated - View Park/Windsor Hills	Block Groups	1,020	130	
7032.00 BG 5 Unincorporated - View Park/Windsor Hills	Block Groups	1,100	125	
7032.00 BG 6 Unincorporated - View Park/Windsor Hills	Block Groups	725	330	
Grand Total:		132,644	90,870	68.51 % Low/Mod

# 3rd District

## Identification

Project No.: 601745-18 Jurisdiction: 3rd District

Project Title: Domestic Violence Crisis Shelter Services

Operating Agency: OPCC Subrecipient Type: CBO

**Eligibility** 

Activity Code: 05G Battered and Abused Spouses

Eligibility Citation: 570.201(e)

National Objective: LMC Low/Mod Limited Clientele

Natl. Obj. Citation 570.208(a)(2) (i)(A)

Performance Measurements

Objective: Suitable Living Environment
Outcome: Availability/Accessibility

Goals and Measurements

Priority Need: Special Needs/Non-

Homeless

Proposed Accomplishments (Quantity): 25 Performance Indicator: People (General)

**Funding** 

HUD Formula Grant Funding Source: CDBG Amount: \$20,000

## **Project Summary**

This project provides support and a comprehensive system of care for the homeless inclusive of domestic violence prevention, mental and physical health services, substance abuse intervention, temporary and permanent housing, and a range of other services designed to end homelessness.

## Service Area

Region	<u>Type</u>	<u>Population</u>	Low/Mod Pop	
District 1 - Unincorporated	Unincorporated District	259,039	173,249	
District 2 - Unincorporated	Unincorporated District	234,479	154,899	
District 3 - Unincorporated	Unincorporated District	26,449	5,071	
District 4 - Unincorporated	Unincorporated District	202,050	90,747	
District 5 - Unincorporated	Unincorporated District	302,654	112,829	
Grand Total:		1,024,671	536,795	52.39 % Low/Mod

## Identification

Project No.: E96302-18 Jurisdiction: 3rd District

Project Title: Housing Alternatives for Seniors

Operating Agency: Affordable Living for the Aging

Subrecipient Type: CBO

**Eligibility** 

Activity Code: 05A Senior Services

Eligibility Citation: 570.201(e)

National Objective: LMC Low/Mod Limited Clientele

Natl. Obj. Citation 570.208(a)(2) (i)(A)

Performance Measurements

Objective: Suitable Living Environment
Outcome: Availability/Accessibility

Goals and Measurements

Priority Need: CD - Senior Programs
Proposed Accomplishments (Quantity): 12
Performance Indicator: People (General)

Funding

HUD Formula Grant Funding Source: CDBG Amount: \$24,465

## **Project Summary**

The project provides labor, administrative support, community outreach and educational opportunities necessary to implement a housing counseling/home sharing program for seniors, 55 years of age and older.

## Service Area

Region 4000 Mark III		Population	Low/Mod Pop
1352.03 Unincorporated - Westhills	Census Tract	1,110	175
7011.00 Unincorporated - West LA	Census Tract	18	18
8001.01 Unincorporated - Santa Monica Mountains	Census Tract	1,402	315
8001.02 Unincorporated - Santa Monica Mountains	Census Tract	4,362	860
8002.02 Unincorporated - Santa Monica Mountains	Census Tract	3,065	367
8002.03 Unincorporated - Santa Monica Mountains	Census Tract	2,803	538
8003.26 Unincorporated - Santa Monica Mountains	Census Tract	2,173	520
8003.28 Unincorporated - Santa Monica Mountains	Census Tract	675	70
8003.29 Unincorporated - Santa Monica Mountains	Census Tract	3,325	880
8003.30 Unincorporated - Santa Monica Mountains	Census Tract	860	70
8004.06 Unincorporated - Santa Monica Mountains	Census Tract	1,031	186
8004.10 Unincorporated - Santa Monica Mountains	Census Tract	758	132
8005.04 Unincorporated - Santa Monica Mountains	Census Tract	1,100	292
8005.06 Unincorporated - Santa Monica Mountains	Census Tract	2,299	303

Agoura Hills	City/Community	19,688	3,991
Beverly Hills	City/Community	33,985	9,915
Calabasas	City/Community	19,442	4,170
Malibu	City/Community	10,373	2,053
San Fernando	City/Community	23,545	16,050
West Hollywood	City/Community	34,350	18,600
Grand Total:		166,364	59,505 35.77 % Low/Mod

## Identification

Project No.: E96315-18 Jurisdiction: 3rd District

Project Title: Topanga Youth Services
Operating Agency: Topanga Community Club

Subrecipient Type: CBO

**Eligibility** 

Activity Code: 05D Youth Services

Eligibility Citation: 570.201(e)

National Objective: LMC Low/Mod Limited Clientele

Natl. Obj. Citation 570.208(a)(2) (i)(B)

Performance Measurements

Objective: Suitable Living Environment
Outcome: Availability/Accessibility

Goals and Measurements

Priority Need: CD - Youth Programs
Proposed Accomplishments (Quantity): 30
Performance Indicator: People (General)

**Funding** 

HUD Formula Grant Funding Source: CDBG Amount: \$20,000

## **Project Summary**

This continuing program provides activities for at least 51% low- and moderate-income youth ranging in age from 5 to 19 years old from the unincorporated areas of the Third Supervisorial District.

## Service Area

Region	<u>Type</u>	<u>Population</u>	Low/Mod Pop	
8001.01 Unincorporated - Santa Monica Mountains	Census Tract	1,402	315	
8001.02 Unincorporated - Santa Monica Mountains	Census Tract	4,362	860	
8002.02 Unincorporated - Santa Monica Mountains	Census Tract	3,065	367	
8002.03 Unincorporated - Santa Monica Mountains	Census Tract	2,803	538	
8003.26 Unincorporated - Santa Monica Mountains	Census Tract	2,173	520	
8003.28 Unincorporated - Santa Monica Mountains	Census Tract	675	70	
8003.29 Unincorporated - Santa Monica Mountains	Census Tract	3,325	880	
8003.30 Unincorporated - Santa Monica Mountains	Census Tract	860	70	
8004.06 Unincorporated - Santa Monica Mountains	Census Tract	1,031	186	
8004.10 Unincorporated - Santa Monica Mountains	Census Tract	758	132	
8005.04 Unincorporated - Santa Monica Mountains	Census Tract	1,100	292	
8005.06 Unincorporated - Santa Monica Mountains	Census Tract	2,299	303	
Grand Total:		23,853	4,533	19.00 % Low/Mod

## Identification

Project No.: E97301-18 Jurisdiction: 3rd District

Project Title: Homeless Services Center

Operating Agency: St. Joseph Center

Subrecipient Type: CBO

**Eligibility** 

Activity Code: 03T Operating Costs of Homeless/AIDS Patients Programs

Eligibility Citation: 570.201(e)

National Objective: LMC Low/Mod Limited Clientele

Natl. Obj. Citation 570.208(a)(2) (i)(A)

Performance Measurements

Objective: Suitable Living Environment
Outcome: Availability/Accessibility

Goals and Measurements

Priority Need: Homelessness

Proposed Accomplishments (Quantity): 408 Performance Indicator: People (General)

Funding

HUD Formula Grant Funding Source: CDBG Amount: \$20,000

## **Project Summary**

This program provides emergency services such as food, clothing, showers, mail, message, and phones, as well as referrals for shelter, medical, mental health, substance abuse treatment, legal services, long term housing, and case management.

## Service Area

Region	<u>Type</u>	<u>Population</u>	Low/Mod Pop	
District 1 - Unincorporated	Unincorporated District	259,039	173,249	
District 2 - Unincorporated	Unincorporated District	234,479	154,899	
District 3 - Unincorporated	Unincorporated District	26,449	5,071	
District 4 - Unincorporated	Unincorporated District	202,050	90,747	
District 5 - Unincorporated	Unincorporated District	302,654	112,829	
Grand Total:		1,024,671	536,795	52.39 % Low/Mod

# 4th District

## Identification

Project No.: 4KA14A-18 **Jurisdiction**: 4th District

Project Title: Single Family Rehabilitation Loan Program/Single-Unit/District 4

Operating Agency: Economic and Housing Development Division

Subrecipient Type: Division of CDC

Eligibility

Activity Code: 14A Rehabilitation: Single-Unit Residential

Eligibility Citation: 570.202

National Objective: LMH Low/Mod Housing

**Natl. Obj. Citation** 570.208(a)(3)

Performance Measurements

Objective: Decent Housing
Outcome: Affordability

Goals and Measurements

Priority Need: Housing

Proposed Accomplishments (Quantity): 23 Performance Indicator: Housing Units

Funding

HUD Formula Grant Funding Source: CDBG Amount: \$923,814

## **Project Summary**

This continuing activity provides loans to income-eligible homeowners of owner occupied single-family residential units located within the unincorporated areas of the Fourth Supervisorial District for small scale safety related repairs including, but not limited to, roofing, electrical, plumbing, lead-based paint hazard measures, and accessibility modifications.

## Identification

Project No.: 600727-18 Jurisdiction: 4th District

Project Title: Code Enforcement - Fourth District

Operating Agency: Department of Regional Planning

Subrecipient Type: L.A. County Dept.

**Eligibility** 

Activity Code: 15 Code Enforcement

Eligibility Citation: 570.202(c)

National Objective: LMA Low/Mod Area

Natl. Obj. Citation 570.208(a)(1) (i)

Performance Measurements

Objective: Suitable Living Environment

Outcome: Sustainability

Goals and Measurements

Priority Need: Housing

Proposed Accomplishments (Quantity): 87,921
Performance Indicator: People (General)

**Funding** 

HUD Formula Grant Funding Source: CDBG Amount: \$35,000

## **Project Summary**

This project provides a comprehensive code enforcement program in support of the other rehabilitation and public improvement projects in the deteriorating and deteriorated low-moderate income unincorporated areas of the Fourth Supervisorial District. Approximately, 100 property inspections will be conducted and 90 cases will be opened.

## Service Area

Region	<u>Type</u>	<u>Population</u>	Low/Mod Pop
4082.11 Unincorporated - Rowland Heights	Census Tract	2,972	1,922
4082.12 Unincorporated - Rowland Heights	Census Tract	2,410	1,260
4084.01 BG 1 Unincorporated - Hacienda Heights	Block Groups	1,225	660
4085.01 BG 1 Unincorporated - Hacienda Heights	Block Groups	3,540	2,155
4085.04 BG 1 Unincorporated - Hacienda Heights	Block Groups	1,280	735
4085.05 BG 2 Unincorporated - Hacienda Heights	Block Groups	1,340	815
4086.23 BG 1 Unincorporated - Hacienda Heights	Block Groups	3,010	1,560
4086.24 BG 1 Unincorporated - Hacienda Heights	Block Groups	2,515	1,325
4086.28 BG 3 Unincorporated - Hacienda Heights	Block Groups	1,770	1,130
4086.30 BG 1 Unincorporated - Hacienda Heights	Block Groups	910	585
4086.31 BG 1 Unincorporated - Hacienda Heights	Block Groups	3,270	1,690
4086.31 BG 2 Unincorporated - Hacienda Heights	Block Groups	1,300	690
4086.31 BG 3 Unincorporated - Hacienda Heights	Block Groups	750	475

4087.04 Unincorporated - Rowland Heights	Census Tract	3,365	1,815	
4087.23 Unincorporated - Rowland Heights	Census Tract	2,935	1,920	
4087.24 Unincorporated - Rowland Heights	Census Tract	5,335	4,240	
5010.01 Unincorporated - West Whittier/Los Nietos	Census Tract	2,233	1,303	
5010.02 BG 1 Unincorporated - West Whittier/Los Nietos	Block Groups	1,178	650	
5021.00 Unincorporated - West Whittier/Los Nietos	Census Tract	2,960	1,585	
5022.00 BG 1 Unincorporated - West Whittier/Los Nietos	Block Groups	1,072	575	
5022.00 BG 4 Unincorporated - West Whittier/Los Nietos	Block Groups	1,245	780	
5022.00 BG 5 Unincorporated - West Whittier/Los Nietos	Block Groups	442	260	
5023.01 BG 2 Unincorporated - West Whittier/Los Nietos	Block Groups	650	460	
5023.01 BG 3 Unincorporated - West Whittier/Los Nietos	Block Groups	1,865	1,250	
5023.01 BG 4 Unincorporated - West Whittier/Los Nietos	Block Groups	852	460	
5023.01 BG 5 Unincorporated - West Whittier/Los Nietos	Block Groups	640	480	
5023.02 BG 1 Unincorporated - West Whittier/Los Nietos	Block Groups	1,355	1,130	
5029.02 Unincorporated - South Whittier	Census Tract	1,604	1,098	
5030.00 Unincorporated - South Whittier	Census Tract	5,295	3,510	
5031.03 Unincorporated - South Whittier	Census Tract	4,680	2,665	
5031.04 Unincorporated - South Whittier	Census Tract	2,600	1,770	
5031.05 Unincorporated - South Whittier	Census Tract	4,050	2,990	
5031.06 BG 2 Unincorporated - South Whittier	Block Groups	550	285	
5031.06 BG 3 Unincorporated - South Whittier	Block Groups	1,725	1,275	
5032.02 BG 3 Unincorporated - South Whittier	Block Groups	1,480	1,000	
5033.02 Unincorporated - South Whittier	Census Tract	6,830	3,800	
5035.01 BG 3 Unincorporated - South Whittier	Block Groups	3,765	2,130	
5546.00 BG 2 Unincorporated - Cerritos	Block Groups	1,108	712	
6099.00 Unincorporated - La Rambla	Census Tract	1,815	930	
Grand Total:		87,921	54,075	61.50 % Low/Mod

## Identification

Project No.: 601590-18 Jurisdiction: 4th District

Project Title: Pathfinder Senior Recreation Program

Operating Agency: Department of Parks and Recreation

Subrecipient Type: L.A. County Dept.

**Eligibility** 

Activity Code: 05A Senior Services

Eligibility Citation: 570.201(e)

National Objective: LMC Low/Mod Limited Clientele

Natl. Obj. Citation 570.208(a)(2) (i)(A)

Performance Measurements

Objective: Suitable Living Environment
Outcome: Availability/Accessibility

Goals and Measurements

Priority Need: CD - Senior Programs
Proposed Accomplishments (Quantity): 55
Performance Indicator: People (General)

Funding

HUD Formula Grant Funding Source: CDBG Amount: \$20,000

**Project Summary** 

The continuing CDBG Senior Program offered at Pathfinder Park is designed to meet the needs of low- and moderate-income senior citizens (ages 55 years and older), from the unincorporated areas of the County of Los Angeles Fourth Supervisorial District.

Location

Name: Pathfinder Park

Address: 18150 E Pathfinder Rd

City: Rowland Heights ZIP: 91748

Service Area

RegionTypePopulationLow/Mod PopUnincorporated - Rowland HeightsCity/Community46,54220,568

Grand Total: 46,542 20,568 44.19 % Low/Mod

## Identification

Project No.: 601682-18 Jurisdiction: 4th District

Project Title: Youth and Adult Educational Services

Operating Agency: Office of Samoan Affairs

Subrecipient Type: CBO

Eligibility

Activity Code: 05 Public Services (General)

Eligibility Citation: 570.201(e)

National Objective: LMC Low/Mod Limited Clientele

Natl. Obj. Citation 570.208(a)(2) (i)(D)

Performance Measurements

Objective: Suitable Living Environment
Outcome: Availability/Accessibility

Goals and Measurements

Priority Need: CD - Public Services
Proposed Accomplishments (Quantity): 80
Performance Indicator: People (General)

Funding

HUD Formula Grant Funding Source: CDBG Amount: \$40,000

## **Project Summary**

This continuing program assists adults, children and youth (ages 5-19) currently residing within the Carmelitos public housing development. The youth receive homework, literacy and math tutoring. The adult residents services focus on providing job training, job search, resume development and interviewing skills.

## Service Area

 Region
 Type
 Population
 Low/Mod Pop

 5717.04 Long Beach
 Census Tract
 4,600
 3,540

Grand Total: 4,600 3,540 76.96 % Low/Mod

## Identification

Project No.: 601764-18 Jurisdiction: 4th District

Project Title: Fourth District Handyworker Program - EHD

Operating Agency: Economic and Housing Development Division

Subrecipient Type: Division of CDC

Eligibility

Activity Code: 14A Rehabilitation: Single-Unit Residential

**Eligibility Citation:** 570.202

National Objective: LMH Low/Mod Housing

**Natl. Obj. Citation** 570.208(a)(3)

Performance Measurements

Objective: Decent Housing
Outcome: Affordability

Goals and Measurements

Priority Need: Housing

Proposed Accomplishments (Quantity): 19
Performance Indicator: Housing Units

Funding

HUD Formula Grant Funding Source: CDBG Amount: \$200,000

## **Project Summary**

The Handyworker program provides funding for minor home repairs to eligible low-and moderate-income households within the following Fourth Supervisorial District unincorporated areas: East La Miranda, Hacienda Heights, East Whittier, Whittier, Cerritos, Rowland Heights, South Whittier, and West Whittier/Los Nietos.

## Identification

Project No.: 601998-18 Jurisdiction: 4th District

Project Title: La Rambla Neighborhood Cleanup

Operating Agency: Clean San Pedro

Subrecipient Type: CBO

**Eligibility** 

Activity Code: 05V Neighborhood Cleanups

Eligibility Citation: 570.201(e)

National Objective: LMA Low/Mod Area

Natl. Obj. Citation 570.208(a)(1) (i)

Performance Measurements

Objective: Suitable Living Environment

Outcome: Sustainability

**Goals and Measurements** 

Priority Need: CD - Public Services
Proposed Accomplishments (Quantity): 1,815
Performance Indicator: People (General)

**Funding** 

HUD Formula Grant Funding Source: CDBG Amount: \$20,000

## **Project Summary**

This continuing project provides neighborhood cleanup activities in the unincorporated 4th District community of La Rambla including but not limited to weed abatement, graffiti removal, litter pick up, and large debris removal.

## Service Area

Region	<u>Type</u>	<u>Population</u>	Low/Mod Pop
Unincorporated - La Rambla	City/Community	1,815	930

Grand Total: 1,815 930 51.24 % Low/Mod

#### Identification

Project No.: 602005-18 Jurisdiction: 4th District
Project Title: Los Nietos/South Whittier After-School Programming

Operating Agency: Boys & Girls Club of Whittier

Subrecipient Type: CBO

**Eligibility** 

Activity Code: 05D Youth Services

Eligibility Citation: 570.201(e)

National Objective: LMC Low/Mod Limited Clientele

Natl. Obj. Citation 570.208(a)(2) (i)(B)

Performance Measurements

Objective: Suitable Living Environment
Outcome: Availability/Accessibility

Goals and Measurements

Priority Need: CD - Youth Programs
Proposed Accomplishments (Quantity): 200
Performance Indicator: People (General)

**Funding** 

HUD Formula Grant Funding Source: CDBG Amount: \$40,000

## **Project Summary**

This new project provides after-school programming for youth (ages 10-13) at various schools in the unincorporated 4th district communities of Los Nietos and South Whittier.

## Service Area

Region	<u>Type</u>	<u>Population</u>	Low/Mod Pop	
Unincorporated - South Whittier	City/Community	53,277	26,943	
Unincorporated - West Whittier/Los Nietos	City/Community	22,274	12,132	
Grand Total:		75,551	39,075	51.72 % Low/Mod

#### Identification

Project No.: F96409-18 Jurisdiction: 4th District

Project Title: Amigo Park Recreation Program

Operating Agency: Department of Parks and Recreation

Subrecipient Type: L.A. County Dept.

Eligibility

Activity Code: 05 Public Services (General)

**Eligibility Citation:** 570.201(e)

National Objective: LMC Low/Mod Limited Clientele

Natl. Obj. Citation 570.208(a)(2) (i)(B)

Performance Measurements

Objective: Suitable Living Environment
Outcome: Availability/Accessibility

Goals and Measurements

Priority Need: CD - Public Services
Proposed Accomplishments (Quantity): 110
Performance Indicator: People (General)

Funding

HUD Formula Grant Funding Source: CDBG Amount: \$23,000

## **Project Summary**

This continuing program provides recreational and educational summer camp, youth sports clinic, toy loan program, arts and crafts, and a tiny tots and teen program. The program includes special events, vocational and environmental activities, and field trips.

#### Location

Name: Amigo Park

Address: 5700 S. Juarez Ave.

City: Whittier ZIP: 90606

## Service Area

Grand Total:		27.842	15.610	56.07 % Low/Mod
Unincorporated - Whittier/Sunrise	City/Community	848	448	
Unincorporated - Whittier Narrows	City/Community	4,720	3,030	
Unincorporated - West Whittier/Los Nietos	City/Community	22,274	12,132	
Region	<u>Type</u>	<b>Population</b>	Low/Mod Pop	

## Identification

Project No.: F96410-18 Jurisdiction: 4th District

Project Title: Adventure Park Recreation Programs

Operating Agency: Department of Parks and Recreation

Subrecipient Type: L.A. County Dept.

Eligibility

Activity Code: 05 Public Services (General)

Eligibility Citation: 570.201(e)

National Objective: LMC Low/Mod Limited Clientele

Natl. Obj. Citation 570.208(a)(2) (i)(A)&(B)

Performance Measurements

Objective: Suitable Living Environment
Outcome: Availability/Accessibility

Goals and Measurements

Priority Need: CD - Public Services
Proposed Accomplishments (Quantity): 54
Performance Indicator: People (General)

Funding

HUD Formula Grant Funding Source: CDBG Amount: \$71,300

**Project Summary** 

This continuing program provides recreational and educational afterschool programming, summer day camp, youth sports clinics, exercise/fitness, gardening and arborist classes, tiny tots, teen and senior programs.

Location

Name: Adventure Park
Address: 10130 Gunn Ave.

City: Whittier ZIP: 90605

Service Area

RegionTypePopulationLow/Mod PopUnincorporated - South WhittierCity/Community53,27726,943

Grand Total: 53,277 26,943 50.57 % Low/Mod

## Identification

Project No.: F96415-18 Jurisdiction: 4th District

Project Title: Youth Activities League - Carolyn Rosas Park

Operating Agency: Sheriff's Dept., Los Angeles County

Subrecipient Type: L.A. County Dept.

**Eligibility** 

Activity Code: 05 Public Services (General)

Eligibility Citation: 570.201(e)

National Objective: LMC Low/Mod Limited Clientele

Natl. Obj. Citation 570.208(a)(2) (i)(B)

Performance Measurements

Objective: Suitable Living Environment
Outcome: Availability/Accessibility

Goals and Measurements

Priority Need: CD - Public Services
Proposed Accomplishments (Quantity): 65
Performance Indicator: People (General)

Funding

HUD Formula Grant Funding Source: CDBG Amount: \$50,000

## **Project Summary**

This continuing program provides children and youth in the unincorporated area of Rowland Heights with year-round recreational and tutoring programs in a safe and controlled environment at Carolyn Rosas Park through the Walnut Regional Station Youth Activities League.

#### Location

Name: Carolyn Rosas County Park

Address: 18500 Farjardo St

City: Rowland Heights ZIP: 91743

## Service Area

Region 4082.11 Unincorporated - Rowland Heights	<u>Type</u> Census Tract	Population 2,972	Low/Mod Pop 1,922
4082.11 Unincorporated - Rowland Heights	Census Tract	600	245
4082.12 Unincorporated - Rowland Heights	Census Tract	2,410	1,260
4086.26 Unincorporated - Rowland Heights	Census Tract	5,230	1,655
4086.27 Unincorporated - Rowland Heights	Census Tract	3,050	690
4087.03 Unincorporated - Rowland Heights	Census Tract	3,478	943
4087.04 Unincorporated - Rowland Heights	Census Tract	3,365	1,815
4087.05 Unincorporated - Rowland Heights	Census Tract	5,450	2,235
4087.06 Unincorporated - Rowland Heights	Census Tract	1,950	465
4087.22 Unincorporated - Rowland Heights	Census Tract	4,410	1,465
4087.23 Unincorporated - Rowland Heights	Census Tract	2,935	1,920

4087.24 Unincorporated - Rowland Heights Census Tract 5,335 4,240

Grand Total: 41,185 18,855 45.78 % Low/Mod

# 5th District

## Identification

Project No.:5KT14A-18Jurisdiction:5th DistrictProject Title:Single Family Rehabilitation Loan Program/Single-Unit/District 5

Operating Agency: Economic and Housing Development Division

Subrecipient Type: Division of CDC

Eligibility

Activity Code: 14A Rehabilitation: Single-Unit Residential

**Eligibility Citation:** 570.202

National Objective: LMH Low/Mod Housing

**Natl. Obj. Citation** 570.208(a)(3)

Performance Measurements

Objective: Decent Housing
Outcome: Affordability

Goals and Measurements

Priority Need: Housing

Proposed Accomplishments (Quantity): 18
Performance Indicator: Housing Units

Funding

HUD Formula Grant Funding Source: CDBG Amount: \$771,516

## **Project Summary**

This continuing activity provides loans to income-eligible homeowners of owner occupied single-family residential units located within the unincorporated areas of the Fifth Supervisorial District for small scale safety related repairs including, but not limited to, roofing, electrical, plumbing, lead-based paint hazard measures, and accessibility modifications.

#### Identification

Project No.: 600475-18 Jurisdiction: 5th District

Project Title: Loma Alta Park Recreation Programs

Operating Agency: Department of Parks and Recreation

Subrecipient Type: L.A. County Dept.

Eligibility

Activity Code: 05 Public Services (General)

Eligibility Citation: 570.201(e)

National Objective: LMC Low/Mod Limited Clientele

**Natl. Obj. Citation** 570.208(a)(2) (i)(B)

Performance Measurements

Objective: Suitable Living Environment
Outcome: Availability/Accessibility

Goals and Measurements

Priority Need: CD - Youth Programs
Proposed Accomplishments (Quantity): 120
Performance Indicator: People (General)

Funding

HUD Formula Grant Funding Source: CDBG Amount: \$37,340

**Project Summary** 

The continuing educational and recreational CDBG programs offered at Loma Alta Park are designed to meet the needs of predominantly low-to-moderate income families, from the targeted unincorporated areas of the County of Los Angeles's Fifth Supervisorial District.

Location

Name: Loma Alta Park
Address: 3330 N Lincoln Ave

City: Altadena ZIP: 91001

Service Area

RegionTypePopulationLow/Mod PopUnincorporated - AltadenaCity/Community42,96914,918

Grand Total: 42,969 14,918 34.72 % Low/Mod

## Identification

Project No.: 600482-18 Jurisdiction: 5th District

Project Title: Pamela Park Recreation Programs

Operating Agency: Department of Parks and Recreation

Subrecipient Type: L.A. County Dept.

**Eligibility** 

Activity Code: 05 Public Services (General)

Eligibility Citation: 570.201(e)

National Objective: LMC Low/Mod Limited Clientele

Natl. Obj. Citation 570.208(a)(2) (i)(B)

Performance Measurements

Objective: Suitable Living Environment
Outcome: Availability/Accessibility

Goals and Measurements

Priority Need: CD - Public Services
Proposed Accomplishments (Quantity): 110
Performance Indicator: People (General)

**Funding** 

HUD Formula Grant Funding Source: CDBG Amount: \$31,820

## **Project Summary**

The continuing educational and recreational CDBG programs offered at Pamela Park is designed to meet the needs of low-to-moderate income families, from the targeted unincorporated areas of the County of Los Angeles's Fifth Supervisorial District. Various athletic, educational, and cultural/performing arts programs, as well as special events, are offered and are designed to foster healthy child development, strengthen family relationships, and empower communities.

#### Location

Name: Pamela Park
Address: 2236 Goodall Ave

City: Duarte ZIP: 91010

#### Identification

Project No.: 600483-18 Jurisdiction: 5th District

Project Title: Pearblossom Park Recreation Programs

Operating Agency: Department of Parks and Recreation

Subrecipient Type: L.A. County Dept.

Eligibility

Activity Code: 05L Child Care Services

Eligibility Citation: 570.201(e)

National Objective: LMC Low/Mod Limited Clientele

**Natl. Obj. Citation** 570.208(a)(2) (i)(B)

Performance Measurements

Objective: Suitable Living Environment
Outcome: Availability/Accessibility

Goals and Measurements

Priority Need: CD - Youth Programs
Proposed Accomplishments (Quantity): 80
Performance Indicator: People (General)

**Funding** 

HUD Formula Grant Funding Source: CDBG Amount: \$38,529

## **Project Summary**

The continuing recreational and educational CDBG programs offered at Pearblossom Park are designed to meet the needs of predominantly low-to-moderate income families, from the targeted unincorporated areas of the County of Los Angeles Fifth Supervisorial District.

#### Location

Name: Pearblossom Park
Address: 33922 N 121st St E

City: Pearblossom ZIP: 93553

Service Area

Grand Total:		24,033	16,192	67.37 % Low/Mod
Unincorporated - Pearblossom	City/Community	6,886	4,483	
Unincorporated - Llano	City/Community	3,860	1,825	
Unincorporated - Lake Los Angeles	City/Community	13,287	9,884	
Region	<u>Type</u>	<u>Population</u>	Low/Mod Pop	

## Identification

Project No.: 600819-18 Jurisdiction: 5th District

Project Title: Healthy Homes

Operating Agency: Antelope Valley Partners for Health

Subrecipient Type: CBO

**Eligibility** 

Activity Code: 05M Health Services

Eligibility Citation: 570.201(e)

National Objective: LMC Low/Mod Limited Clientele

Natl. Obj. Citation 570.208(a)(2) (i)(B)

## Performance Measurements

Objective: Suitable Living Environment
Outcome: Availability/Accessibility

## Goals and Measurements

Priority Need: CD - Public Services
Proposed Accomplishments (Quantity): 8
Performance Indicator: People (General)

Funding

HUD Formula Grant Funding Source: CDBG Amount: \$23,840

## **Project Summary**

This continuing program provides education sessions to at-risk adults, pregnant or recently delivered a child, to assist with gaining the parenting and life skills needed to create and sustain healthy homes where children can thrive.

## Service Area

Region	<u>Type</u>	<u>Population</u>	Low/Mod Pop	
9108.11 Unincorporated - Angeles National Forest	Census Tract	215	85	
9303.01 Unincorporated - Angeles National Forest	Census Tract	540	175	
Unincorporated - Del Sur	City/Community	3,594	1,334	
Unincorporated - Hi Vista	City/Community	990	680	
Unincorporated - Lake Hughes	City/Community	1,535	550	
Unincorporated - Lake Los Angeles	City/Community	13,287	9,884	
Unincorporated - Leona Valley	City/Community	4,763	1,494	
Unincorporated - Littlerock	City/Community	4,757	2,409	
Unincorporated - Llano	City/Community	3,860	1,825	
Unincorporated - North Lancaster	City/Community	1,470	725	
Unincorporated - Pearblossom	City/Community	6,886	4,483	
Unincorporated - Quartz Hill	City/Community	27,065	11,409	
Unincorporated - South Antelope Valley	City/Community	7,258	4,200	
Grand Total:		76,220	39,253	51.50 % Low/Mod

#### Identification

Project No.: 601063-18 Jurisdiction: 5th District

Project Title: Bright Futures Scholars Program

Operating Agency: Quality of Life Center

Subrecipient Type: CBO

**Eligibility** 

Activity Code: 05D Youth Services

Eligibility Citation: 570.201(e)

National Objective: LMC Low/Mod Limited Clientele

Natl. Obj. Citation 570.208(a)(2) (i)(B)

Performance Measurements

Objective: Suitable Living Environment
Outcome: Availability/Accessibility

**Goals and Measurements** 

Priority Need: CD - Youth Programs
Proposed Accomplishments (Quantity): 62
Performance Indicator: People (General)

**Funding** 

**HUD Formula Grant Funding Source:** CDBG **Amount:** \$65,315

## **Project Summary**

This continuing program provides after-school mentoring services in academic and personal development for junior high and high school students, primarily from schools in the Altadena area.

## Service Area

Region 4600.00 Unincorporated - East Pasadena	Type Census Tract	Population 1,037	Low/Mod Pop 242	
4631.01 Unincorporated - East Pasadena	Census Tract	2,120	845	
4631.02 Unincorporated - East Pasadena	Census Tract	2,860	865	
4633.00 Unincorporated - San Pasqual	Census Tract	2,050	595	
4800.02 Unincorporated - North East San Gabriel	Census Tract	2,872	520	
4800.11 Unincorporated - North East San Gabriel	Census Tract	5,720	2,990	
4800.12 Unincorporated - North East San Gabriel	Census Tract	2,723	1,258	
4801.02 Unincorporated - North East San Gabriel	Census Tract	1,835	640	
4812.02 Unincorporated - North East San Gabriel	Census Tract	2,318	1,010	
Unincorporated - Altadena	City/Community	42,969	14,918	
Grand Total:		66,504	23,883	35.91 % Low/Mod

## Identification

Project No.: 601468-18 Jurisdiction: 5th District

Project Title: West Altadena/Disposition

Operating Agency: Economic and Housing Development Division

Subrecipient Type: Division of CDC

Eligibility

Activity Code: 02 Disposition

Eligibility Citation: 570.201(b)

National Objective: SBA Slum/Blight Area

Natl. Obj. Citation 570.208(b)(1) (i)(ii)(iii

Performance Measurements

**Objective:** Creating Economic Opportunity

Outcome: Sustainability

Goals and Measurements

Priority Need: CD - Economic

Development

Proposed Accomplishments (Quantity): 5

Performance Indicator: Businesses

**Funding** 

HUD Formula Grant Funding Source: CDBG Amount: \$50,000

## **Project Summary**

This continuing activity provides funding for the cost of disposing CDC-owned properties located in the unincorporated West Altadena area of the Fifth Supervisorial District, as well as, the temporary property management of Community Development Commission-owned properties, which were acquired with CDBG funds to eliminate slum and blighted conditions.

## Identification

Project No.: 601681-18 Jurisdiction: 5th District

Project Title: Handyworker Program

Operating Agency: Antelope Valley Partners for Health

Subrecipient Type: CBO

**Eligibility** 

Activity Code: 14A Rehabilitation: Single-Unit Residential

Eligibility Citation: 570.202

National Objective: LMH Low/Mod Housing

**Natl. Obj. Citation** 570.208(a)(3)

Performance Measurements

Objective:Decent HousingOutcome:Affordability

**Goals and Measurements** 

Priority Need: Housing

Proposed Accomplishments (Quantity): 35
Performance Indicator: Housing Units

**Funding** 

HUD Formula Grant Funding Source: CDBG Amount: \$170,000

## **Project Summary**

This continuing program provides for minor home repairs and addresses minor code deficiencies.

#### Service Area

Region		Population	Low/Mod Pop	
9108.11 Unincorporated - Angeles National Forest	Census Tract	215	85	
9303.01 Unincorporated - Angeles National Forest	Census Tract	540	175	
Unincorporated - Del Sur	City/Community	3,594	1,334	
Unincorporated - Hi Vista	City/Community	990	680	
Unincorporated - Lake Hughes	City/Community	1,535	550	
Unincorporated - Lake Los Angeles	City/Community	13,287	9,884	
Unincorporated - Leona Valley	City/Community	4,763	1,494	
Unincorporated - Littlerock	City/Community	4,757	2,409	
Unincorporated - Llano	City/Community	3,860	1,825	
Unincorporated - North Lancaster	City/Community	1,470	725	
Unincorporated - Pearblossom	City/Community	6,886	4,483	
Unincorporated - Quartz Hill	City/Community	27,065	11,409	
Unincorporated - South Antelope Valley	City/Community	7,258	4,200	
Grand Total:		76,220	39,253	51.50 % Low/Mod

## Identification

Project No.: 601760-18 Jurisdiction: 5th District

Project Title: Handyworker Program - EHD

Operating Agency: Economic and Housing Development Division

Subrecipient Type: Division of CDC

Eligibility

Activity Code: 14A Rehabilitation: Single-Unit Residential

**Eligibility Citation:** 570.202

National Objective: LMH Low/Mod Housing

**Natl. Obj. Citation** 570.208(a)(3)

Performance Measurements

Objective: Decent Housing
Outcome: Affordability

Goals and Measurements

Priority Need: Housing

Proposed Accomplishments (Quantity): 32 Performance Indicator: Housing Units

**Funding** 

HUD Formula Grant Funding Source: CDBG Amount: \$325,000

## **Project Summary**

This program provides funding for minor home repairs to eligible low- and moderate-income households within various unincorporated communities of the Fifth Supervisorial District, The program will provide grants (not to exceed \$6,000 per household) for minor home repairs services to eligible single-family and mobile homes.

#### Identification

Project No.: 601999-18 Jurisdiction: 5th District

Project Title: Quartz Hill Site Improvements

Operating Agency: Housing Authority of the County of Los Angeles - HMD

Subrecipient Type: Division of CDC

Eligibility

Activity Code: 14C Public Housing Modernization

Eligibility Citation: 570.202

National Objective: LMH Low/Mod Housing

**Natl. Obj. Citation** 570.208(a)(3)

Performance Measurements

Objective: Decent Housing
Outcome: Affordability

Goals and Measurements

Priority Need: Housing

Proposed Accomplishments (Quantity): 40
Performance Indicator: Housing Units

**Funding** 

HUD Formula Grant Funding Source: CDBG Amount: \$250,000

## **Project Summary**

This new project provides for exterior property improvements to include: exterior painting, fascia repair, wood replacement, and parking lot resurfacing at the Quartz Hill Family Housing Developments.

Location

Name: Quartz Hills I

Address: 5028 W. Avenue L-12

City: Quartz Hill ZIP: 93536

Service Area

Region Type Population Low/Mod Pop

9011.01 BG 2 Unincorporated - Quartz Hill Block Groups 2,350 1,715

Grand Total: 2,350 1,715 72.98 % Low/Mod

## Identification

Project No.: 602000-18 Jurisdiction: 5th District

Project Title: Quartz Hill Security Cameras

Operating Agency: Housing Authority of the County of Los Angeles - HMD

Subrecipient Type: Division of CDC

Eligibility

Activity Code: 14C Public Housing Modernization

**Eligibility Citation:** 570.202

National Objective: LMH Low/Mod Housing

**Natl. Obj. Citation** 570.208(a)(3)

Performance Measurements

Objective: Decent Housing
Outcome: Affordability

Goals and Measurements

Priority Need: Housing

Proposed Accomplishments (Quantity): 40
Performance Indicator: Housing Units

**Funding** 

HUD Formula Grant Funding Source: CDBG Amount: \$150,000

**Project Summary** 

This new project provides for the installation of security cameras, electrical, wiring, and associated work at the Quartz Hill I & II Family Housing Developments.

Location

Name: Quartz Hills I

Address: 5028 W. Avenue L-12

City: Quartz Hill ZIP: 93536

Service Area

RegionTypePopulationLow/Mod Pop9011.01 BG 2 Unincorporated - Quartz HillBlock Groups2,3501,715

Grand Total: 2,350 1,715 72.98 % Low/Mod

#### Identification

Project No.: 602001-18 Jurisdiction: 5th District

Project Title: Lancaster Homes Re-pipe and Plumbing

Operating Agency: Housing Authority of the County of Los Angeles - HMD

Subrecipient Type: Division of CDC

Eligibility

Activity Code: 14C Public Housing Modernization

Eligibility Citation: 570.202

National Objective: LMH Low/Mod Housing

**Natl. Obj. Citation** 570.208(a)(3)

Performance Measurements

Objective: Decent Housing
Outcome: Affordability

Goals and Measurements

Priority Need: Housing

Proposed Accomplishments (Quantity): 120
Performance Indicator: Housing Units

**Funding** 

HUD Formula Grant Funding Source: CDBG Amount: \$300,000

**Project Summary** 

This new project provides for the replacement of plumbing lines and re-piping for all 120 units at the Lancaster Homes Senior Housing Development.

Location

Name: Lancaster Homes Senior Housing Development

Address: 711 W. Jackman Street

City: Lancaster ZIP: 93534

Service Area

 Region
 Type
 Population
 Low/Mod Pop

 9006.02 BG 2 Lancaster
 Block Groups
 1,995
 1,580

Grand Total: 1,995 1,580 79.20 % Low/Mod

#### Identification

Project No.: E96508-18 Jurisdiction: 5th District

Project Title: Samuel Dixon Family Health Center

Operating Agency: Samuel Dixon Family Health Center, Inc.

Subrecipient Type: CBO

**Eligibility** 

Activity Code: 05M Health Services

Eligibility Citation: 570.201(e)

National Objective: LMC Low/Mod Limited Clientele

Natl. Obj. Citation 570.208(a)(2) (i)(B)

Performance Measurements

Objective: Suitable Living Environment
Outcome: Availability/Accessibility

Goals and Measurements

Priority Need: CD - Public Services
Proposed Accomplishments (Quantity): 150
Performance Indicator: People (General)

**Funding** 

HUD Formula Grant Funding Source: CDBG Amount: \$28,702

## **Project Summary**

This continuing project assists low- and moderate-income persons in the unincorporated areas of the northwest region of the Fifth Supervisorial District by providing primary medical services, quality outpatient care, immunizations, pediatrics, women's health, physical examinations, family planning, laboratory services, and specialty referrals.

### Service Area

Region	<u>Type</u>	<u>Population</u>	Low/Mod Pop
9200.13 Unincorporated - Canyon Country	Census Tract	1,158	110
9200.15 Unincorporated - Agua Dulce	Census Tract	1,518	105
9200.20 Unincorporated - Agua Dulce	Census Tract	1,940	408
9200.26 Unincorporated - Agua Dulce	Census Tract	175	40
9200.28 Unincorporated - Canyon Country	Census Tract	2,400	762
9200.32 Unincorporated - Canyon Country	Census Tract	1,378	192
9200.33 Unincorporated - Canyon Country	Census Tract	460	235
9200.34 Unincorporated - Canyon Country	Census Tract	1,685	615
9200.40 Unincorporated - Canyon Country	Census Tract	1,340	418
9200.43 Unincorporated - Newhall (Placerita Canyon)	Census Tract	2,422	368
9201.02 Unincorporated - Castaic/Lake Hughes	Census Tract	5,445	2,400
9201.04 Unincorporated - Castaic	Census Tract	2,790	905
9201.06 Unincorporated - Val Verde	Census Tract	3,215	1,765

Grand	l Total:		69,460	17,643	25.40 % Low/Mod
9203.3	39 Unincorporated - Stevenson Ranch	Census Tract	5,710	675	
9203.3	38 Unincorporated - Stevenson Ranch	Census Tract	5,800	945	
9203.2	26 Unincorporated - Stevenson Ranch	Census Tract	4,632	1,645	
9203.2	26 Unincorporated - Stevenson Ranch	Census Tract	4,632	1,645	
9203.1	12 Unincorporated - Newhall	Census Tract	1,290	720	
9203.0	03 Unincorporated - Chatsworth	Census Tract	1,160	240	
9201.1	19 Unincorporated - Castaic	Census Tract	2,060	365	
9201.1	18 Unincorporated - Castaic	Census Tract	5,795	790	
9201.1	16 Unincorporated - Castaic	Census Tract	4,890	815	
9201.1	14 Unincorporated - Valencia	Census Tract	2,818	648	
9201.0	09 Unincorporated - Valencia	Census Tract	1,842	420	
9201.0	08 Unincorporated - Valencia	Census Tract	1,400	252	
9201.0	07 Unincorporated - Valencia	Census Tract	1,505	160	

#### Identification

Project No.: E99520-18 Jurisdiction: 5th District

Project Title: After-School Program
Operating Agency: City of San Gabriel
Subrecipient Type: Participating City

Eligibility

Activity Code: 05L Child Care Services

Eligibility Citation: 570.201(e)

National Objective: LMC Low/Mod Limited Clientele

Natl. Obj. Citation 570.208(a)(2) (i)(B)

Performance Measurements

Objective: Suitable Living Environment
Outcome: Availability/Accessibility

Goals and Measurements

Priority Need: CD - Youth Programs
Proposed Accomplishments (Quantity): 52
Performance Indicator: People (General)

**Funding** 

HUD Formula Grant Funding Source: CDBG Amount: \$20,630

## **Project Summary**

This continuing program provides supervised recreational activities for children and youth ages 5-14 years old from the surrounding Los Angeles County unincorporated area and the City of San Gabriel during after school hours and over the summer breaks at Jefferson Middle and Roosevelt Elementary school locations.

## Location

Name: San Gabriel City Hall
Address: 425 S Mission Dr

City: San Gabriel ZIP: 91778

#### Service Area

Region	<u>Type</u>	<u>Population</u>	Low/Mod Pop	
4812.02 BG 1 Unincorporated - North East San Gabriel	Block Groups	1,065	450	
4812.02 BG 2 Unincorporated - North East San Gabriel	Block Groups	715	418	
4812.02 BG 3 Unincorporated - North East San Gabriel	Block Groups	538	142	
San Gabriel	City/Community	42,325	20,895	
Grand Total:		44,643	21,905	49.07 % Low/Mod

#### Identification

Project No.: L96509-18 Jurisdiction: 5th District

**Project Title:** Handyworker Program

Operating Agency: Santa Clarita Valley Committee on Aging Corp.

Subrecipient Type: CBO

**Eligibility** 

Activity Code: 14A Rehabilitation: Single-Unit Residential

Eligibility Citation: 570.202

National Objective: LMH Low/Mod Housing

**Natl. Obj. Citation** 570.208(a)(3)

Performance Measurements

Objective: Decent Housing
Outcome: Affordability

**Goals and Measurements** 

Priority Need: Housing

Proposed Accomplishments (Quantity): 12 Performance Indicator: Housing Units

**Funding** 

**HUD Formula Grant Funding Source:** CDBG **Amount:** \$75,000


## **Project Summary**

This continuing project provides minor home repairs to eligible low- and moderate-income households in the unincorporated areas of the Fifth Supervisorial District within the Santa Clarita Valley.

## Service Area

Region Unincorporated - Acton	<u>Type</u> City/Community	Population 5,763	Low/Mod Pop 1,697	
Unincorporated - Agua Dulce	City/Community	9,674	2,336	
Unincorporated - Canyon Country	City/Community	11,243	3,032	
Unincorporated - Castaic	City/Community	15,535	2,875	
Unincorporated - Castaic/Lake Hughes	City/Community	5,445	2,400	
Unincorporated - Newhall	City/Community	1,290	720	
Unincorporated - Newhall (Placerita Canyon)	City/Community	2,422	368	
Unincorporated - Stevenson Ranch	City/Community	16,934	3,443	
Unincorporated - Val Verde	City/Community	3,215	1,765	
Unincorporated - Valencia	City/Community	7,565	1,480	
Grand Total:		79,086	20,116	25.44 % Low/Mod

## Cities



# **Agoura Hills**

#### Identification

**Project No.:** 601821-18 **Jurisdiction:** Agoura Hills

Project Title: Senior Social Services Program

Operating Agency: City of Agoura Hills Subrecipient Type: Participating City

Eligibility

Activity Code: 05A Senior Services

Eligibility Citation: 570.201(e)

National Objective: LMC Low/Mod Limited Clientele

**Natl. Obj. Citation** 570.208(a)(2) (i)(A)

Performance Measurements

Objective: Suitable Living Environment
Outcome: Availability/Accessibility

Goals and Measurements

Priority Need: CD - Senior Programs
Proposed Accomplishments (Quantity): 90
Performance Indicator: People (General)

**Funding** 

HUD Formula Grant Funding Source: CDBG Amount: \$9,465

### **Project Summary**

This continuing program allows the City's Community Services Department to provide senior social service programs through Senior Concern Advocates to assist seniors with a variety of topics including Medicare, Social Security, housing, and insurance. It also provides support groups for care-giving spouses, care management programs that provide counseling assistance for senior care givers, and legal and financial services.

Location

Name: Agoura Hills Senior Center

Address: 29900 Ladyface Ct

City: Agoura Hills ZIP: 91301

Service Area

RegionTypePopulationLow/Mod PopAgoura HillsCity/Community19,6883,991

Grand Total: 19,688 3,991 20.27 % Low/Mod

#### Identification

Project No.: 601972-18 Jurisdiction: Agoura Hills
Project Title: ADA Improvements at Sumak Park and Chumash Park Restrooms

Operating Agency: City of Agoura Hills Subrecipient Type: Participating City

Eligibility

Activity Code: 03F Parks, Recreational Facilities

Eligibility Citation: 570.201(c)

National Objective: LMC Low/Mod Limited Clientele

**Natl. Obj. Citation** 570.208(a)(2) (i)(A)

Performance Measurements

Objective: Suitable Living Environment
Outcome: Availability/Accessibility

Goals and Measurements

Priority Need: Special Needs/Non-

Homeless

Proposed Accomplishments (Quantity): 2
Performance Indicator: Public Facilities

**Funding** 

**HUD Formula Grant Funding Source:** CDBG **Amount:** \$120,975

**Project Summary** 

This new project will remove architectural and material barriers at Sumac Park and Chumash Park restrooms and sidewalks to improve accessibility and create clear paths of travel that will benefit elderly and severely disabled residents of the City of Agoura Hills.

Location

Name: Sumac Park

Address: 6000 Calmfield Avenue

City: Agoura Hills ZIP: 91301

Service Area

RegionTypePopulationLow/Mod PopAgoura HillsCity/Community19,6883,991

Grand Total: 19,688 3,991 20.27 % Low/Mod

# Arcadia

#### Identification

Project No.: 600794-18 Jurisdiction: Arcadia

**Project Title:** Congregate Meals Program

Operating Agency: City of Arcadia
Subrecipient Type: Participating City

Eligibility

Activity Code: 05A Senior Services

Eligibility Citation: 570.201(e)

National Objective: LMC Low/Mod Limited Clientele

Natl. Obj. Citation 570.208(a)(2) (i)(A)

Performance Measurements

Objective: Suitable Living Environment
Outcome: Availability/Accessibility

Goals and Measurements

Priority Need: CD - Senior Programs
Proposed Accomplishments (Quantity): 350
Performance Indicator: People (General)

**Funding** 

HUD Formula Grant Funding Source: CDBG Amount: \$24,640

**Project Summary** 

This continuing program is administered by the City's Recreation Department staff and provides income-qualified senior residents, 55 years of age or older, with nutritious meals for lunch Monday through Friday at the Arcadia Community Center.

Location

Name: Arcadia Recreation Center

Address: 375 Campus Dr

City: Arcadia ZIP: 91007

Service Area

 Region
 Type
 Population
 Low/Mod Pop

 Arcadia
 City/Community
 52,375
 13,815

Grand Total: 52,375 13,815 26.38 % Low/Mod

#### Identification

Project No.: D96618-18 Jurisdiction: Arcadia

Project Title: Rehabilitation: Single-Unit Residential

Operating Agency: City of Arcadia
Subrecipient Type: Participating City

Eligibility

Activity Code: 14A Rehabilitation: Single-Unit Residential

**Eligibility Citation:** 570.202

National Objective: LMH Low/Mod Housing

**Natl. Obj. Citation** 570.208(a)(3)

Performance Measurements

Objective: Decent Housing
Outcome: Affordability

Goals and Measurements

Priority Need: Housing

Proposed Accomplishments (Quantity): 13
Performance Indicator: Housing Units

**Funding** 

HUD Formula Grant Funding Source: CDBG Amount: \$235,836

## **Project Summary**

This continuing program provides grants to income-qualified homeowners for home improvements including but not limited to correcting code violations, interior and exterior painting, roofing, siding, and the repair or replacements of items such as heating, plumbing, and electrical systems.

## Service Area

RegionTypePopulationLow/Mod PopArcadiaCity/Community52,37513,815

Grand Total: 52,375 13,815 26.38 % Low/Mod

#### Identification

Project No.: D96619-18 Jurisdiction: Arcadia
Project Title: Information and Referral Services for Senior Citizens

Operating Agency: City of Arcadia
Subrecipient Type: Participating City

**Eligibility** 

Activity Code: 05A Senior Services

Eligibility Citation: 570.201(e)

National Objective: LMC Low/Mod Limited Clientele

**Natl. Obj. Citation** 570.208(a)(2) (i)(A)

Performance Measurements

Objective: Suitable Living Environment
Outcome: Availability/Accessibility

Goals and Measurements

Priority Need: CD - Senior Programs
Proposed Accomplishments (Quantity): 900
Performance Indicator: People (General)

**Funding** 

HUD Formula Grant Funding Source: CDBG Amount: \$20,507

## **Project Summary**

This continuing program provides senior citizens, 55 years of age or older, with essential assistance and information on services such as government benefits assistance (Medicare, social security, income tax, medical, SSI), housing, transportation, legal assistance, in-home services, health services and educational opportunities.

Location

Name: Arcadia Recreation Center

Address: 375 Campus Dr

City: Arcadia ZIP: 91007

Service Area

 Region
 Type
 Population
 Low/Mod Pop

 Arcadia
 City/Community
 52,375
 13,815

Grand Total: 52,375 13,815 26.38 % Low/Mod

# Azusa

#### Identification

Project No.: 601168-18 Jurisdiction: Azusa

Project Title: Single Family Housing Rehabilitation

Operating Agency: City of Azusa
Subrecipient Type: Participating City

Eligibility

Activity Code: 14A Rehabilitation: Single-Unit Residential

Eligibility Citation: 570.202

National Objective: LMH Low/Mod Housing

**Natl. Obj. Citation** 570.208(a)(3)

Performance Measurements

Objective: Decent Housing
Outcome: Affordability

Goals and Measurements

Priority Need: Housing

Proposed Accomplishments (Quantity): 14
Performance Indicator: Housing Units

**Funding** 

HUD Formula Grant Funding Source: CDBG Amount: \$185,000

### **Project Summary**

This continuing program provides funding for minor home-rehabilitation grants up to a maximum of \$12,000 to income eligible low- and moderate-income residents of Azusa to improve housing stock or to correct residential code violations. This program is operated in conjunction with the City's Residential Code Enforcement Program.

Location

Name: Azusa City Hall
Address: 213 E. Foothill Blvd.

City: Azusa ZIP: 91702

Service Area

 Region
 Type
 Population
 Low/Mod Pop

 Azusa
 City/Community
 43,284
 25,334

Grand Total: 43,284 25,334 58.53 % Low/Mod

#### Identification

Project No.: 601860-18 Jurisdiction: Azusa

Project Title: Code Enforcement Program

Operating Agency: City of Azusa
Subrecipient Type: Participating City

Eligibility

Activity Code: 15 Code Enforcement

Eligibility Citation: 570.202(c)

National Objective: LMA Low/Mod Area

Natl. Obj. Citation 570.208(a)(1) (i)

Performance Measurements

Objective: Suitable Living Environment

Outcome: Sustainability

Goals and Measurements

Priority Need: Housing

Proposed Accomplishments (Quantity): 31,858
Performance Indicator: People (General)

**Funding** 

HUD Formula Grant Funding Source: CDBG Amount: \$113,312

### **Project Summary**

This continuing Code Enforcement Program aids in arresting the decline of identified low- and moderate-income residential areas within the City of Azusa. This program is operated in tandem with the City's CDBG-funded Single Family Housing Rehabilitation program and the locally funded Graffiti-Free Azusa Program.

#### Location

Name: Azusa City Hall
Address: 213 E. Foothill Blvd.

**City:** Azusa **ZIP:** 91702

#### Service Area

Region	<u>Type</u>	<u>Population</u>	Low/Mod Pop
4006.02 Azusa	Census Tract	4,285	2,255
4006.04 BG 2 Azusa	Block Groups	640	463
4040.00 BG 4 Azusa	Block Groups	842	465
4041.00 Azusa	Census Tract	2,192	1,298
4042.01 Azusa	Census Tract	3,290	2,603
4042.02 Azusa	Census Tract	1,607	1,088
4043.01 Azusa	Census Tract	5,075	4,190
4043.02 Azusa	Census Tract	2,225	1,565
4044.01 Azusa	Census Tract	3,960	2,065
4044.02 BG 2 Azusa	Block Groups	810	495
4044.02 BG 3 Azusa	Block Groups	1,475	860

Grand Total:		31,858	21,138	66.35 % Low/Mod
4045.04 Azusa	Census Tract	2,477	1,923	
4045.03 Azusa	Census Tract	1,662	1,090	
4045.01 Azusa	Census Tract	1,318	778	

#### Identification

Project No.: 601965-18 Jurisdiction: Azusa
Project Title: Sidewalk and ADA Improvements - FY 2018-2019

Operating Agency: City of Azusa
Subrecipient Type: Participating City

Eligibility

Activity Code: 03L Sidewalks

Eligibility Citation: 570.201(c)

National Objective: LMC Low/Mod Limited Clientele

**Natl. Obj. Citation** 570.208(a)(2) (ii)(A)

Performance Measurements

Objective: Suitable Living Environment
Outcome: Availability/Accessibility

Goals and Measurements

Priority Need: Special Needs/Non-

Homeless

Proposed Accomplishments (Quantity): 3,255 Performance Indicator: People (General)

**Funding** 

HUD Formula Grant Funding Source: CDBG Amount: \$92,736

**Project Summary** 

This new project provides funding for the removal of material barriers resulting from uneven or damaged sidewalks with gaps, cracks, root damage, or other tripping hazards, to provide an accessible, unobstructed path of travel for severely disabled adults and elderly persons.

Location

Name: Azusa City Hall
Address: 213 E. Foothill Blvd.

City: Azusa ZIP: 91702

Service Area

 Region
 Type
 Population
 Low/Mod Pop

 4044.01 BG 1 Azusa
 Block Groups
 1,030
 645

Grand Total: 1,030 645 62.62 % Low/Mod

#### Identification

Project No.: D00032-18 Jurisdiction: Azusa

Project Title: Homework House
Operating Agency: City of Azusa
Subrecipient Type: Participating City

**Eligibility** 

Activity Code: 05 Public Services (General)

**Eligibility Citation:** 570.201(e)

National Objective: LMC Low/Mod Limited Clientele

Natl. Obj. Citation 570.208(a)(2) (i)(B)

Performance Measurements

Objective: Suitable Living Environment
Outcome: Availability/Accessibility

Goals and Measurements

Priority Need: CD - Youth Programs
Proposed Accomplishments (Quantity): 190
Performance Indicator: People (General)

**Funding** 

HUD Formula Grant Funding Source: CDBG Amount: \$10,000

**Project Summary** 

This continuing project provides tutoring, enrichment activities, and motivational support to youths of low- and moderate-income households from preschool through high school age in the City of Azusa.

Location

Name: Homework House
Address: 777 E. Alosta Ave.

**City:** Azusa **ZIP:** 91702

Service Area

RegionTypePopulationLow/Mod PopAzusaCity/Community43,28425,334

Grand Total: 43,284 25,334 58.53 % Low/Mod

#### Identification

Project No.: D96034-18 Jurisdiction: Azusa

Project Title: Senior Referral and Case Management

Operating Agency: City of Azusa
Subrecipient Type: Participating City

Eligibility

Activity Code: 05A Senior Services

Eligibility Citation: 570.201(e)

National Objective: LMC Low/Mod Limited Clientele

**Natl. Obj. Citation** 570.208(a)(2) (i)(A)

Performance Measurements

Objective: Suitable Living Environment
Outcome: Availability/Accessibility

Goals and Measurements

Priority Need: CD - Senior Programs
Proposed Accomplishments (Quantity): 90
Performance Indicator: People (General)

**Funding** 

HUD Formula Grant Funding Source: CDBG Amount: \$10,000

**Project Summary** 

This continuing program provides referral and case management services to senior citizens, ages 55 years and older, residing in the City of Azusa. Services include bilingual information and assistance, comprehensive assessment, and care management.

Location

Name: Azusa Senior Center Address: 740 N. Dalton Ave

**City:** Azusa **ZIP:** 91702

Service Area

RegionTypePopulationLow/Mod PopAzusaCity/Community43,28425,334

Grand Total: 43,284 25,334 58.53 % Low/Mod

#### Identification

Project No.: D96037-18 Jurisdiction: Azusa

Project Title: After School Program
Operating Agency: City of Azusa
Subrecipient Type: Participating City

**Eligibility** 

Activity Code: 05L Child Care Services

Eligibility Citation: 570.201(e)

National Objective: LMC Low/Mod Limited Clientele

**Natl. Obj. Citation** 570.208(a)(2) (i)(B)

Performance Measurements

Objective: Suitable Living Environment
Outcome: Availability/Accessibility

Goals and Measurements

Priority Need: CD - Youth Programs
Proposed Accomplishments (Quantity): 270
Performance Indicator: People (General)

**Funding** 

HUD Formula Grant Funding Source: CDBG Amount: \$43,496

**Project Summary** 

This continuing program provides supervised after-school recreation programs at Powell, Murray, Dalton, Mountain View, Lee, and Gladstone Street Elementary Schools in the City of Azusa.

Location

Name: Azusa City Hall
Address: 213 E. Foothill Blvd.

**City:** Azusa **ZIP:** 91702

Service Area

RegionTypePopulationLow/Mod PopAzusaCity/Community43,28425,334

Grand Total: 43,284 25,334 58.53 % Low/Mod

# Bell

#### Identification

Project No.: 601870-18 Jurisdiction: Bell

Project Title: Graffiti Removal
Operating Agency: City of Bell
Subrecipient Type: Participating City

**Eligibility** 

Activity Code: 05I Crime Awareness/Prevention

**Eligibility Citation:** 570.201(e)

National Objective: LMA Low/Mod Area

Natl. Obj. Citation 570.208(a)(1) (i)

Performance Measurements

Objective: Suitable Living Environment

Outcome: Sustainability

Goals and Measurements

Priority Need: CD - Anti-Crime

Proposed Accomplishments (Quantity): 33,690
Performance Indicator: People (General)

Funding

**HUD Formula Grant Funding Source:** CDBG **Amount:** \$67,237

## **Project Summary**

This program provides funding to remove graffiti from public right-of-way areas and on private property where the graffiti is visible from the public right-of-ways. The graffiti removal program consists of covering graffiti with paint or "water-blasting" curbs, sidewalks, streets, walls, and trees.

## Service Area

Region Falls			Low/Mod Pop
5336.01 Bell	Census Tract	5,040	3,670
5336.02 BG 1 Bell	Block Groups	2,130	1,470
5336.02 BG 2 Bell	Block Groups	2,580	1,785
5336.02 BG 3 Bell	Block Groups	600	450
5336.03 BG 1 Bell	Block Groups	1,640	1,110
5336.03 BG 2 Bell	Block Groups	2,835	2,135
5336.03 BG 3 Bell	Block Groups	1,425	1,190
5337.03 BG 2 Bell	Block Groups	905	620
5338.03 BG 1 Bell	Block Groups	1,225	935
5338.03 BG 2 Bell	Block Groups	1,370	1,150
5338.03 BG 3 Bell	Block Groups	995	955
5338.03 BG 4 Bell	Block Groups	2,340	1,725
5338.04 BG 1 Bell	Block Groups	1,795	1,345
5338.04 BG 2 Bell	Block Groups	2,420	1,875

5338.05 BG 1 Bell	Block Groups	2,270	1,800	
5338.05 BG 2 Bell	Block Groups	820	685	
5338.05 BG 3 Bell	Block Groups	780	715	
5338.06 BG 1 Bell	Block Groups	1,630	1,428	
5338.06 BG 2 Bell	Block Groups	890	815	
Grand Total:		33,690	25,858	76.75 % Low/Mod

#### Identification

Project No.: 601981-18 Jurisdiction: Bell

Project Title: Commercial Rehabilitation Program

Operating Agency: City of Bell
Subrecipient Type: Participating City

**Eligibility** 

Activity Code: 14E Rehabilitation: Publicly or Privately-Owned Commercial/Industrial

Eligibility Citation: 570.202

National Objective: LMA Low/Mod Area

Natl. Obj. Citation 570.208(a)(1) (i)

Performance Measurements

**Objective:** Creating Economic Opportunity

Outcome: Sustainability

Goals and Measurements

Priority Need: CD - Economic

Development

Proposed Accomplishments (Quantity): 1
Performance Indicator: Businesses

**Funding** 

HUD Formula Grant Funding Source: CDBG Amount: \$137,000

### **Project Summary**

This new Commercial Rehabilitation Program will provide grants and/or loans to eligible property owners for design and facade improvements to the exterior of commercial buildings. Exterior facade improvements may include painting, signage, windows, awnings, lighting, new parapet walls and moldings, correction of code violations including ADA improvements and lead-based paint and/or asbestos abatement. This activity will also allow for interior work when necessary to correct violations of the County Building Code and other public health and safety issues.

### Service Area

 Region
 Type
 Population
 Low/Mod Pop

 Bell
 City/Community
 33,845
 25,918

Grand Total: 33,845 25,918 76.58 % Low/Mod

#### Identification

Project No.: D96061-18 Jurisdiction: Bell

Project Title: Single-Unit Residential Rehabilitation Program

Operating Agency: City of Bell
Subrecipient Type: Participating City

Eligibility

Activity Code: 14A Rehabilitation: Single-Unit Residential

**Eligibility Citation:** 570.202

National Objective: LMH Low/Mod Housing

**Natl. Obj. Citation** 570.208(a)(3)

Performance Measurements

Objective: Decent Housing
Outcome: Affordability

Goals and Measurements

Priority Need: Housing

Proposed Accomplishments (Quantity): 10
Performance Indicator: Housing Units

**Funding** 

HUD Formula Grant Funding Source: CDBG Amount: \$175,469

## **Project Summary**

This continuing program provides grants of up to \$11,000 for low- and moderate-income mobile homeowners and \$18,000 grants or \$25,000 deferred loans to eligible single family low- and moderate-income homeowners to rehabilitate their properties.

## Service Area

 Region
 Type
 Population
 Low/Mod Pop

 Bell
 City/Community
 36,130
 23,816

Grand Total: 36,130 23,816 65.92 % Low/Mod

#### Identification

Project No.: D96069-18 Jurisdiction: Bell

Project Title: Code Compliance
Operating Agency: City of Bell
Subrecipient Type: Participating City

Eligibility

Activity Code: 15 Code Enforcement

**Eligibility Citation:** 570.202(c)

National Objective: LMA Low/Mod Area

Natl. Obj. Citation 570.208(a)(1) (i)

Performance Measurements

Objective: Suitable Living Environment

Outcome: Sustainability

**Goals and Measurements** 

Priority Need: Housing

Proposed Accomplishments (Quantity): 33,690
Performance Indicator: People (General)

**Funding** 

**HUD Formula Grant Funding Source**: CDBG **Amount**: \$116,000

### **Project Summary**

This continuing code compliance program aids in arresting the decline of primarily residential, low- and moderate-income areas in census tracts that have been deemed deteriorating or deteriorated. This Program works in tandem with the City's CDBG-funded Residential Rehabilitation Program.

## Service Area

Region	<u>Type</u>	<u>Population</u>	Low/Mod Pop
5336.01 Bell	Census Tract	5,040	3,670
5336.02 BG 1 Bell	Block Groups	2,130	1,470
5336.02 BG 2 Bell	Block Groups	2,580	1,785
5336.02 BG 3 Bell	Block Groups	600	450
5336.03 BG 1 Bell	Block Groups	1,640	1,110
5336.03 BG 2 Bell	Block Groups	2,835	2,135
5336.03 BG 3 Bell	Block Groups	1,425	1,190
5337.03 BG 2 Bell	Block Groups	905	620
5338.03 BG 1 Bell	Block Groups	1,225	935
5338.03 BG 2 Bell	Block Groups	1,370	1,150
5338.03 BG 3 Bell	Block Groups	995	955
5338.03 BG 4 Bell	Block Groups	2,340	1,725
5338.04 BG 1 Bell	Block Groups	1,795	1,345
5338.04 BG 2 Bell	Block Groups	2,420	1,875

5338.05 BG 1 Bell	Block Groups	2,270	1,800	
5338.05 BG 2 Bell	Block Groups	820	685	
5338.05 BG 3 Bell	Block Groups	780	715	
5338.06 BG 1 Bell	Block Groups	1,630	1,428	
5338.06 BG 2 Bell	Block Groups	890	815	
Grand Total:		33,690	25,858	76.75 % Low/Mod

# **Beverly Hills**

#### Identification

Project No.:D96095-18Jurisdiction:Beverly HillsProject Title:Housing Rehabilitation Program - Single-Unit Residential

Operating Agency: City of Beverly Hills Subrecipient Type: Participating City

Eligibility

Activity Code: 14A Rehabilitation: Single-Unit Residential

**Eligibility Citation:** 570.202

National Objective: LMH Low/Mod Housing

**Natl. Obj. Citation** 570.208(a)(3)

Performance Measurements

Objective: Decent Housing
Outcome: Affordability

Goals and Measurements

Priority Need: Housing

Proposed Accomplishments (Quantity): 6
Performance Indicator: Housing Units

**Funding** 

HUD Formula Grant Funding Source: CDBG Amount: \$73,197

## **Project Summary**

This continuing program provides handyworker grants of up to \$5,000 for minor home repairs as well as grants up to \$15,000 for major home rehabilitation to low- and moderate-income single-family homeowners and renters.

### Service Area

RegionTypePopulationLow/Mod PopBeverly HillsCity/Community33,9859,915

Grand Total: 33,985 9,915 29.17 % Low/Mod

#### Identification

Project No.: D99102-18 Jurisdiction: Beverly Hills
Project Title: Housing Rehabilitation Program - Multi-Unit Residential

Operating Agency: City of Beverly Hills Subrecipient Type: Participating City

Eligibility

Activity Code: 14B Rehabilitation: Multi-Unit Residential

**Eligibility Citation:** 570.202

National Objective: LMH Low/Mod Housing

**Natl. Obj. Citation** 570.208(a)(3)

Performance Measurements

Objective: Decent Housing
Outcome: Affordability

Goals and Measurements

Priority Need: Housing

Proposed Accomplishments (Quantity): 10
Performance Indicator: Housing Units

**Funding** 

HUD Formula Grant Funding Source: CDBG Amount: \$90,730

## **Project Summary**

The Multi-Unit Housing Rehabilitation Program provides grants and/or deferred loans for rehabilitation of low- and moderate-income multi-family units. It includes a handyworker program providing grants of up to \$5,000 for minor home repairs and grants and/or deferred loans of up to \$10,000 to address major CDBG-eligible building code compliance issues and energy efficiency upgrades.

## Service Area

Region	<u>Type</u>	<u>Population</u>	Low/Mod Pop
Beverly Hills	City/Community	33,985	9,915

Grand Total: 33,985 9,915 29.17 % Low/Mod

# Calabasas

#### Identification

Project No.: 601330-18 Jurisdiction: Calabasas

Project Title: Residential Rehabilitation

Operating Agency: City of Calabasas

Subrecipient Type: Participating City

**Eligibility** 

Activity Code: 14A Rehabilitation: Single-Unit Residential

**Eligibility Citation:** 570.202

National Objective: LMH Low/Mod Housing

**Natl. Obj. Citation** 570.208(a)(3)

Performance Measurements

Objective: Decent Housing
Outcome: Affordability

Goals and Measurements

Priority Need: Housing

Proposed Accomplishments (Quantity): 7
Performance Indicator: Housing Units

**Funding** 

HUD Formula Grant Funding Source: CDBG Amount: \$82,806

## **Project Summary**

This continuing project provides grants and loans to eligible owner-occupied residential properties, including mobile homes that are in need of major repairs and emergency repairs to correct substandard property conditions, code violations, seismic retrofits, and address lead-based paint and asbestos hazards.

### Service Area

 Region
 Type
 Population
 Low/Mod Pop

 Calabasas
 City/Community
 19,442
 4,170

Grand Total: 19,442 4,170 21.45 % Low/Mod

# Cerritos

#### Identification

Project No.: 601976-18 Jurisdiction: Cerritos

Project Title: Removal of Material Barriers (ADA) at Reservoir Hill Park & Gridley Park East

Operating Agency: City of Cerritos

Subrecipient Type: Participating City

Eligibility

Activity Code: 03F Parks, Recreational Facilities

Eligibility Citation: 570.201(c)

National Objective: LMC Low/Mod Limited Clientele

**Natl. Obj. Citation** 570.208(a)(2) (ii)(A)

Performance Measurements

Objective: Suitable Living Environment
Outcome: Availability/Accessibility

Goals and Measurements

Priority Need: Special Needs/Non-

Homeless

Proposed Accomplishments (Quantity): 2
Performance Indicator: Public Facilities

**Funding** 

**HUD Formula Grant Funding Source:** CDBG **Amount:** \$243,912

**Project Summary** 

This new project will remove existing playground surfacing material barriers of (sand) to be replaced with rubberized material to improve accessibility at City parks for elderly and severely disabled adults.

Location

Name: Reservoir Hill Park
Address: 16733 Studebaker Road

City: Cerritos ZIP: 90703

Service Area

RegionTypePopulationLow/Mod PopCerritosCity/Community49,44514,420

Grand Total: 49,445 14,420 29.16 % Low/Mod

# Claremont

#### Identification

Project No.: 601286-18 Jurisdiction: Claremont

Project Title: Job Creation & Business Incentive Loan Program

Operating Agency: City of Claremont Subrecipient Type: Participating City

Eligibility

Activity Code: 18A ED Direct: Direct Financial Assistance to For Profit Business

Eligibility Citation: 570.203(b)

National Objective: LMJ Low/Mod Jobs

Natl. Obj. Citation 570.208(a)(4) (i)

Performance Measurements

Objective: Creating Economic Opportunity
Outcome: Availability/Accessibility

Goals and Measurements

Priority Need: CD - Economic

Development

Proposed Accomplishments (Quantity): 3

Performance Indicator: Jobs

**Funding** 

HUD Formula Grant Funding Source: CDBG Amount: \$95,397

#### **Project Summary**

This continuing program provides forgivable loans to businesses in the City of Claremont for the purpose of creating permanent jobs that will be made available for low-and moderate-income individuals.

Service Area

 Region
 Type
 Population
 Low/Mod Pop

 Claremont
 City/Community
 26,147
 8,855

Grand Total: 26,147 8,855 33.87 % Low/Mod

#### Identification

Project No.: D96121-18 Jurisdiction: Claremont

Project Title: Housing Rehabilitation
Operating Agency: City of Claremont
Subrecipient Type: Participating City

**Eligibility** 

Activity Code: 14A Rehabilitation: Single-Unit Residential

Eligibility Citation: 570.202

National Objective: LMH Low/Mod Housing

**Natl. Obj. Citation** 570.208(a)(3)

Performance Measurements

Objective: Decent Housing
Outcome: Affordability

Goals and Measurements

Priority Need: Housing

Proposed Accomplishments (Quantity): 3
Performance Indicator: Housing Units

**Funding** 

HUD Formula Grant Funding Source: CDBG Amount: \$60,000

#### **Project Summary**

This project provides small grants and deferred zero interest loans for housing rehabilitation to qualified homeowners for correcting code deficiencies, installing energy saving items, improving accessibility to disabled persons.

#### Service Area

 Region
 Type
 Population
 Low/Mod Pop

 Claremont
 City/Community
 26,147
 8,855

Grand Total: 26,147 8,855 33.87 % Low/Mod

Thursday, April 12, 2018

#### Identification

Project No.: D96123-18 Jurisdiction: Claremont

Project Title: Senior Case Management

Operating Agency: City of Claremont Subrecipient Type: Participating City

Eligibility

Activity Code: 05A Senior Services

**Eligibility Citation:** 570.201(e)

National Objective: LMC Low/Mod Limited Clientele

Natl. Obj. Citation 570.208(a)(2) (i)(A)

Performance Measurements

Objective: Suitable Living Environment
Outcome: Availability/Accessibility

Goals and Measurements

Priority Need: CD - Senior Programs
Proposed Accomplishments (Quantity): 75
Performance Indicator: People (General)

**Funding** 

HUD Formula Grant Funding Source: CDBG Amount: \$20,076

#### **Project Summary**

This continuing project provides senior residents, 55 years of age and older, residing within the City of Claremont with a comprehensive resource for social services and referrals to other agencies.

Service Area

 Region
 Type
 Population
 Low/Mod Pop

 Claremont
 City/Community
 26,147
 8,855

Grand Total: 26,147 8,855 33.87 % Low/Mod

## Commerce

Thursday, April 12, 2018

#### Identification

Project No.: 601074-18 Jurisdiction: Commerce

**Project Title:** Home Preservation Grant Program

Operating Agency: City of Commerce Subrecipient Type: Participating City

Eligibility

Activity Code: 14A Rehabilitation: Single-Unit Residential

**Eligibility Citation:** 570.202

National Objective: LMH Low/Mod Housing

**Natl. Obj. Citation** 570.208(a)(3)

Performance Measurements

Objective: Decent Housing
Outcome: Affordability

Goals and Measurements

Priority Need: Housing

Proposed Accomplishments (Quantity): 4
Performance Indicator: Housing Units

**Funding** 

HUD Formula Grant Funding Source: CDBG Amount: \$95,000

#### **Project Summary**

This continuing program provides residential rehabilitation grants to low- and moderate-income qualified, single-family owner-occupied, households to eliminate substandard housing conditions and promote property maintenance.

#### Service Area

 Region
 Type
 Population
 Low/Mod Pop

 Commerce
 City/Community
 12,465
 8,795

Grand Total: 12,465 8,795 70.56 % Low/Mod

#### Identification

Project No.: 601400-18 Jurisdiction: Commerce

Project Title: Code Enforcement Program

Operating Agency: City of Commerce Subrecipient Type: Participating City

Eligibility

Activity Code: 15 Code Enforcement

Eligibility Citation: 570.202(c)

National Objective: LMA Low/Mod Area

Natl. Obj. Citation 570.208(a)(1) (i)

Performance Measurements

Objective: Suitable Living Environment

Outcome: Sustainability

Goals and Measurements

Priority Need: Housing

Proposed Accomplishments (Quantity): 11,405
Performance Indicator: People (General)

**Funding** 

HUD Formula Grant Funding Source: CDBG Amount: \$10,000

#### **Project Summary**

This continuing Code Enforcement program aids in the prevention of further deterioration of residential communities that are 51% or greater low- and moderate-income and neighborhood commercial businesses by addressing issues with blight, overcrowding, and deferred maintenance. This program is operated in tandem with the City's CDBG-funded Home Preservation Grant Program.

#### Location

Name: Commerce City Hall
Address: 2535 Commerce Way

City: Commerce ZIP: 90040

#### Service Area

Region 5323.02 BG 1 Commerce	<u>Type</u> Block Groups	Population 1,470	Low/Mod Pop 840	
5323.02 BG 2 Commerce	Block Groups	1,140	895	
5323.02 BG 3 Commerce	Block Groups	780	595	
5323.02 BG 4 Commerce	Block Groups	795	575	
5323.03 BG 1 Commerce	Block Groups	1,150	785	
5323.03 BG 2 Commerce	Block Groups	2,400	1,570	
5323.03 BG 3 Commerce	Block Groups	550	425	
5323.04 BG 1 Commerce	Block Groups	3,120	2,430	
Grand Total:		11,405	8,115	71.15 % Low/Mod

#### Identification

Project No.: 601990-18 Jurisdiction: Commerce

Project Title: ADA Accessibility Improvements - Curb Ramps in Bristow/Northwest Area

Operating Agency: City of Commerce Subrecipient Type: Participating City

Eligibility

Activity Code: 03L Sidewalks

Eligibility Citation: 570.201(c)

National Objective: LMC Low/Mod Limited Clientele

**Natl. Obj. Citation** 570.208(a)(2) (ii)(A)

Performance Measurements

Objective: Suitable Living Environment
Outcome: Availability/Accessibility

Goals and Measurements

Priority Need: Special Needs/Non-

Homeless

Proposed Accomplishments (Quantity): 1,445 Performance Indicator: People (General)

**Funding** 

**HUD Formula Grant Funding Source:** CDBG **Amount:** \$111,832

#### **Project Summary**

This new project provides for the removal of sidewalk curb barriers and replacement with access curb ramps at crosswalk intersections in the Bristow/Northwest residential areas.

Service Area

 Region
 Type
 Population
 Low/Mod Pop

 5323.02 BG 1 Commerce
 Block Groups
 1,470
 840

Grand Total: 1,470 840 57.14 % Low/Mod

#### Identification

Project No.: D97137-18 Jurisdiction: Commerce

Project Title: Community Based Policing Program

Operating Agency: City of Commerce Subrecipient Type: Participating City

Eligibility

Activity Code: 05I Crime Awareness/Prevention

**Eligibility Citation:** 570.201(e)

National Objective: LMA Low/Mod Area

Natl. Obj. Citation 570.208(a)(1) (i)

Performance Measurements

Objective: Suitable Living Environment

Outcome: Sustainability

Goals and Measurements

Priority Need: CD - Anti-Crime

Proposed Accomplishments (Quantity): 11,405 Performance Indicator: People (General)

**Funding** 

HUD Formula Grant Funding Source: CDBG Amount: \$14,311

#### **Project Summary**

This continuing program provides for additional and enhanced police services by Los Angeles County Sheriff's Department in low- and moderate-income neighborhoods to combat drug, gang, and graffiti activity.

Location

Name: Commerce City Hall
Address: 2535 Commerce Way

City: Commerce ZIP: 90040

Service Area

Grand Total:		11,405	8,115	71.15 % Low/Mod
5323.04 BG 1 Commerce	Block Groups	3,120	2,430	
5323.03 BG 3 COMMERCE	Block Groups	550	425	
5323.03 BG 2 COMMERCE	Block Groups	2,400	1,570	
5323.03 BG 1 COMMERCE	Block Groups	1,150	785	
5323.02 BG 4 COMMERCE	Block Groups	795	575	
5323.02 BG 3 COMMERCE	Block Groups	780	595	
5323.02 BG 2 COMMERCE	Block Groups	1,140	895	
5323.02 BG 1 COMMERCE	Block Groups	1,470	840	
Region	Type	Population	Low/Mod Pop	

Thursday, April 12, 2018

# Covina

Thursday, April 12, 2018

#### Identification

Project No.: 601181-18 Jurisdiction: Covina

Project Title: Senior Information and Referral

Operating Agency: City of Covina
Subrecipient Type: Participating City

#### Eligibility

Activity Code: 05A Senior Services

Eligibility Citation: 570.201(e)

National Objective: LMC Low/Mod Limited Clientele

Natl. Obj. Citation 570.208(a)(2) (i)(A)

#### Performance Measurements

Objective: Suitable Living Environment
Outcome: Availability/Accessibility

#### Goals and Measurements

Priority Need: CD - Senior Programs
Proposed Accomplishments (Quantity): 160
Performance Indicator: People (General)

#### Funding

HUD Formula Grant Funding Source: CDBG Amount: \$10,000

#### **Project Summary**

This continuing program assists seniors (aged 55+) in locating services and resources needed to maintain independent living. It provides a one-stop service for seniors including legal assistance, transportation, health awareness, tax preparation, and renter tax rebate information.

#### Location

Name: Lark Ellen Elementary School
Address: 4555 N. Lark Ellen Avenue

**City:** Covina **ZIP:** 91722

#### Service Area

Region	<u>Type</u>	<u>Population</u>	Low/Mod Pop
4035.00 Unincorporated - Charter Oak	Census Tract	492	97
4036.00 Unincorporated - Covina	Census Tract	2,445	771
4037.02 Unincorporated - Covina	Census Tract	615	208
4037.03 Unincorporated - Covina	Census Tract	1,105	249
4037.21 Unincorporated - Covina	Census Tract	1,035	568
4037.22 Unincorporated - Covina	Census Tract	1,425	875
4038.01 Unincorporated - Covina	Census Tract	3,133	1,258
4038.02 Unincorporated - Covina	Census Tract	2,283	1,117
4040.00 Unincorporated - Azusa	Census Tract	1,326	478
4041.00 Unincorporated - Azusa	Census Tract	3,287	1,973
4042.01 Unincorporated - Azusa	Census Tract	700	168

2010 2010 / 1011011 10111	. opecea .	. Ujuutu		
4042.02 Unincorporated - Azusa	Census Tract	1,607	1,088	
4045.01 Unincorporated - Azusa	Census Tract	1,318	778	
4045.03 Unincorporated - Azusa	Census Tract	1,662	1,090	
4045.04 Unincorporated - Azusa	Census Tract	2,477	1,923	
4053.01 Unincorporated - Covina	Census Tract	792	558	
4054.00 Unincorporated - Covina	Census Tract	3,745	1,875	
4055.00 Unincorporated - Covina	Census Tract	755	390	
4057.01 Unincorporated - Covina	Census Tract	2,050	1,318	
4057.02 Unincorporated - Covina	Census Tract	1,495	958	
4058.00 Unincorporated - Covina	Census Tract	2,695	990	
4059.00 Unincorporated - Covina	Census Tract	902	265	
4060.00 Unincorporated - Covina	Census Tract	1,477	620	
4061.01 Unincorporated - Covina	Census Tract	640	452	
4062.00 Covina	Census Tract	1,855	932	
4066.01 Unincorporated - Covina	Census Tract	1,100	468	
4066.02 Unincorporated - Covina	Census Tract	1,268	620	
4080.03 Unincorporated - Covina	Census Tract	3,857	2,335	
Covina	City/Community	44,543	20,400	
Grand Total:		92,084	44,822	48.68 % Low/Mod

#### Identification

Project No.: 601194-18 Jurisdiction: Covina

Project Title: Senior Case Management

Operating Agency: City of Covina
Subrecipient Type: Participating City

Eligibility

Activity Code: 05A Senior Services

Eligibility Citation: 570.201(e)

National Objective: LMC Low/Mod Limited Clientele

**Natl. Obj. Citation** 570.208(a)(2) (i)(A)

Performance Measurements

Objective: Suitable Living Environment
Outcome: Availability/Accessibility

Goals and Measurements

Priority Need: CD - Senior Programs
Proposed Accomplishments (Quantity): 45
Performance Indicator: People (General)

**Funding** 

HUD Formula Grant Funding Source: CDBG Amount: \$10,000

#### **Project Summary**

This continuing program offered through a partnership with YWCA Intervale Services, provides on-site, office-based senior case management and in-home assessment for senior (aged 55+) residents. Additionally, the program arranges in-home services, develops personal care programs, and conducts follow-up monitoring to ensure problem resolution.

#### Location

Name: Lark Ellen Elementary School
Address: 4555 N. Lark Ellen Avenue

City: Covina ZIP: 91722

#### Service Area

Region	<u>Type</u>	<u>Population</u>	Low/Mod Pop
4035.00 Unincorporated - Charter Oak	Census Tract	492	97
4036.00 Unincorporated - Covina	Census Tract	2,445	771
4037.02 Unincorporated - Covina	Census Tract	615	208
4037.03 Unincorporated - Covina	Census Tract	1,105	249
4037.21 Unincorporated - Covina	Census Tract	1,035	568
4037.22 Unincorporated - Covina	Census Tract	1,425	875
4038.01 Unincorporated - Covina	Census Tract	3,133	1,258
4038.02 Unincorporated - Covina	Census Tract	2,283	1,117
4040.00 Unincorporated - Azusa	Census Tract	1,326	478
4041.00 Unincorporated - Azusa	Census Tract	3,287	1,973
4042.01 Unincorporated - Azusa	Census Tract	700	168

		,		
4042.02 Unincorporated - Azusa	Census Tract	1,607	1,088	
4045.01 Unincorporated - Azusa	Census Tract	1,318	778	
4045.03 Unincorporated - Azusa	Census Tract	1,662	1,090	
4045.04 Unincorporated - Azusa	Census Tract	2,477	1,923	
4053.01 Unincorporated - Covina	Census Tract	792	558	
4054.00 Unincorporated - Covina	Census Tract	3,745	1,875	
4055.00 Unincorporated - Covina	Census Tract	755	390	
4057.01 Unincorporated - Covina	Census Tract	2,050	1,318	
4057.02 Unincorporated - Covina	Census Tract	1,495	958	
4058.00 Unincorporated - Covina	Census Tract	2,695	990	
4059.00 Unincorporated - Covina	Census Tract	902	265	
4060.00 Unincorporated - Covina	Census Tract	1,477	620	
4061.01 Unincorporated - Covina	Census Tract	640	452	
4062.00 Covina	Census Tract	1,855	932	
4066.01 Unincorporated - Covina	Census Tract	1,100	468	
4066.02 Unincorporated - Covina	Census Tract	1,268	620	
4080.03 Unincorporated - Covina	Census Tract	3,857	2,335	
Covina	City/Community	44,543	20,400	
Grand Total:		92,084	44,822	48.68 % Low/Mod

#### Identification

Project No.: 601198-18 Jurisdiction: Covina

Project Title: Senior Nutrition

Operating Agency: City of Covina

Subrecipient Type: Participating City

**Eligibility** 

Activity Code: 05A Senior Services

**Eligibility Citation:** 570.201(e)

National Objective: LMC Low/Mod Limited Clientele

Natl. Obj. Citation 570.208(a)(2) (i)(A)

Performance Measurements

Objective: Suitable Living Environment
Outcome: Availability/Accessibility

Goals and Measurements

Priority Need: CD - Senior Programs
Proposed Accomplishments (Quantity): 90
Performance Indicator: People (General)

**Funding** 

HUD Formula Grant Funding Source: CDBG Amount: \$10,000

#### **Project Summary**

This continuing program, through partnership with YWCA Intervale Services, provides noon meals to seniors (aged 55+). This program also provides for an on-site senior nutrition manager in consultation with a dietary consultant.

#### Location

Name: Lark Ellen Elementary School
Address: 4555 N. Lark Ellen Avenue

**City:** Covina **ZIP:** 91722

#### Service Area

Region	<u>Type</u>	<u>Population</u>	Low/Mod Pop
4035.00 Unincorporated - Charter Oak	Census Tract	492	97
4036.00 Unincorporated - Covina	Census Tract	2,445	771
4037.02 Unincorporated - Covina	Census Tract	615	208
4037.03 Unincorporated - Covina	Census Tract	1,105	249
4037.21 Unincorporated - Covina	Census Tract	1,035	568
4037.22 Unincorporated - Covina	Census Tract	1,425	875
4038.01 Unincorporated - Covina	Census Tract	3,133	1,258
4038.02 Unincorporated - Covina	Census Tract	2,283	1,117
4040.00 Unincorporated - Azusa	Census Tract	1,326	478
4041.00 Unincorporated - Azusa	Census Tract	3,287	1,973
4042.01 Unincorporated - Azusa	Census Tract	700	168

		,		
4042.02 Unincorporated - Azusa	Census Tract	1,607	1,088	
4045.01 Unincorporated - Azusa	Census Tract	1,318	778	
4045.03 Unincorporated - Azusa	Census Tract	1,662	1,090	
4045.04 Unincorporated - Azusa	Census Tract	2,477	1,923	
4053.01 Unincorporated - Covina	Census Tract	792	558	
4054.00 Unincorporated - Covina	Census Tract	3,745	1,875	
4055.00 Unincorporated - Covina	Census Tract	755	390	
4057.01 Unincorporated - Covina	Census Tract	2,050	1,318	
4057.02 Unincorporated - Covina	Census Tract	1,495	958	
4058.00 Unincorporated - Covina	Census Tract	2,695	990	
4059.00 Unincorporated - Covina	Census Tract	902	265	
4060.00 Unincorporated - Covina	Census Tract	1,477	620	
4061.01 Unincorporated - Covina	Census Tract	640	452	
4062.00 Covina	Census Tract	1,855	932	
4066.01 Unincorporated - Covina	Census Tract	1,100	468	
4066.02 Unincorporated - Covina	Census Tract	1,268	620	
4080.03 Unincorporated - Covina	Census Tract	3,857	2,335	
Covina	City/Community	44,543	20,400	
Grand Total:		92,084	44,822	48.68 % Low/Mod

#### Identification

Project No.: 601875-18 Jurisdiction: Covina

Project Title: Adult Workforce Job Readiness Program

Operating Agency: City of Covina
Subrecipient Type: Participating City

**Eligibility** 

Activity Code: 17D Other Commercial/Industrial Improvements

Eligibility Citation: 570.204

National Objective: LMJ Low/Mod Jobs

Natl. Obj. Citation 570.208(a)(4) (i)

Performance Measurements

Objective: Creating Economic Opportunity
Outcome: Availability/Accessibility

Goals and Measurements

Priority Need: CD - Economic

Development

Proposed Accomplishments (Quantity): 2

Performance Indicator: Jobs

**Funding** 

**HUD Formula Grant Funding Source:** CDBG **Amount:** \$42,955

#### **Project Summary**

This program prepares and trains low- and moderate-income job seekers for entry into career-track permanent employment through a local Community Based Development Organization's Job-Readiness program. This program also provides skilled workers for local employers by hiring graduates of the Job-Readiness program.

Location

Name: Covina City Hall
Address: 125 E College St

**City**: Covina **ZIP**: 91723

Service Area

 Region
 Type
 Population
 Low/Mod Pop

 Covina
 City/Community
 44,543
 20,400

Grand Total: 44,543 20,400 45.80 % Low/Mod

#### Identification

Project No.: 601991-18 Jurisdiction: Covina
Project Title: City Hall, Library, and Parks & Rec HQ ADA Improvements

Operating Agency: City of Covina
Subrecipient Type: Participating City

Eligibility

Activity Code: 03 Public Facilities and Improvements

**Eligibility Citation:** 570.201(c)

National Objective: LMC Low/Mod Limited Clientele

**Natl. Obj. Citation** 570.208(a)(2) (ii)(A)

Performance Measurements

Objective: Suitable Living Environment
Outcome: Availability/Accessibility

Goals and Measurements

Priority Need: CD - Public Facilities
Proposed Accomplishments (Quantity): 3
Performance Indicator: Public Facilities

**Funding** 

HUD Formula Grant Funding Source: CDBG Amount: \$20,000

**Project Summary** 

This new project provides funding for the determination of site-specific material and architectural barriers, development of architectural and engineering plans, and construction of accessibility improvements for seniors and disabled adults.

Location

Name: Covina City Hall
Address: 125 E College St

City: Covina ZIP: 91723

Service Area

RegionTypePopulationLow/Mod PopCovinaCity/Community44,54320,400

Grand Total: 44,543 20,400 45.80 % Low/Mod

#### Identification

Project No.: D96153-18 Jurisdiction: Covina

Project Title: Second Start Literacy Program

Operating Agency: City of Covina
Subrecipient Type: Participating City

#### Eligibility

Activity Code: 05H Employment Training

Eligibility Citation: 570.201(e)

National Objective: LMC Low/Mod Limited Clientele

Natl. Obj. Citation 570.208(a)(2) (i)(A)

#### Performance Measurements

Objective: Suitable Living Environment
Outcome: Availability/Accessibility

#### Goals and Measurements

Priority Need: CD - Public Services
Proposed Accomplishments (Quantity): 21
Performance Indicator: People (General)

#### Funding

**HUD Formula Grant Funding Source:** CDBG **Amount:** \$16,982

#### **Project Summary**

This continuing program teaches basic reading skills to illiterate and functionally illiterate English-speaking adults. It provides educational opportunities to acquire and improve literacy skills in order to achieve their full potential, be self-sufficient, and to participate effectively in society as productive workers, family members, and residents of the City of Covina.

#### Location

Name: Covina Public Library
Address: 234 N. 2nd Ave.

City: Covina ZIP: 91723

#### Service Area

Region	<u>Type</u>	<u>Population</u>	Low/Mod Pop
4035.00 Unincorporated - Charter Oak	Census Tract	492	97
4036.00 BG 1 Unincorporated - Covina	Block Groups	788	297
4036.00 BG 3 Unincorporated - Charter Oak	Block Groups	495	142
4036.00 BG 4 Unincorporated - Covina	Block Groups	1,162	332
4037.02 BG 1 Unincorporated - Covina	Block Groups	615	208
4037.03 BG 1 Unincorporated - Covina	Block Groups	448	164
4037.03 BG 2 Unincorporated - Covina	Block Groups	657	85
4037.21 BG 1 Unincorporated - Covina	Block Groups	545	170
4037.21 BG 4 Unincorporated - Covina	Block Groups	490	398
4037.22 BG 3 Unincorporated - Covina	Block Groups	1,425	875
4038.01 BG 1 Unincorporated - Covina	Block Groups	1,358	615

4038.01 BG 2 Unincorporated - Covina	Block Groups	1,090	445
4038.01 BG 3 Unincorporated - Covina	Block Groups	340	25
4038.01 BG 4 Unincorporated - Charter Oak	Block Groups	345	173
4038.02 BG 1 Unincorporated - Covina	Block Groups	590	362
4038.02 BG 2 Unincorporated - Covina	Block Groups	490	235
4038.02 BG 3 Unincorporated - Covina	Block Groups	1,203	520
4040.00 BG 1 Unincorporated - Azusa	Block Groups	498	128
4040.00 BG 2 Unincorporated - Azusa	Block Groups	488	180
4040.00 BG 3 Unincorporated - Azusa	Block Groups	340	170
4041.00 BG 1 Unincorporated - Azusa	Block Groups	692	310
4041.00 BG 2 Unincorporated - Azusa	Block Groups	562	358
4041.00 BG 3 Unincorporated - Azusa	Block Groups	938	630
4041.00 BG 4 Unincorporated - Azusa	Block Groups	1,095	675
4042.01 BG 2 Unincorporated - Azusa	Block Groups	700	168
4042.02 BG 1 Unincorporated - Azusa	Block Groups	845	580
4042.02 BG 2 Unincorporated - Azusa	Block Groups	762	508
4045.01 BG 1 Unincorporated - Azusa	Block Groups	1,318	778
4045.03 BG 1 Unincorporated - Azusa	Block Groups	1,662	1,090
4045.04 BG 1 Unincorporated - Azusa	Block Groups	1,555	1,418
4045.04 BG 2 Unincorporated - Azusa	Block Groups	922	505
4053.01 BG 2 Unincorporated - Covina	Block Groups	792	558
4054.00 BG 1 Unincorporated - Covina	Block Groups	770	205
4054.00 BG 2 Unincorporated - Covina	Block Groups	832	512
4054.00 BG 3 Unincorporated - Covina	Block Groups	978	608
4054.00 BG 4 Unincorporated - Covina	Block Groups	1,165	550
4055.00 BG 4 Unincorporated - Covina	Block Groups	755	390
4057.01 BG 1 Unincorporated - Covina	Block Groups	310	138
4057.01 BG 3 Unincorporated - Covina	Block Groups	1,740	1,180
4057.02 BG 1 Unincorporated - Covina	Block Groups	1,495	958
4058.00 BG 2 Unincorporated - Covina	Block Groups	675	190
4058.00 BG 3 Unincorporated - Covina	Block Groups	2,020	800

4059.00 BG 2 Unincorporated - Charter Oak	Block Groups	902	265	
4060.00 BG 1 Unincorporated - Covina	Block Groups	772	322	
4060.00 BG 2 Unincorporated - Covina	Block Groups	705	298	
4061.01 BG 1 Unincorporated - Covina	Block Groups	640	452	
4062.00 Covina	Census Tract	1,855	932	
4066.01 BG 2 Unincorporated - Covina	Block Groups	1,100	468	
4066.02 BG 4 Unincorporated - Covina	Block Groups	1,268	620	
4080.03 BG 1 Unincorporated - Covina	Block Groups	2,465	1,695	
4080.03 BG 2 Unincorporated - Covina	Block Groups	1,392	640	
Covina	City/Community	44,543	20,400	
Grand Total:		92,084	44,822	48.68 % Low/Mod

#### Identification

Project No.: D96164-18 Jurisdiction: Covina

Project Title: Residential Rehabilitation

Operating Agency: City of Covina
Subrecipient Type: Participating City

Eligibility

Activity Code: 14A Rehabilitation: Single-Unit Residential

Eligibility Citation: 570.202

National Objective: LMH Low/Mod Housing

**Natl. Obj. Citation** 570.208(a)(3)

Performance Measurements

Objective: Decent Housing
Outcome: Affordability

Goals and Measurements

Priority Need: Housing

Proposed Accomplishments (Quantity): 1
Performance Indicator: Housing Units

**Funding** 

HUD Formula Grant Funding Source: CDBG Amount: \$21,847

**Project Summary** 

This program provides a combination of grants and loans for rehabilitation of existing residential properties which are low- and moderate-income, owner-occupied single-family homes and mobile homes.

Location

Name: Covina City Hall
Address: 125 E College St

City: Covina ZIP: 91723

Service Area

RegionTypePopulationLow/Mod PopCovinaCity/Community44,54320,400

Grand Total: 44,543 20,400 45.80 % Low/Mod

# Cudahy

#### Identification

Project No.: 601796-18 Jurisdiction: Cudahy

Project Title: Senior Activities
Operating Agency: City of Cudahy
Subrecipient Type: Participating City

**Eligibility** 

Activity Code: 05A Senior Services

Eligibility Citation: 570.201(e)

National Objective: LMC Low/Mod Limited Clientele

**Natl. Obj. Citation** 570.208(a)(2) (i)(A)

Performance Measurements

Objective: Suitable Living Environment
Outcome: Availability/Accessibility

Goals and Measurements

Priority Need: CD - Senior Programs
Proposed Accomplishments (Quantity): 80
Performance Indicator: People (General)

**Funding** 

HUD Formula Grant Funding Source: CDBG Amount: \$20,000

**Project Summary** 

This continuing program assists seniors in the community by promoting health and wellness activities to aid in a better quality of life.

Service Area

 Region
 Type
 Population
 Low/Mod Pop

 Cudahy
 City/Community
 25,490
 19,753

Grand Total: 25,490 19,753 77.49 % Low/Mod

#### Identification

Project No.: 601979-18 Jurisdiction: Cudahy

Project Title: Clara and Cudahy Park Restroom Rehabilitation

Operating Agency: City of Cudahy
Subrecipient Type: Participating City

Eligibility

Activity Code: 03F Parks, Recreational Facilities

Eligibility Citation: 570.201(c)

National Objective: LMA Low/Mod Area

Natl. Obj. Citation 570.208(a)(1) (i)

Performance Measurements

Objective: Suitable Living Environment

Outcome: Sustainability

Goals and Measurements

Priority Need: CD - Public Facilities
Proposed Accomplishments (Quantity): 2
Performance Indicator: Public Facilities

**Funding** 

HUD Formula Grant Funding Source: CDBG Amount: \$189,339

**Project Summary** 

This new project funds the rehabilitation of the indoor public restrooms in Clara Park and the outdoor public restroom in Cudahy Park. Rehabilitation includes demolition, installation of new plumbing, replacement of the partitions, doors, and plumbing fixtures including sinks, toilets, and urinals, painting, and graffiti resistant floor coating.

Location

Name: Clara Street Park Address: 4835 Clara St

City: Cudahy ZIP: 90201

Service Area

RegionTypePopulationLow/Mod PopCudahyCity/Community25,49019,753

Grand Total: 25,490 19,753 77.49 % Low/Mod

#### Identification

Project No.: D96166-18 Jurisdiction: Cudahy

Project Title: Single-Unit Housing Rehabilitation

Operating Agency: City of Cudahy
Subrecipient Type: Participating City

**Eligibility** 

Activity Code: 14A Rehabilitation: Single-Unit Residential

**Eligibility Citation:** 570.202

National Objective: LMH Low/Mod Housing

**Natl. Obj. Citation** 570.208(a)(3)

Performance Measurements

Objective: Decent Housing
Outcome: Affordability

Goals and Measurements

Priority Need: Housing

Proposed Accomplishments (Quantity): 12 Performance Indicator: Housing Units

**Funding** 

HUD Formula Grant Funding Source: CDBG Amount: \$86,952

#### **Project Summary**

This continuing project offers grants and below market interest rate loans for single-family homes including and emergency grants to assist existing low- and moderate-income households with the repair or rehabilitation of owner-occupied units.

#### Service Area

 Region
 Type
 Population
 Low/Mod Pop

 Cudahy
 City/Community
 25,490
 19,753

Grand Total: 25,490 19,753 77.49 % Low/Mod

#### Identification

Project No.: D96168-18 Jurisdiction: Cudahy

Project Title: Business Assistance Program

Operating Agency: City of Cudahy
Subrecipient Type: Participating City

**Eligibility** 

Activity Code: 18B ED Direct: Technical Assistance

Eligibility Citation: 570.203(b)

National Objective: LMA Low/Mod Area

Natl. Obj. Citation 570.208(a)(1) (i)

Performance Measurements

**Objective:** Creating Economic Opportunity

Outcome: Sustainability

Goals and Measurements

Priority Need: CD - Economic Development

Proposed Accomplishments (Quantity): 28

Performance Indicator: Businesses

**Funding** 

**HUD Formula Grant Funding Source:** CDBG **Amount:** \$43,403

#### **Project Summary**

This continuing project provides funds to assist existing and potential new business owners in retaining, expanding, or opening a business in the City of Cudahy that provides goods and services to the low- and moderate-income residents. The Program offers assistance with completing applications for permits and business licenses and provides technical assistance through one-on-one consultations, trainings, and workshops to address the needs of the city's business community.

#### Service Area

 Region
 Type
 Population
 Low/Mod Pop

 Cudahy
 City/Community
 25,490
 19,753

Grand Total: 25,490 19,753 77.49 % Low/Mod

#### Identification

Project No.: D96171-18 Jurisdiction: Cudahy

Project Title: Code Enforcement Program

Operating Agency: City of Cudahy
Subrecipient Type: Participating City

Eligibility

Activity Code: 15 Code Enforcement

Eligibility Citation: 570.202(c)

National Objective: LMA Low/Mod Area

Natl. Obj. Citation 570.208(a)(1) (i)

Performance Measurements

Objective: Suitable Living Environment

Outcome: Sustainability

**Goals and Measurements** 

Priority Need: Housing

Proposed Accomplishments (Quantity): 25,490
Performance Indicator: People (General)

**Funding** 

HUD Formula Grant Funding Source: CDBG Amount: \$150,000

#### **Project Summary**

This continuing code enforcement project aids in arresting the decline of primarily residential and neighborhood commercial businesses which have been deemed deteriorating or deteriorated.

#### Service Area

Region 5338.06 Cudahy	<u>Type</u> Census Tract	Population 1,630	Low/Mod Pop 1,428	
5343.01 Cudahy	Census Tract	4,705	3,635	
5343.02 Cudahy	Census Tract	3,905	3,010	
5344.03 Cudahy	Census Tract	2,985	1,965	
5344.04 Cudahy	Census Tract	3,965	2,455	
5344.05 Cudahy	Census Tract	4,110	3,440	
5344.06 Cudahy	Census Tract	4,190	3,820	
Grand Total:		25,490	19,753	77.49 % Low/Mod

Thursday, April 12, 2018

#### Identification

Project No.: D96179-18 Jurisdiction: Cudahy

Project Title: Clara Street Park Food Distribution

Operating Agency: City of Cudahy
Subrecipient Type: Participating City

Eligibility

Activity Code: 05W Food Bank

**Eligibility Citation:** 570.201(e)

National Objective: LMC Low/Mod Limited Clientele

Natl. Obj. Citation 570.208(a)(2) (i)(B)

Performance Measurements

Objective: Suitable Living Environment
Outcome: Availability/Accessibility

Goals and Measurements

Priority Need: CD - Public Services
Proposed Accomplishments (Quantity): 800
Performance Indicator: People (General)

**Funding** 

HUD Formula Grant Funding Source: CDBG Amount: \$28,954

**Project Summary** 

This continuing program provides a monthly food distribution at Clara Street Park for low-and moderate-income Cudahy residents.

Service Area

 Region
 Type
 Population
 Low/Mod Pop

 Cudahy
 City/Community
 25,490
 19,753

Grand Total: 25,490 19,753 77.49 % Low/Mod

# **Culver City**

#### Identification

Project No.: 601993-18 Jurisdiction: Culver City

Project Title: Curb Ramp Upgrade Project

Operating Agency: City of Culver City
Subrecipient Type: Participating City

**Eligibility** 

Activity Code: 03L Sidewalks

**Eligibility Citation:** 570.201(c)

National Objective: LMC Low/Mod Limited Clientele

Natl. Obj. Citation 570.208(a)(2)

Performance Measurements

Objective: Suitable Living Environment
Outcome: Availability/Accessibility

Goals and Measurements

Priority Need: Special Needs/Non-

Homeless

Proposed Accomplishments (Quantity): 1,001 Performance Indicator: People (General)

**Funding** 

HUD Formula Grant Funding Source: CDBG Amount: \$161,500

#### **Project Summary**

This project will repair and replace curb ramps to meet current standards of the Americans with Disabilities Act whenever the City overlays or resurfaces an adjacent roadway along the following streets, as funding permits:

- 1. Bristol Pkwy from Hannum Avenue to Centinela Avenue.
- 2. Motor Ave. from Le Bourget Avenue to Park Avenue.
- 3. Le Bourget Ave. from Farragut Drive to Jasmine Avenue.
- 4. Albright Ave. from Venice Boulevard to Washington Place.
- 5. Bledsoe Ave. from Washington Place to Washington Boulevard.
- 6. Midway Ave. from Venice Boulevard to Washington Boulevard.
- 7. Hannum Ave. from Sawtelle Boulevard to Bush Way.
- Berryman Avenue from Segrell Way to Jefferson Boulevard.

Thursday, April 12, 2018

#### Identification

Project No.: 601997-18 Jurisdiction: Culver City

Project Title: ADA Transition Plan
Operating Agency: City of Culver City
Subrecipient Type: Participating City

**Eligibility** 

Activity Code: 03I Flood and Drainage Facilities

**Eligibility Citation:** 570.201(c)

National Objective: LMA Low/Mod Area

Natl. Obj. Citation 570.208(a)(1)

Performance Measurements

Objective: Suitable Living Environment

Outcome: Sustainability

Goals and Measurements

Priority Need: CD - Infrastructure
Proposed Accomplishments (Quantity): 9
Performance Indicator: Public Facilities

Funding

HUD Formula Grant Funding Source: CDBG Amount: \$107,193

#### **Project Summary**

This project will continue the City's repair and replacement of broken, uplifted and blocked sidewalks and approaches, including tree removal as necessary to create an ADA-compliant pedestrian passageway for the elderly and disabled.

Street inventory to be repaired and/or replaced, subject to CDBG funding availability:

3938 - 3954 Glencoe 4129 - 4295 McConnell 4017 - 4186 Lincoln 10000 Lincoln 5350 Kinston

5515 - 5621 Kinston

4030 Sawtelle 4095 Sawtelle

4095 Sawtelle

10827 - 10924 Stever

#### Identification

Project No.: D96189-18 Jurisdiction: Culver City

Project Title: Senior & Disabled Services Program

Operating Agency: City of Culver City
Subrecipient Type: Participating City

Eligibility

Activity Code: 05B Services for the Disabled

Eligibility Citation: 570.201(e)

National Objective: LMC Low/Mod Limited Clientele

**Natl. Obj. Citation** 570.208(a)(2) (i)(A)

Performance Measurements

Objective: Suitable Living Environment
Outcome: Availability/Accessibility

Goals and Measurements

Priority Need: Special Needs/Non-

Homeless

Proposed Accomplishments (Quantity): 400 Performance Indicator: People (General)

**Funding** 

HUD Formula Grant Funding Source: CDBG Amount: \$28,277

**Project Summary** 

This continuing program provides information and referrals for ride share information, housing, independent living skills, financial assistance, and assisted technology to seniors and severely disabled adult residents of Culver City.

<u>Location</u>

Name: City of Culver City - Senior Center

Address: 4095 Overland Ave.

City: Culver City ZIP: 90232

Service Area

 Region
 Type
 Population
 Low/Mod Pop

 Culver City
 City/Community
 35,065
 12,567

Grand Total: 35,065 12,567 35.84 % Low/Mod

## **Diamond Bar**

#### Identification

Project No.: 600503-18 Jurisdiction: Diamond Bar

Project Title: Home Improvement Program

Operating Agency: City of Diamond Bar Subrecipient Type: Participating City

Eligibility

Activity Code: 14A Rehabilitation: Single-Unit Residential

Eligibility Citation: 570.202

National Objective: LMH Low/Mod Housing

Natl. Obj. Citation 570.208(a)(3)

Performance Measurements

Objective: Decent Housing
Outcome: Affordability

Goals and Measurements

Priority Need: Housing

Proposed Accomplishments (Quantity): 4
Performance Indicator: Housing Units

**Funding** 

HUD Formula Grant Funding Source: CDBG Amount: \$100,000

**Project Summary** 

This continuing Home Improvement program provides deferred loans, up to a maximum of \$20,000, to eligible low-and moderate-income homeowners for necessary and CDBG-eligible home improvements as well as to mitigate building and safety code deficiencies and violations.

Location

Name: Diamond Bar City Hall Annex

Address: 21810 Copley Dr.

City: Diamond Bar ZIP: 91765

Service Area

RegionTypePopulationLow/Mod PopDiamond BarCity/Community50,86214,146

Grand Total: 50,862 14,146 27.81 % Low/Mod

#### Identification

Project No.: 601967-18 Jurisdiction: Diamond Bar

Project Title: Service Center for Independent Life (SCIL) Youth Leadership Workshop

Operating Agency: City of Diamond Bar Subrecipient Type: Participating City

Eligibility

Activity Code: 05 Public Services (General)

Eligibility Citation: 570.201(e)

National Objective: LMC Low/Mod Limited Clientele

**Natl. Obj. Citation** 570.208(a)(2) (i)(B)

Performance Measurements

Objective: Suitable Living Environment
Outcome: Availability/Accessibility

Goals and Measurements

Priority Need: CD - Public Services
Proposed Accomplishments (Quantity): 24
Performance Indicator: People (General)

**Funding** 

HUD Formula Grant Funding Source: CDBG Amount: \$10,000

**Project Summary** 

This new program provides for an 8-week Youth Leadership Workshop for students with disabilities between the ages of 16 to 24 years old and their families to transition from high school to post-secondary education and/or employment.

Location

Name: Diamond Bar City Hall Annex

Address: 21810 Copley Dr.

City: Diamond Bar ZIP: 91765

Service Area

RegionTypePopulationLow/Mod PopDiamond BarCity/Community50,86214,146

Grand Total: 50,862 14,146 27.81 % Low/Mod

#### Identification

Project No.: 601968-18 Jurisdiction: Diamond Bar

Project Title: FY 2018-2019 Area 6 Residential Neighborhood ADA Curb Ramps Improvements

Operating Agency: City of Diamond Bar Subrecipient Type: Participating City

Eligibility

Activity Code: 03L Sidewalks

Eligibility Citation: 570.201(c)

National Objective: LMC Low/Mod Limited Clientele

**Natl. Obj. Citation** 570.208(a)(2) (ii)(A)

Performance Measurements

Objective: Suitable Living Environment
Outcome: Availability/Accessibility

Goals and Measurements

Priority Need: Special Needs/Non-

Homeless

Proposed Accomplishments (Quantity): 4,127 Performance Indicator: People (General)

**Funding** 

**HUD Formula Grant Funding Source:** CDBG **Amount:** \$208,026

#### **Project Summary**

This new project provides elderly persons and severely disabled persons accessibility to existing sidewalks through the construction of curb ramps at various locations where no curb ramps or substandard curb ramps currently exist.

Location

Name: Diamond Bar City Hall Annex

Address: 21810 Copley Dr.

City: Diamond Bar ZIP: 91765

Service Area

 Region
 Type
 Population
 Low/Mod Pop

 4033.16 BG 1 Diamond Bar
 Block Groups
 2,040
 600

 4033.16 BG 2 Diamond Bar
 Block Groups
 2,810
 200

Grand Total: 4,850 800 16.49 % Low/Mod

#### Identification

**Project No.:** D96904-18 **Jurisdiction:** Diamond Bar

Project Title: Senior Programming
Operating Agency: City of Diamond Bar
Subrecipient Type: Participating City

**Eligibility** 

Activity Code: 05A Senior Services

Eligibility Citation: 570.201(e)

National Objective: LMC Low/Mod Limited Clientele

**Natl. Obj. Citation** 570.208(a)(2) (i)(A)

Performance Measurements

Objective: Suitable Living Environment
Outcome: Availability/Accessibility

Goals and Measurements

Priority Need: CD - Senior Programs
Proposed Accomplishments (Quantity): 600
Performance Indicator: People (General)

Funding

HUD Formula Grant Funding Source: CDBG Amount: \$20,044

**Project Summary** 

This continuing program provides activities and programming for seniors, 55 years of age and older, in the City of Diamond Bar. Activities include: senior excursions, information and referral, physical mobility classes, nutrition classes, seminars, arts and crafts, game days and special events.

Location

Name: Diamond Bar Senior Center

Address: 1600 Grand Ave.

City: Diamond Bar ZIP: 91765

Service Area

RegionTypePopulationLow/Mod PopDiamond BarCity/Community50,86214,146

Grand Total: 50,862 14,146 27.81 % Low/Mod

## Duarte

#### Identification

Project No.: 601958-18 Jurisdiction: Duarte

Project Title: Installation of ADA Curb Ramps FY 2018-2019

Operating Agency: City of Duarte
Subrecipient Type: Participating City

Eligibility

Activity Code: 03L Sidewalks

Eligibility Citation: 570.201(c)

National Objective: LMC Low/Mod Limited Clientele

**Natl. Obj. Citation** 570.208(a)(2) (ii)(A)

Performance Measurements

Objective: Suitable Living Environment
Outcome: Availability/Accessibility

Goals and Measurements

Priority Need: Special Needs/Non-

Homeless

Proposed Accomplishments (Quantity): 2,426 Performance Indicator: People (General)

**Funding** 

HUD Formula Grant Funding Source: CDBG Amount: \$50,000

## **Project Summary**

This new project will remove architectural and material barriers by installing new curb ramps and grading existing curb ramps within residential areas along Duarte Road at Warrington, Bradbury, and Broadland to create unobstructed paths of travel for elderly and/or severely disabled adults.

### Service Area

Grand Total:		2,620	1,550	59.16 % Low/Mod
4301.02 BG 2 Duarte	Block Groups	1,230	820	
4301.02 BG 1 Duarte	Block Groups	1,390	730	
Region	Type	Population	Low/Mod Pop	

# El Segundo

#### Identification

Project No.: 601959-18 Jurisdiction: El Segundo

Project Title: Installation of Curb Ramps - FY2018- 2019

Operating Agency: City of El Segundo
Subrecipient Type: Participating City

Eligibility

Activity Code: 03L Sidewalks

**Eligibility Citation:** 570.201(c)

National Objective: LMC Low/Mod Limited Clientele

**Natl. Obj. Citation** 570.208(a)(2) 570.208(a)(

Performance Measurements

Objective: Suitable Living Environment
Outcome: Availability/Accessibility

Goals and Measurements

Priority Need: Special Needs/Non-

Homeless

Proposed Accomplishments (Quantity): 895 Performance Indicator: People (General)

**Funding** 

HUD Formula Grant Funding Source: CDBG Amount: \$53,608

## **Project Summary**

This new project removes architectural and material barriers through the construction of new or the reconstruction of approximately twelve to fifteen deteriorated curb ramps to allow unobstructed paths of travel and mobility for elderly and severely disabled adults within residential areas of the City of El Segundo.

#### Service Area

RegionTypePopulationLow/Mod PopEl SegundoCity/Community16,5404,735

Grand Total: 16,540 4,735 28.63 % Low/Mod

## **Hawaiian Gardens**

#### Identification

Project No.: 601978-18 Jurisdiction: Hawaiian Gardens
Project Title: Street Improvements at Tilbury Street & 223rd Street FY18-19

Operating Agency: City of Hawaiian Gardens

Subrecipient Type: Participating City

**Eligibility** 

Activity Code: 03K Street Improvements

**Eligibility Citation:** 570.201(c)

National Objective: LMA Low/Mod Area

**Natl. Obj. Citation** 570.208(a)(1)

Performance Measurements

Objective: Suitable Living Environment

Outcome: Sustainability

Goals and Measurements

Priority Need: CD - Infrastructure

Proposed Accomplishments (Quantity): 4,995 Performance Indicator: People (General)

Funding

HUD Formula Grant Funding Source: CDBG Amount: \$117,516

### **Project Summary**

This new project provides for the repairs to deteriorated gutters, removal of material barriers, installation of ADA compliant curb ramps, repairs to cracked and uneven sidewalks, and reconstruction of cracked and damaged streets.

## Service Area

Region	<u>Type</u> Po	<u>opulation</u>	Low/Mod Pop	
5551.02 BG 2 Hawaiian Gardens	Block Groups	1,175	878	
5552.11 BG 2 Hawaiian Gardens	Block Groups	360	110	
5552.11 BG 3 Hawaiian Gardens	Block Groups	3,460	2,645	
Grand Total:		4,995	3,633	72.73 % Low/Mod

#### Identification

Project No.: D97254-18 Jurisdiction: Hawaiian Gardens

Project Title: Neighborhood Clean-Up Program

Operating Agency: City of Hawaiian Gardens

Subrecipient Type: Participating City

Eligibility

Activity Code: 05V Neighborhood Cleanups

Eligibility Citation: 570.201(e)

National Objective: LMA Low/Mod Area

Natl. Obj. Citation 570.208(a)(1) (i)

Performance Measurements

Objective: Suitable Living Environment

Outcome: Sustainability

Goals and Measurements

Priority Need: CD - Public Services
Proposed Accomplishments (Quantity): 11,938

Performance Indicator: People (General)

Funding

HUD Formula Grant Funding Source: CDBG Amount: \$20,738

## **Project Summary**

This program provides funds for two (2)neighborhood clean-up activities in the predominately low- and moderate-income areas in the City of Hawaiian Gardens. This program supports the Code Enforcement Program in offering a means for residents to correct code violations through the neighborhood clean-up.

### Service Area

RegionTypePopulationLow/Mod PopHawaiian GardensCity/Community13,6558,993

Grand Total: 13,655 8,993 65.86 % Low/Mod

## Hermosa Beach

#### Identification

Project No.: 601971-18 Jurisdiction: Hermosa Beach

Project Title: ADA Sidewalks and Access Ramps

Operating Agency: City of Hermosa Beach
Subrecipient Type: Participating City

Eligibility

Activity Code: 03L Sidewalks

Eligibility Citation: 570.201(c)

National Objective: LMC Low/Mod Limited Clientele

**Natl. Obj. Citation** 570.208(a)(2) LMC

Performance Measurements

Objective: Suitable Living Environment
Outcome: Availability/Accessibility

Goals and Measurements

Priority Need: Special Needs/Non-

Homeless

Proposed Accomplishments (Quantity): 1,183 Performance Indicator: People (General)

**Funding** 

**HUD Formula Grant Funding Source:** CDBG **Amount:** \$117,455

## **Project Summary**

This new project provides clear paths of travel along Prospect Avenue where no curb ramps currently exist or the reconstruction of deteriorated curb ramps is necessary to allow for clear passage by elderly and severely disabled adult residents of Hermosa Beach. Approximately 12 ramps will be improved.

Service Area

RegionTypePopulationLow/Mod PopHermosa BeachCity/Community19,1455,170

Grand Total: 19,145 5,170 27.00 % Low/Mod

# La Canada Flintridge

#### Identification

Project No.: 600753-18 Jurisdiction: La Canada Flintridge

Project Title: Residential Rehabilitation Project
Operating Agency: City of La Canada Flintridge

Subrecipient Type: Participating City

**Eligibility** 

Activity Code: 14A Rehabilitation: Single-Unit Residential

Eligibility Citation: 570.202

National Objective: LMH Low/Mod Housing

**Natl. Obj. Citation** 570.208(a)(3)

Performance Measurements

Objective: Decent Housing
Outcome: Affordability

Goals and Measurements

Priority Need: Housing

Proposed Accomplishments (Quantity): 2
Performance Indicator: Housing Units

Funding

HUD Formula Grant Funding Source: CDBG Amount: \$40,749

**Project Summary** 

This continuing Residential Rehabilitation program funds grants up to \$15,000 each to income eligible owner-occupied single-family dwellings to assist with repair and rehabilitation work.

Location

Name: La Canada Flintridge City Hall

Address: 1327 Foothill Blvd.

City: La Canada Flintridge ZIP: 91011

Service Area

RegionTypePopulationLow/Mod PopLa Canada FlintridgeCity/Community21,3843,858

Grand Total: 21,384 3,858 18.04 % Low/Mod

#### Identification

Project No.: D98662-18 Jurisdiction: La Canada Flintridge

Project Title: Sewer Connection Subsidies

Operating Agency: City of La Canada Flintridge

Subrecipient Type: Participating City

**Eligibility** 

Activity Code: 14A Rehabilitation: Single-Unit Residential

**Eligibility Citation:** 570.202

National Objective: LMH Low/Mod Housing

**Natl. Obj. Citation** 570.208(a)(3)

Performance Measurements

Objective: Decent Housing
Outcome: Affordability

Goals and Measurements

Priority Need: Housing

Proposed Accomplishments (Quantity): 1
Performance Indicator: Housing Units

Funding

HUD Formula Grant Funding Source: CDBG Amount: \$17,464

**Project Summary** 

This continuing program provides grants up to \$12,000 to income eligible homeowners for plumbing retrofit and hardscape construction costs associated with the connection of single-family residences to sewer lines.

Location

Name: La Canada Flintridge City Hall

Address: 1327 Foothill Blvd.

City: La Canada Flintridge ZIP: 91011

Service Area

RegionTypePopulationLow/Mod PopLa Canada FlintridgeCity/Community21,3843,858

Grand Total: 21,384 3,858 18.04 % Low/Mod

## La Mirada

#### Identification

Project No.: 600507-18 Jurisdiction: La Mirada

Project Title: Senior Services Program
Operating Agency: City of La Mirada
Subrecipient Type: Participating City

**Eligibility** 

Activity Code: 05A Senior Services

Eligibility Citation: 570.201(e)

National Objective: LMC Low/Mod Limited Clientele

Natl. Obj. Citation 570.208(a)(2) (i)(A)

Performance Measurements

Objective: Suitable Living Environment
Outcome: Availability/Accessibility

Goals and Measurements

Priority Need: CD - Senior Programs
Proposed Accomplishments (Quantity): 140
Performance Indicator: People (General)

Funding

HUD Formula Grant Funding Source: CDBG Amount: \$33,496

**Project Summary** 

This continuing senior services program provides a Tax Assistance Program from February through April and a monthly referral program called Helping Hands Program for senior citizens, 55 years of age and older.

Location

Name: La Mirada Activity Center Address: 13810 La Mirada Blvd

City: La Mirada ZIP: 90638

Service Area

RegionTypePopulationLow/Mod PopLa MiradaCity/Community46,16016,855

Grand Total: 46,160 16,855 36.51 % Low/Mod

#### Identification

Project No.: 600671-18 Jurisdiction: La Mirada
Project Title: Foster Park Residential Code Enforcement Program

Operating Agency: City of La Mirada Subrecipient Type: Participating City

Eligibility

Activity Code: 15 Code Enforcement

Eligibility Citation: 570.202(c)

National Objective: SBA Slum/Blight Area

Natl. Obj. Citation 570.208(b)(1) (i)(ii)(iii

Performance Measurements

Objective: Suitable Living Environment

Outcome: Sustainability

Goals and Measurements

Priority Need: Housing

Proposed Accomplishments (Quantity): 205
Performance Indicator: Housing Units

Funding

HUD Formula Grant Funding Source: CDBG Amount: \$65,000

## **Project Summary**

This continuing code enforcement program aids in arresting slum and blighted conditions within the Foster Park Residential Project Area 4. This program is operated in tandem with the City's CDBG-funded Housing Rehabilitation program.

#### Location

Name: La Mirada City Hall
Address: 13700 La Mirada Blvd.

City: La Mirada ZIP: 90638

### Service Area

Grand Total: 5,570 3,185 57.18 %	
5041.01 BG 3 La Mirada Block Groups 895 350	
5041.01 BG 2 La Mirada Block Groups 1,815 1,110	
Region         Type         Population         Low/Mod Pop           5041.01 BG 1 La Mirada         Block Groups         2,860         1,725	

#### Identification

Project No.: D96288-18 Jurisdiction: La Mirada

Project Title: Housing Rehabilitation
Operating Agency: City of La Mirada
Subrecipient Type: Participating City

**Eligibility** 

Activity Code: 14A Rehabilitation: Single-Unit Residential

**Eligibility Citation:** 570.202

National Objective: LMH Low/Mod Housing

**Natl. Obj. Citation** 570.208(a)(3)

Performance Measurements

Objective: Decent Housing
Outcome: Affordability

Goals and Measurements

Priority Need: Housing

Proposed Accomplishments (Quantity): 8
Performance Indicator: Housing Units

Funding

HUD Formula Grant Funding Source: CDBG Amount: \$249,350

**Project Summary** 

This continuing program provides grants and low-interest deferred loans to rehabilitate or correct code violations for single-family residences and mobile homes of qualified low-income home owners within the City of La Mirada.

Location

Name: La Mirada City Hall
Address: 13700 La Mirada Blvd.

City: La Mirada ZIP: 90638

Service Area

 Region
 Type
 Population
 Low/Mod Pop

 La Mirada
 City/Community
 45,156
 10,209

Grand Total: 45,156 10,209 22.61 % Low/Mod

## La Puente

#### Identification

Project No.: 601490-18 Jurisdiction: La Puente

Project Title: Code Enforcement Program

Operating Agency: City of La Puente Subrecipient Type: Participating City

Eligibility

Activity Code: 15 Code Enforcement

**Eligibility Citation:** 570.202(c)

National Objective: LMA Low/Mod Area

Natl. Obj. Citation 570.208(a)(1) (i)

Performance Measurements

Objective: Suitable Living Environment

Outcome: Sustainability

Goals and Measurements

Priority Need: Housing

Proposed Accomplishments (Quantity): 37,901
Performance Indicator: People (General)

Funding

HUD Formula Grant Funding Source: CDBG Amount: \$180,000

## **Project Summary**

This continuing program targets low- and moderate-income residential areas of the City of La Puente which have been deemed deteriorating to identify code deficiencies as they relate to planning, zoning, health and safety, and substandard housing issues to aid in arresting the decline of the area. This program together with the City's Housing Rehabilitation program is expected to arrest the decline of the area.

#### Service Area

Region 4069.01 La Puente	<u>Type</u> Census Tract	Population 775	Low/Mod Pop 672	
4069.02 La Puente	Census Tract	322	180	
4071.01 La Puente	Census Tract	5,545	3,755	
4071.02 La Puente	Census Tract	5,725	3,880	
4072.00 La Puente	Census Tract	7,260	5,015	
4073.01 La Puente	Census Tract	892	568	
4075.01 La Puente	Census Tract	1,907	1,290	
4076.01 La Puente	Census Tract	4,385	2,335	
4076.02 La Puente	Census Tract	4,045	2,315	
4077.01 La Puente	Census Tract	5,295	3,900	
4077.02 BG 2 La Puente	Block Groups	1,750	895	
Grand Total:		37,901	24,805	65.45 % Low/Mod

#### Identification

Project No.: D96309-18 Jurisdiction: La Puente

Project Title: Senior Services
Operating Agency: City of La Puente
Subrecipient Type: Participating City

Eligibility

Activity Code: 05A Senior Services

Eligibility Citation: 570.201(e)

National Objective: LMC Low/Mod Limited Clientele

Natl. Obj. Citation 570.208(a)(2) (i)(A)

Performance Measurements

Objective: Suitable Living Environment
Outcome: Availability/Accessibility

Goals and Measurements

Priority Need: CD - Senior Programs
Proposed Accomplishments (Quantity): 100
Performance Indicator: People (General)

Funding

HUD Formula Grant Funding Source: CDBG Amount: \$49,256

**Project Summary** 

This continuing project offers various programs, activities, and other services such as field trips, computer classes, aerobics, income-tax counseling, and legal advice to seniors, 55 years of age and older, at the La Puente Senior Citizen Center.

Location

Name: La Puente Senior Citizen Center

Address: 16001 E Main St

City: La Puente ZIP: 91744

Service Area

 Region
 Type
 Population
 Low/Mod Pop

 La Puente
 City/Community
 42,892
 27,089

Grand Total: 42,892 27,089 63.16 % Low/Mod

#### Identification

Project No.: D97301-18 Jurisdiction: La Puente

Project Title: Housing Rehabilitation-Single Unit

Operating Agency: City of La Puente
Subrecipient Type: Participating City

Eligibility

Activity Code: 14A Rehabilitation: Single-Unit Residential

**Eligibility Citation:** 570.202

National Objective: LMH Low/Mod Housing

**Natl. Obj. Citation** 570.208(a)(3)

Performance Measurements

Objective: Decent Housing
Outcome: Affordability

Goals and Measurements

Priority Need: Housing

Proposed Accomplishments (Quantity): 15
Performance Indicator: Housing Units

Funding

HUD Formula Grant Funding Source: CDBG Amount: \$229,672

## **Project Summary**

This continuing project provides grants to rehabilitate single-family homes owned and occupied by low- and moderate-income households. Qualified recipients are also eligible to receive an additional grant to be used for asbestos and/or lead testing, abatement and abatement clearance monitoring, if required.

### Service Area

 Region
 Type
 Population
 Low/Mod Pop

 La Puente
 City/Community
 42,892
 27,089

Grand Total: 42,892 27,089 63.16 % Low/Mod

## La Verne

#### Identification

Project No.: 602008-18 Jurisdiction: La Verne

Project Title: ADA Sidewalk Repairs (FY2018-19)

Operating Agency: City of La Verne
Subrecipient Type: Participating City

Eligibility

Activity Code: 03L Sidewalks

Eligibility Citation: 570.201(c)

National Objective: LMC Low/Mod Limited Clientele

Natl. Obj. Citation 570.208(a)(2) (ii)(A)

Performance Measurements

Objective: Suitable Living Environment
Outcome: Availability/Accessibility

Goals and Measurements

Priority Need: Special Needs/Non-

Homeless

Proposed Accomplishments (Quantity): 3,990 Performance Indicator: People (General)

**Funding** 

HUD Formula Grant Funding Source: CDBG Amount: \$58,000

## **Project Summary**

This new project provides for the removal of architectural and material barriers from residential sidewalks to provide unobstructed paths of travel for elderly and disabled adults.

Service Area

RegionTypePopulationLow/Mod PopLa VerneCity/Community28,0409,711

Grand Total: 28,040 9,711 34.63 % Low/Mod

#### Identification

Project No.: D96318-18 Jurisdiction: La Verne

Project Title: Senior Hot Lunch Program

Operating Agency: City of La Verne
Subrecipient Type: Participating City

Eligibility

Activity Code: 05A Senior Services

Eligibility Citation: 570.201(e)

National Objective: LMC Low/Mod Limited Clientele

Natl. Obj. Citation 570.208(a)(2) (i)(A)

Performance Measurements

Objective: Suitable Living Environment
Outcome: Availability/Accessibility

Goals and Measurements

Priority Need: CD - Senior Programs
Proposed Accomplishments (Quantity): 150
Performance Indicator: People (General)

**Funding** 

**HUD Formula Grant Funding Source:** CDBG **Amount:** \$19,950

**Project Summary** 

This continuing program serves hot lunch meals to elderly persons, 60 years of age and older on weekdays and at the La Verne Community Center.

Location

Name: La Verne Community Center

Address: 3680 D St.

City: La Verne ZIP: 91750

Service Area

RegionTypePopulationLow/Mod PopLa VerneCity/Community28,0409,711

Grand Total: 28,040 9,711 34.63 % Low/Mod

## Lawndale

#### Identification

Project No.: 601966-18 Jurisdiction: Lawndale

Project Title: Grevillea Avenue Street Resurfacing

Operating Agency: City of Lawndale Subrecipient Type: Participating City

Eligibility

Activity Code: 03K Street Improvements

**Eligibility Citation:** 570.201(c)

National Objective: LMA Low/Mod Area

Natl. Obj. Citation 570.208(a)(1) (i)

Performance Measurements

Objective: Suitable Living Environment

Outcome: Sustainability

Goals and Measurements

Priority Need: CD - Infrastructure

Proposed Accomplishments (Quantity): 2,955 Performance Indicator: People (General)

Funding

HUD Formula Grant Funding Source: CDBG Amount: \$287,107

## **Project Summary**

This project will consist of approximately 2,550 linear feet of street improvements including new asphalt, saw cutting, removal, and reconstruction of curb & gutters, reconstruction of curb ramps, reconstruction of driveway approaches, reconstruction of sidewalk, adjusting utility covers to grade, and pavement striping.

### Service Area

Region	<u>Type</u>	<u>Population</u>	Low/Mod Pop	
6039.00 BG 3 Lawndale	Block Groups	985	740	
6039.00 BG 4 Lawndale	Block Groups	1,970	1,055	
Grand Total:		2,955	1,795	60.74 % Low/Mod

#### Identification

Project No.: D96349-18 Jurisdiction: Lawndale

Project Title: Senior Activities
Operating Agency: City of Lawndale
Subrecipient Type: Participating City

Eligibility

Activity Code: 05A Senior Services

Eligibility Citation: 570.201(e)

National Objective: LMC Low/Mod Limited Clientele

Natl. Obj. Citation 570.208(a)(2) (i)(A)

Performance Measurements

Objective: Suitable Living Environment
Outcome: Availability/Accessibility

Goals and Measurements

Priority Need: CD - Senior Programs
Proposed Accomplishments (Quantity): 175
Performance Indicator: People (General)

Funding

**HUD Formula Grant Funding Source:** CDBG **Amount:** \$45,590

## **Project Summary**

This continuing program provides a hot lunch meal program for City of Lawndale senior residents, age 55 and over. The program is conducted Monday through Friday at the City's Community Center.

## Service Area

RegionTypePopulationLow/Mod PopLawndaleCity/Community32,45520,830

Grand Total: 32,455 20,830 64.18 % Low/Mod

## Lomita

#### Identification

Project No.: 601884-18 Jurisdiction: Lomita
Project Title: Job Creation and Business Incentive Loan Program

Operating Agency: City of Lomita

Subrecipient Type: Participating City

Eligibility

Activity Code: 18A ED Direct: Direct Financial Assistance to For Profit Business

Eligibility Citation: 570.203(b)

National Objective: LMJ Low/Mod Jobs

Natl. Obj. Citation 570.208(a)(4) (i)

Performance Measurements

Objective: Creating Economic Opportunity
Outcome: Availability/Accessibility

Goals and Measurements

Priority Need: CD - Economic

Development

Proposed Accomplishments (Quantity): 1

Performance Indicator: Jobs

**Funding** 

HUD Formula Grant Funding Source: CDBG Amount: \$20,000

## **Project Summary**

This new program provides forgivable commercial rehabilitation loans to businesses within the City of Lomita for the purpose of creating permanent jobs that will be made available for low-and moderate-income individuals.

### Service Area

 Region
 Type
 Population
 Low/Mod Pop

 Lomita
 City/Community
 21,234
 8,839

Grand Total: 21,234 8,839 41.63 % Low/Mod

#### Identification

Project No.: 601885-18 Jurisdiction: Lomita

Project Title: Business Assistance Program

Operating Agency: City of Lomita

Subrecipient Type: Participating City

Eligibility

Activity Code: 18B ED Direct: Technical Assistance

Eligibility Citation: 570.203(b)

National Objective: LMJ Low/Mod Jobs

Natl. Obj. Citation 570.208(a)(4) (vi)(C)

Performance Measurements

Objective: Creating Economic Opportunity

Outcome: Availability/Accessibility

Goals and Measurements

Priority Need: CD - Economic

Development

Proposed Accomplishments (Quantity): 1

Performance Indicator: Jobs

**Funding** 

HUD Formula Grant Funding Source: CDBG Amount: \$20,000

## **Project Summary**

This program provides technical assistance to business owners through one-on-one consultations to assist with expansion, explain City requirements, facilitate the processing of applications for permits, licenses and fees.

#### Service Area

RegionTypePopulationLow/Mod PopLomitaCity/Community21,2348,839

Grand Total: 21,234 8,839 41.63 % Low/Mod

#### Identification

Project No.: D96361-18 Jurisdiction: Lomita

Project Title: Residential Rehabilitation

Operating Agency: City of Lomita
Subrecipient Type: Participating City

Eligibility

Activity Code: 14A Rehabilitation: Single-Unit Residential

Eligibility Citation: 570.202

National Objective: LMH Low/Mod Housing

**Natl. Obj. Citation** 570.208(a)(3)

Performance Measurements

Objective: Decent Housing
Outcome: Affordability

Goals and Measurements

Priority Need: Housing

Proposed Accomplishments (Quantity): 8
Performance Indicator: Housing Units

Funding

HUD Formula Grant Funding Source: CDBG Amount: \$67,071

## **Project Summary**

This continuing project provides grants and loans to eligible owner-occupied residential property homeowners including mobile homes, that are in need of major and emergency repairs to correct substandard property conditions, code violations, seismic retrofits, and address lead-based paint and asbestos hazards.

## Service Area

Region	<u> 1ype</u>	Population	Low/Mod Pop	
Lomita	City/Community	21,234	8,839	

Grand Total: 21,234 8,839 41.63 % Low/Mod

#### Identification

Project No.: D96370-18 Jurisdiction: Lomita

Project Title: Lifeline Personal Response System

Operating Agency: City of Lomita

Subrecipient Type: Participating City

Eligibility

Activity Code: 05A Senior Services

**Eligibility Citation:** 570.201(e)

National Objective: LMC Low/Mod Limited Clientele

Natl. Obj. Citation 570.208(a)(2) (i)(A)

Performance Measurements

Objective: Suitable Living Environment
Outcome: Availability/Accessibility

Goals and Measurements

Priority Need: CD - Senior Programs
Proposed Accomplishments (Quantity): 25
Performance Indicator: People (General)

Funding

HUD Formula Grant Funding Source: CDBG Amount: \$18,189

## **Project Summary**

This continuing project provides medically high-risk senior citizens, age 55 and older, and/or severely disabled adult persons with electronic home based devices which allow them to alert the hospital in the event of an emergency, even if they cannot reach or operate a telephone.

### Service Area

 Region
 Type
 Population
 Low/Mod Pop

 Lomita
 City/Community
 21,234
 8,839

Grand Total: 21,234 8,839 41.63 % Low/Mod

## Malibu

#### Identification

Project No.: D96926-18 Jurisdiction: Malibu

Project Title: Day Labor Exchange and Job Referral

Operating Agency: City of Malibu

Subrecipient Type: Participating City

Eligibility

Activity Code: 05H Employment Training

Eligibility Citation: 570.201(e)

National Objective: LMC Low/Mod Limited Clientele

**Natl. Obj. Citation** 570.208(a)(2) (i)(B)

Performance Measurements

Objective: Suitable Living Environment
Outcome: Availability/Accessibility

Goals and Measurements

Priority Need: CD - Public Services
Proposed Accomplishments (Quantity): 300
Performance Indicator: People (General)

Funding

HUD Formula Grant Funding Source: CDBG Amount: \$6,839

## **Project Summary**

This continuing program provides services to low- and moderate-income day workers at a centralized location used for labor outsourcing. It also provides services including registering for a Photo ID, bilingual assistance with hiring, a bilingual tutoring program, work lottery, daily lunches, sanitary facilities, and telephone and message access related to work.

#### Location

Name: Malibu Day Labor Hiring Site
Address: 23595 Civic Center Way

City: Malibu ZIP: 90265

#### Service Area

Region 8004.06 Unincorporated - Santa Monica Mountains	<u>Type</u> Census Tract	Population 1,031	Low/Mod Pop 186	
8004.10 Unincorporated - Santa Monica Mountains	Census Tract	758	132	
8005.04 Unincorporated - Santa Monica Mountains	Census Tract	1,100	292	
8005.06 Unincorporated - Santa Monica Mountains	Census Tract	2,299	303	
Malibu	City/Community	10,373	2,053	
Grand Total:		15,561	2,966	19.06 % Low/Mod

## Manhattan Beach

#### Identification

Project No.: 601962-18 Jurisdiction: Manhattan Beach

Project Title: Installation of ADA Access Ramps, Cycle 3

Operating Agency: City of Manhattan Beach

Subrecipient Type: Participating City

Eligibility

Activity Code: 03L Sidewalks

Eligibility Citation: 570.201(c)

National Objective: LMC Low/Mod Limited Clientele

Natl. Obj. Citation 570.208(a)(2) 570.208(a)(

Performance Measurements

Objective: Suitable Living Environment
Outcome: Availability/Accessibility

Goals and Measurements

Priority Need: Special Needs/Non-

Homeless

Proposed Accomplishments (Quantity): 1,679 Performance Indicator: People (General)

**Funding** 

**HUD Formula Grant Funding Source**: CDBG **Amount**: \$99,323

## **Project Summary**

This new project will remove architectural and material barriers to provide unobstructed paths of travel for elderly and severely disabled adults by installing curb ramps where none exist and reconstructing curb ramps that are too steep, deteriorated, not wide enough, or create other accessibility barriers.

#### Service Area

 Region
 Type
 Population
 Low/Mod Pop

 Manhattan Beach
 City/Community
 34,875
 5,335

Grand Total: 34,875 5,335 15.30 % Low/Mod

# Maywood

#### Identification

Project No.: 600791-18 Jurisdiction: Maywood

Project Title: Code Enforcement
Operating Agency: City of Maywood
Subrecipient Type: Participating City

**Eligibility** 

Activity Code: 15 Code Enforcement

Eligibility Citation: 570.202(c)

National Objective: LMA Low/Mod Area

Natl. Obj. Citation 570.208(a)(1) (i)

Performance Measurements

Objective: Suitable Living Environment

Outcome: Sustainability

Goals and Measurements

Priority Need: Housing

Proposed Accomplishments (Quantity): 25,063
Performance Indicator: People (General)

**Funding** 

HUD Formula Grant Funding Source: CDBG Amount: \$150,000

#### **Project Summary**

This continuing code enforcement project aids in arresting the decline of primarily residential, low- and moderate-income areas which have been deemed deteriorating or deteriorated. The service area includes aging housing stock, significant accumulation of abandoned vehicles and debris, overgrown weeds, and unsafe and illegal additions. This program is being operated in tandem with the Graffiti Removal Program to assist in arresting the decline of the area.

#### Service Area

Region	<u>Type</u>	<u>Population</u>	Low/Mod Pop
5333.00 BG 1 Maywood	Block Groups	558	420
5333.00 BG 2 Maywood	Block Groups	2,575	1,820
5334.01 BG 1 Maywood	Block Groups	3,235	2,340
5334.01 BG 2 Maywood	Block Groups	795	640
5334.01 BG 3 Maywood	Block Groups	1,505	1,000
5334.02 BG 1 Maywood	Block Groups	2,180	1,870
5334.02 BG 2 Maywood	Block Groups	1,690	1,145
5334.03 BG 1 Maywood	Block Groups	1,925	1,440
5334.03 BG 2 Maywood	Block Groups	785	525
5337.01 BG 1 Maywood	Block Groups	1,610	1,375
5337.01 BG 2 Maywood	Block Groups	2,130	1,810
5337.02 BG 1 Maywood	Block Groups	2,325	2,105
5337.02 BG 2 Maywood	Block Groups	1,240	640

5337.03 BG 1 Maywood Block Groups 1,605 1,410 5337.03 BG 2 Maywood Block Groups 905 620 **Grand Total:** 

25,063

19,160 76.45 % Low/Mod

Thursday, April 12, 2018 210

#### Identification

Project No.: 601410-18 Jurisdiction: Maywood

Project Title: Graffiti Removal Program
Operating Agency: City of Maywood
Subrecipient Type: Participating City

Eligibility

Activity Code: 05I Crime Awareness/Prevention

Eligibility Citation: 570.201(e)

National Objective: LMA Low/Mod Area

Natl. Obj. Citation 570.208(a)(1) (i)

Performance Measurements

Objective: Suitable Living Environment

Outcome: Sustainability

Goals and Measurements

Priority Need: CD - Anti-Crime

Proposed Accomplishments (Quantity): 25,063
Performance Indicator: People (General)

**Funding** 

HUD Formula Grant Funding Source: CDBG Amount: \$54,160

#### **Project Summary**

This continuing program provides funding for the removal of graffiti from public rights-of-way areas and on private property where graffiti is visible from the public right-of-way. Graffiti removal takes place in the primarily residential low- and moderate-income areas of the City of Maywood.

#### Service Area

Region	<u>Type</u>	<u>Population</u>	Low/Mod Pop
5333.00 BG 1 Maywood	Block Groups	558	420
5333.00 BG 2 Maywood	Block Groups	2,575	1,820
5334.01 BG 1 Maywood	Block Groups	3,235	2,340
5334.01 BG 2 Maywood	Block Groups	795	640
5334.01 BG 3 Maywood	Block Groups	1,505	1,000
5334.02 BG 1 Maywood	Block Groups	2,180	1,870
5334.02 BG 2 Maywood	Block Groups	1,690	1,145
5334.03 BG 1 Maywood	Block Groups	1,925	1,440
5334.03 BG 2 Maywood	Block Groups	785	525
5337.01 BG 1 Maywood	Block Groups	1,610	1,375
5337.01 BG 2 Maywood	Block Groups	2,130	1,810
5337.02 BG 1 Maywood	Block Groups	2,325	2,105
5337.02 BG 2 Maywood	Block Groups	1,240	640
5337.03 BG 1 Maywood	Block Groups	1,605	1,410

5337.03 BG 2 Maywood Block Groups 905 620

Grand Total: 25,063 19,160 76.45 % Low/Mod

#### Identification

Project No.: 601970-18 Jurisdiction: Maywood

Project Title: Sewer Repair (FY2018-19)

Operating Agency: City of Maywood Subrecipient Type: Participating City

Eligibility

Activity Code: 03J Water/Sewer Improvements

Eligibility Citation: 570.201

National Objective: LMA Low/Mod Area

Natl. Obj. Citation 570.208(a)(1) (i)

Performance Measurements

Objective: Suitable Living Environment

Outcome: Sustainability

Goals and Measurements

Priority Need: CD - Infrastructure

Proposed Accomplishments (Quantity): 25,218
Performance Indicator: People (General)

**Funding** 

HUD Formula Grant Funding Source: CDBG Amount: \$156,913

#### **Project Summary**

This new project involves the repair, replacement and upgrade of the outdated sewer system within the City to alleviate hazardous conditions and the intrusion of contaminants into adjoining substructures as well as damage to the existing groundwater system in the City of Maywood.

#### Service Area

 Region
 Type
 Population
 Low/Mod Pop

 Maywood
 City/Community
 25,218
 19,220

Grand Total: 25,218 19,220 76.22 % Low/Mod

# Monrovia

#### Identification

Project No.: 600775-18 Jurisdiction: Monrovia

Project Title: Residential Preservation Grant

Operating Agency: City of Monrovia Subrecipient Type: Participating City

**Eligibility** 

Activity Code: 14A Rehabilitation: Single-Unit Residential

Eligibility Citation: 570.202

National Objective: LMH Low/Mod Housing

**Natl. Obj. Citation** 570.208(a)(3)

Performance Measurements

Objective: Decent Housing
Outcome: Affordability

Goals and Measurements

Priority Need: Housing

Proposed Accomplishments (Quantity): 10
Performance Indicator: Housing Units

**Funding** 

HUD Formula Grant Funding Source: CDBG Amount: \$68,241

#### **Project Summary**

This continuing residential rehabilitation program provides grants up to \$12,500 to low- and moderate-income qualified single-family owner-occupied households in the City of Monrovia to eliminate substandard housing conditions and to promote property maintenance. The program also offers grants for projects designed to preserve the City of Monrovia's cultural heritage through the rehabilitation of historic homes.

**Location** 

Name: Monrovia City Hall Address: 415 S. Ivy Avenue

City: Monrovia ZIP: 91016

Service Area

RegionTypePopulationLow/Mod PopMonroviaCity/Community38,39516,894

Grand Total: 38,395 16,894 44.00 % Low/Mod

#### Identification

Project No.: D96422-18 Jurisdiction: Monrovia

Project Title: Code Enforcement: Neighborhood Preservation

Operating Agency: City of Monrovia Subrecipient Type: Participating City

Eligibility

Activity Code: 15 Code Enforcement

Eligibility Citation: 570.202(c)

National Objective: LMA Low/Mod Area

Natl. Obj. Citation 570.208(a)(1) (i)

Performance Measurements

Objective: Suitable Living Environment

Outcome: Sustainability

Goals and Measurements

Priority Need: Housing

Proposed Accomplishments (Quantity): 12,872
Performance Indicator: People (General)

**Funding** 

HUD Formula Grant Funding Source: CDBG Amount: \$159,230

#### **Project Summary**

This continuing code enforcement program aids in "Neighborhood Preservation" of 51% or greater low- and moderate-income residential areas within the City of Monrovia by targeting the elimination of blight, substandard housing, and promoting property maintenance. These program operates in tandem with the City's CDBG-funded Residential Preservation Grant program and the Monrovia Area Partnership.

#### Location

Name: Monrovia City Hall Address: 415 S. Ivy Avenue

City: Monrovia ZIP: 91016

#### Service Area

Region 4309.01 BG 3 Monrovia	<u>Type</u> Block Groups	Population 2,060	Low/Mod Pop 1,135	
4310.01 BG 2 Monrovia	Block Groups	1,590	900	
4310.01 BG 3 Monrovia	Block Groups	1,410	860	
4310.02 BG 1 Monrovia	Block Groups	1,300	720	
4311.00 BG 1 Monrovia	Block Groups	2,205	1,800	
4311.00 BG 2 Monrovia	Block Groups	875	648	
4311.00 BG 3 Monrovia	Block Groups	1,345	780	
4312.00 BG 1 Monrovia	Block Groups	932	535	
4312.00 BG 4 Monrovia	Block Groups	1,155	595	
Grand Total:		12,872	7,973	61.94 % Low/Mod

# Rancho Palos Verdes

#### Identification

Project No.: 601974-18 Jurisdiction: Rancho Palos Verdes

Project Title: ADA Access Improvements - Crosswalks in Area 9

Operating Agency: City of Rancho Palos Verdes

Subrecipient Type: Participating City

**Eligibility** 

Activity Code: 03L Sidewalks

Eligibility Citation: 570.201(c)

National Objective: LMC Low/Mod Limited Clientele

**Natl. Obj. Citation** 570.208(a)(2) (ii)(A)

Performance Measurements

Objective: Suitable Living Environment
Outcome: Availability/Accessibility

Goals and Measurements

Priority Need: Special Needs/Non-

Homeless

Proposed Accomplishments (Quantity): 4,140
Performance Indicator: People (General)

**Funding** 

**HUD Formula Grant Funding Source:** CDBG **Amount:** \$149,582

#### **Project Summary**

This new project provides for the removal of architectural and materials barriers through the removal of approximately ten (10) sidewalk curb barriers and construction of curb ramps conforming to Americans with Disabilities Act (ADA) standards at certain crosswalk locations within Area 9 in the City.

Location

Name: Rancho Palos Verdes City Hall

Address: 30940 Hawthorne Blvd

City: Rancho Palos Verdes ZIP: 90275

Service Area

RegionTypePopulationLow/Mod Pop6707.01 BG 1 Rancho Palos VerdesBlock Groups1,2824826707.01 BG 2 Rancho Palos VerdesBlock Groups1,740320

Grand Total: 3,022 802 26.54 % Low/Mod

# Rolling Hills Estates

#### Identification

Project No.: 601995-18 Jurisdiction: Rolling Hills Estates

Project Title: ADA Access Ramp & Sidewalk Improvements (Phase 5)

Operating Agency: City of Rolling Hills Estates

Subrecipient Type: Participating City

**Eligibility** 

Activity Code: 03L Sidewalks

Eligibility Citation: 570.201(c)

National Objective: LMC Low/Mod Limited Clientele

**Natl. Obj. Citation** 570.208(a)(2)

Performance Measurements

Objective: Suitable Living Environment
Outcome: Availability/Accessibility

Goals and Measurements

Priority Need: Special Needs/Non-

Homeless

Proposed Accomplishments (Quantity): 663
Performance Indicator: People (General)

**Funding** 

HUD Formula Grant Funding Source: CDBG Amount: \$21,876

#### **Project Summary**

This new project is Phase 5 of multi-phase activity to provide for the reconstruction of curb ramps and sidewalks that are missing or damaged and have created the existing architectural and material barriers in order to provide unobstructed paths of travel for elderly and severely disabled adult residents access throughout the City of Rolling Hills Estates.

#### Service Area

RegionTypePopulationLow/Mod PopRolling Hills EstatesCity/Community11,2581,516

Grand Total: 11,258 1,516 13.47 % Low/Mod

# San Dimas

#### Identification

Project No.: 601620-18 Jurisdiction: San Dimas

Project Title: Housing Rehabilitation
Operating Agency: City of San Dimas
Subrecipient Type: Participating City

**Eligibility** 

Activity Code: 14A Rehabilitation: Single-Unit Residential

Eligibility Citation: 570.202

National Objective: LMH Low/Mod Housing

Natl. Obj. Citation 570.208(a)(3)

Performance Measurements

Objective: Decent Housing
Outcome: Affordability

Goals and Measurements

Priority Need: Housing

Proposed Accomplishments (Quantity): 10
Performance Indicator: Housing Units

**Funding** 

HUD Formula Grant Funding Source: CDBG Amount: \$152,284

#### **Project Summary**

This continuing project provides grants and deferred loans for the rehabilitation of qualified single-family residences throughout the city. Beneficiaries are low-and moderate-income single-family owner or a tenant occupied home. Mobile home units affixed to a foundation and part of the City's permanent housing stock are only assisted through the grant program. This project assists in eliminating unhealthy and unsafe conditions, including but not limited to, asbestos, lead, mold and related building and health code deficiencies.

#### Service Area

Region	<u>Type</u>	<u>Population</u>	Low/Mod Pop
San Dimas	City/Community	28,201	10,456

Grand Total: 28,201 10,456 37.08 % Low/Mod

#### Identification

Project No.: 601695-18 Jurisdiction: San Dimas

Project Title: Youth Scholarship Program

Operating Agency: City of San Dimas Subrecipient Type: Participating City

Eligibility

Activity Code: 05 Public Services (General)

Eligibility Citation: 570.201(e)

National Objective: LMC Low/Mod Limited Clientele

Natl. Obj. Citation 570.208(a)(2) (i)(B)

Performance Measurements

Objective: Suitable Living Environment
Outcome: Availability/Accessibility

Goals and Measurements

Priority Need: CD - Public Services
Proposed Accomplishments (Quantity): 50
Performance Indicator: People (General)

**Funding** 

HUD Formula Grant Funding Source: CDBG Amount: \$10,000

#### **Project Summary**

This continuing program provides low- and moderate-income youth (ages 3-17) residing in the City of San Dimas the opportunity to participate in various year-round programs and activities such as dance classes, sports activities, swim classes, field trips, amusement park fees, etc. by subsidizing the program registration fees for eligible participants.

#### Service Area

RegionTypePopulationLow/Mod PopSAN DIMASCity/Community21,0008,775

Grand Total: 21,000 8,775 41.79 % Low/Mod

# San Fernando

#### Identification

Project No.: 601994-18 Jurisdiction: San Fernando

**Project Title:** San Fernando Road: Street, Curb, Gutter, and Ramp Rehab (FY2018-19)

Operating Agency: City of San Fernando Subrecipient Type: Participating City

**Eligibility** 

Activity Code: 03K Street Improvements

**Eligibility Citation:** 570.201(c)

National Objective: LMA Low/Mod Area

**Natl. Obj. Citation** 570.208(a)(1)

Performance Measurements

Objective: Suitable Living Environment

Outcome: Sustainability

Goals and Measurements

Priority Need: CD - Infrastructure

Proposed Accomplishments (Quantity): 1,455 Performance Indicator: People (General)

**Funding** 

HUD Formula Grant Funding Source: CDBG Amount: \$225,370

#### **Project Summary**

This new project includes street repaving, sidewalk repairs, curb and gutter repairs, driveway approach repairs, installation of access ramps, striping, and pavement markers along San Fernando Road between South Huntington Street and Kalisher Street within the primarily low- and moderate income City of San Fernando.

#### Service Area

Grand Total:		1,455	980	67.35 % Low/Mod
3203.00 BG 3 San Fernando	Block Groups	880	610	
3203.00 BG 2 San Fernando	Block Groups	575	370	
Region	Type	Population	Low/Mod Pop	

# San Gabriel

#### Identification

Project No.: 601969-18 Jurisdiction: San Gabriel

Project Title: Street Improvement Project Phase V

Operating Agency: City of San Gabriel Subrecipient Type: Participating City

Eligibility

Activity Code: 03K Street Improvements

Eligibility Citation: 570.201(c)

National Objective: LMA Low/Mod Area

Natl. Obj. Citation 570.208(a)(1) (i)

Performance Measurements

Objective: Suitable Living Environment

Outcome: Sustainability

Goals and Measurements

Priority Need: CD - Infrastructure

Proposed Accomplishments (Quantity): 4,370 Performance Indicator: People (General)

**Funding** 

HUD Formula Grant Funding Source: CDBG Amount: \$185,554

#### **Project Summary**

The new project provides for street improvements in designated low-and moderate-income residential areas. Streets identified for this project are Saxon Avenue from I-10 Del Mar Off Ramp to I-10 San Gabriel Blvd and on-ramp, Loftus Avenue from Del Mar to Alhambra Wash, Strathmore Avenue from Saxon to Marshall, Denton Avenue from I-10 to Marshall, Lafayette Street from Saxon to Marshall, and Glendon Way (rom Lafayette to California.

#### Location

Name: San Gabriel City Hall Address: 425 S Mission Dr

City: San Gabriel ZIP: 91778

#### Service Area

Region	<u>Type</u>	<u>Population</u>	Low/Mod Pop	
4814.02 BG 3 San Gabriel	Block Groups	1,280	845	
4823.01 BG 1 San Gabriel	Block Groups	635	565	
4823.01 BG 2 San Gabriel	Block Groups	1,090	630	
4823.01 BG 3 San Gabriel	Block Groups	1,365	1,025	
Grand Total:		4,370	3,065	70.14 % Low/Mod

#### Identification

Project No.: D96796-18 Jurisdiction: San Gabriel

Project Title: Code Enforcement Program

Operating Agency: City of San Gabriel Subrecipient Type: Participating City

Eligibility

Activity Code: 15 Code Enforcement

Eligibility Citation: 570.202(c)

National Objective: LMA Low/Mod Area

Natl. Obj. Citation 570.208(a)(1) (i)

Performance Measurements

Objective: Suitable Living Environment

Outcome: Sustainability

Goals and Measurements

Priority Need: Housing

Proposed Accomplishments (Quantity): 30,012 Performance Indicator: People (General)

**Funding** 

HUD Formula Grant Funding Source: CDBG Amount: \$88,000

#### **Project Summary**

This continuing Code Enforcement program works in 51% or greater low-and moderate-income residential areas of the City of San Gabriel to arrest the decline of identified deteriorating conditions, deteriorating areas and code deficiencies as they relate to Planning, Zoning, Health and Safety, and substandard housing issues. This program, together with the City's Graffiti Removal Program, addresses the deteriorating conditions in the target area. This program is 100% CDBG funded.

#### Location

Name: San Gabriel City Hall
Address: 425 S Mission Dr

City: San Gabriel ZIP: 91778

#### Service Area

Region 4801.02 BG 2 San Gabriel	<u>Type</u> Block Groups	Population 792	Low/Mod Pop 438
4811.01 BG 2 San Gabriel	Block Groups	2,155	1,540
4811.02 BG 1 San Gabriel	Block Groups	1,380	715
4811.02 BG 2 San Gabriel	Block Groups	700	470
4811.03 BG 1 San Gabriel	Block Groups	1,385	1,025
4811.03 BG 2 San Gabriel	Block Groups	765	495
4812.02 BG 2 San Gabriel	Block Groups	715	418
4814.01 BG 1 San Gabriel	Block Groups	3,180	2,275
4814.01 BG 3 San Gabriel	Block Groups	885	515
4814.02 BG 2 San Gabriel	Block Groups	2,480	1,445

Grand Total:		21,617	14,421	66.71 % Low/Mod
4823.01 San Gabriel	Census Tract	4,940	3,480	
4814.02 BG 6 San Gabriel	Block Groups	960	760	
4814.02 BG 3 San Gabriel	Block Groups	1,280	845	

#### Identification

Project No.: D96803-18 Jurisdiction: San Gabriel

Project Title: Parks & Recreation Youth Program

Operating Agency: City of San Gabriel Subrecipient Type: Participating City

Eligibility

Activity Code: 05L Child Care Services

Eligibility Citation: 570.201(e)

National Objective: LMC Low/Mod Limited Clientele

**Natl. Obj. Citation** 570.208(a)(2) (i)(B)

Performance Measurements

Objective: Suitable Living Environment
Outcome: Availability/Accessibility

Goals and Measurements

Priority Need: CD - Youth Programs
Proposed Accomplishments (Quantity): 91
Performance Indicator: People (General)

**Funding** 

HUD Formula Grant Funding Source: CDBG Amount: \$38,000

#### **Project Summary**

This continuing program provides supervised recreational activities for elementary/intermediate school children, ages 5-14 years old, during school and after-school hours and during summer breaks at McKinley Elementary, and during summer breaks at Smith Park and Vincent Lugo Park.

Location

Name: San Gabriel City Hall Address: 425 S Mission Dr

City: San Gabriel ZIP: 91778

Service Area

RegionTypePopulationLow/Mod PopSan GabrielCity/Community42,32520,895

Grand Total: 42,325 20,895 49.37 % Low/Mod

# San Marino

#### Identification

Project No.: 600807-18 Jurisdiction: San Marino

Project Title: Senior Outreach Program
Operating Agency: City of San Marino
Subrecipient Type: Participating City

Eligibility

Activity Code: 05A Senior Services

Eligibility Citation: 570.201(e)

National Objective: LMC Low/Mod Limited Clientele

Natl. Obj. Citation 570.208(a)(2) (i)(A)

Performance Measurements

Objective: Suitable Living Environment
Outcome: Availability/Accessibility

Goals and Measurements

Priority Need: CD - Senior Programs
Proposed Accomplishments (Quantity): 60
Performance Indicator: People (General)

**Funding** 

HUD Formula Grant Funding Source: CDBG Amount: \$5,701

**Project Summary** 

This continuing program provides senior outreach activities such as health information, enrollment in senior leisure classes and community service programs, trips and tours, and referral to specialized senior supportive services. In addition, this program provides senior case management on an as-needed basis.

Location

Name: San Marino Recreation Center

Address: 1560 Pasqualito Dr.

City: San Marino ZIP: 91108

Service Area

RegionTypePopulationLow/Mod PopSan MarinoCity/Community13,1051,980

Grand Total: 13,105 1,980 15.11 % Low/Mod

# Signal Hill

#### Identification

Project No.: D96546-18 Jurisdiction: Signal Hill

Project Title: Food Distribution
Operating Agency: City of Signal Hill
Subrecipient Type: Participating City

Eligibility

Activity Code: 05A Senior Services

**Eligibility Citation:** 570.201(e)

National Objective: LMC Low/Mod Limited Clientele

**Natl. Obj. Citation** 570.208(a)(2) (i)(A)

Performance Measurements

Objective: Suitable Living Environment
Outcome: Availability/Accessibility

Goals and Measurements

Priority Need: CD - Senior Programs
Proposed Accomplishments (Quantity): 40
Performance Indicator: People (General)

**Funding** 

HUD Formula Grant Funding Source: CDBG Amount: \$8,542

**Project Summary** 

This continuing project provides meat, poultry, fish, fruits, vegetables, dry goods, and canned groceries on a bi-monthly basis to residents who are 55 years of age and older.

Location

Name: Signal Hill Park & Youth/Senior Center

Address: 1780 Hill St

City: Signal Hill ZIP: 90755

Service Area

RegionTypePopulationLow/Mod PopSignal HillCity/Community9,1204,358

Grand Total: 9,120 4,358 47.79 % Low/Mod

# South El Monte

#### Identification

Project No.: 601985-18 Jurisdiction: South El Monte

Project Title: Senior Center Women & Men's Restroom Renovation

Operating Agency: City of South El Monte
Subrecipient Type: Participating City

Eligibility

Activity Code: 03A Senior Centers

Eligibility Citation: 570.201(c)

National Objective: LMC Low/Mod Limited Clientele

Natl. Obj. Citation 570.208(a)(2) (i)(A)

Performance Measurements

Objective: Suitable Living Environment
Outcome: Availability/Accessibility

Goals and Measurements

Priority Need: CD - Senior Programs
Proposed Accomplishments (Quantity): 1
Performance Indicator: Public Facilities

**Funding** 

HUD Formula Grant Funding Source: CDBG Amount: \$150,000

#### **Project Summary**

This new project provides for the removal of material and architectural barriers through the renovation of the City of South El Monte's Senior Center restrooms to provide access and usability for seniors and disabled adults.

Location

Name: South El Monte City Hall
Address: 1415 Santa Anita Ave

City: South El Monte ZIP: 91733

#### Identification

Project No.: 601987-18 Jurisdiction: South El Monte

Project Title: Lashbrook Street Improvement

Operating Agency: City of South El Monte Subrecipient Type: Participating City

**Eligibility** 

Activity Code: 03K Street Improvements

**Eligibility Citation:** 570.201(c)

National Objective: LMA Low/Mod Area

Natl. Obj. Citation 570.208(a)(1) (i)

Performance Measurements

Objective: Suitable Living Environment

Outcome: Sustainability

Goals and Measurements

Priority Need: CD - Infrastructure
Proposed Accomplishments (Quantity): 1,278
Performance Indicator: People (General)

**Funding** 

HUD Formula Grant Funding Source: CDBG Amount: \$155,000

**Project Summary** 

This new project provides street improvements in designated low-and moderate-income residential area of Lashbrook Avenue, south of Garvey Avenue to the end of the cul-de-sac.

Location

Name: South El Monte City Hall
Address: 1415 Santa Anita Ave

City: South El Monte ZIP: 91733

Service Area

 Region
 Type
 Population
 Low/Mod Pop

 4335.01 BG 1 South El Monte
 Block Groups
 1,278
 1,002

Grand Total: 1,278 1,002 78.40 % Low/Mod

# South Pasadena

#### Identification

Project No.: 601657-18 Jurisdiction: South Pasadena

Project Title: Senior Nutrition Program
Operating Agency: City of South Pasadena
Subrecipient Type: Participating City

**Eligibility** 

Activity Code: 05A Senior Services

Eligibility Citation: 570.201(e)

National Objective: LMC Low/Mod Limited Clientele

Natl. Obj. Citation 570.208(a)(2) (i)(A)

Performance Measurements

Objective: Suitable Living Environment
Outcome: Availability/Accessibility

Goals and Measurements

Priority Need: CD - Senior Programs
Proposed Accomplishments (Quantity): 275
Performance Indicator: People (General)

**Funding** 

**HUD Formula Grant Funding Source:** CDBG **Amount:** \$17,995

**Project Summary** 

This continuing program serves hot meals at the Senior Center and delivers meals to home-bound senior citizens who are 55 years of age or older.

Location

Name: South Pasadena Senior Citizens Center

Address: 1102 Oxley St

City: South Pasadena ZIP: 91030

Service Area

RegionTypePopulationLow/Mod PopSouth PasadenaCity/Community25,2807,435

Grand Total: 25,280 7,435 29.41 % Low/Mod

#### Identification

Project No.: 601988-18 Jurisdiction: South Pasadena

Project Title: ADA Sidewalk Replacement Project

Operating Agency: City of South Pasadena Subrecipient Type: Participating City

**Eligibility** 

Activity Code: 03L Sidewalks

Eligibility Citation: 570.201(c)

National Objective: LMC Low/Mod Limited Clientele

Natl. Obj. Citation 570.208(a)(2) (ii)(A)

Performance Measurements

Objective: Suitable Living Environment
Outcome: Availability/Accessibility

Goals and Measurements

Priority Need: Special Needs/Non-

Homeless

Proposed Accomplishments (Quantity): 1,797 Performance Indicator: People (General)

**Funding** 

**HUD Formula Grant Funding Source:** CDBG **Amount:** \$101,977

#### **Project Summary**

This new project will benefit approximately 1,797 residents by providing unobstructed paths of travel through residential areas of the City for elderly and severely disabled adults by removing architectural and/or material barriers and installing access ramps and replacing cracked and uplifted portions of sidewalks.

#### Service Area

RegionTypePopulationLow/Mod PopSouth PasadenaCity/Community25,2807,435

Grand Total: 25,280 7,435 29.41 % Low/Mod

# **Temple City**

#### Identification

Project No.:600604-18Jurisdiction:Temple CityProject Title:Asbestos and Lead-Based Paint Testing and Abatement Program

Operating Agency: City of Temple City
Subrecipient Type: Participating City

Eligibility

Activity Code: 14A Rehabilitation: Single-Unit Residential

**Eligibility Citation:** 570.202

National Objective: LMH Low/Mod Housing

**Natl. Obj. Citation** 570.208(a)(3)

Performance Measurements

Objective: Decent Housing
Outcome: Affordability

Goals and Measurements

Priority Need: Housing

Proposed Accomplishments (Quantity): 4
Performance Indicator: Housing Units

**Funding** 

HUD Formula Grant Funding Source: CDBG Amount: \$25,150

#### **Project Summary**

This continuing project is implemented in conjunction with the Housing Rehabilitation Program and provides grants to qualified low- and moderate-income households of Temple City for the purpose of asbestos and/or lead-based paint testing and abatement.

#### Service Area

 Region
 Type
 Population
 Low/Mod Pop

 Temple City
 City/Community
 33,737
 14,842

Grand Total: 33,737 14,842 43.99 % Low/Mod

#### Identification

Project No.: D96756-18 Jurisdiction: Temple City

Project Title: Housing Rehabilitation Program

Operating Agency: City of Temple City
Subrecipient Type: Participating City

Eligibility

Activity Code: 14A Rehabilitation: Single-Unit Residential

**Eligibility Citation:** 570.202

National Objective: LMH Low/Mod Housing

**Natl. Obj. Citation** 570.208(a)(3)

Performance Measurements

Objective: Decent Housing
Outcome: Affordability

Goals and Measurements

Priority Need: Housing

Proposed Accomplishments (Quantity): 4
Performance Indicator: Housing Units

**Funding** 

HUD Formula Grant Funding Source: CDBG Amount: \$249,449

#### **Project Summary**

This continuing program provides deferred loans and grants for home improvements and/or the correction of CDBG-eligible building and zoning code violations to eligible income qualified single-family households in Temple City.

#### Service Area

RegionTypePopulationLow/Mod PopTemple CityCity/Community33,73714,842

Grand Total: 33,737 14,842 43.99 % Low/Mod

#### Identification

Project No.: D97755-18 Jurisdiction: Temple City

Project Title: Youth Scholarship Program

Operating Agency: City of Temple City
Subrecipient Type: Participating City

Eligibility

Activity Code: 05D Youth Services

Eligibility Citation: 570.201(e)

National Objective: LMC Low/Mod Limited Clientele

Natl. Obj. Citation 570.208(a)(2) (i)(B)

Performance Measurements

Objective: Suitable Living Environment
Outcome: Availability/Accessibility

Goals and Measurements

Priority Need: CD - Youth Programs
Proposed Accomplishments (Quantity): 80
Performance Indicator: People (General)

**Funding** 

**HUD Formula Grant Funding Source:** CDBG **Amount:** \$26,170

# **Project Summary**

This continuing project provides scholarships to children ages 17 years old and younger in below moderate-income families allowing them to participate in various recreation classes/activities offered by the City's Parks and Recreation Department.

# Service Area

 Region
 Type
 Population
 Low/Mod Pop

 Temple City
 City/Community
 33,737
 14,842

Grand Total: 33,737 14,842 43.99 % Low/Mod

# **Torrance**

#### Identification

Project No.: 601977-18 Jurisdiction: Torrance

Project Title: Sidewalk Repair for Handicap Accessibility

Operating Agency: City of Torrance
Subrecipient Type: Participating City

Eligibility

Activity Code: 03L Sidewalks

Eligibility Citation: 570.201(c)

National Objective: LMC Low/Mod Limited Clientele

**Natl. Obj. Citation** 570.208(a)(2) (ii)(A)

Performance Measurements

Objective: Suitable Living Environment
Outcome: Availability/Accessibility

Goals and Measurements

Priority Need: Special Needs/Non-

Homeless

Proposed Accomplishments (Quantity): 29,330
Performance Indicator: People (General)

**Funding** 

HUD Formula Grant Funding Source: CDBG Amount: \$1,106,704

## **Project Summary**

This new project creates clear paths of travel that benefit elderly and severely disabled adult pedestrians by removing architectural and material barriers through repair or replacement of damaged and uplifted sidewalks within the City of Torrance.

#### Service Area

Region	<u>Type</u>	<b>Population</b>	Low/Mod Pop
6504.01 BG 2 Torrance	Block Groups	1,010	165
6504.01 BG 3 Torrance	Block Groups	740	215
6504.01 BG 4 Torrance	Block Groups	760	320
6504.01 BG 5 Torrance	Block Groups	850	325
6507.01 BG 1 Torrance	Block Groups	690	115
6507.01 BG 2 Torrance	Block Groups	1,635	330
6507.02 BG 1 Torrance	Block Groups	1,170	340
6507.02 BG 2 Torrance	Block Groups	770	95
6507.02 BG 3 Torrance	Block Groups	1,640	495
6507.02 BG 4 Torrance	Block Groups	810	165
6507.02 BG 5 Torrance	Block Groups	420	90
6508.00 BG 1 Torrance	Block Groups	1,590	715
6508.00 BG 2 Torrance	Block Groups	1,400	945

6508.00 BG 3 Torrance	Block Groups	3,495	870
6509.01 BG 2 Torrance	Block Groups	985	430
6509.01 BG 3 Torrance	Block Groups	1,085	630
6509.01 BG 4 Torrance	Block Groups	1,255	475
6509.02 BG 1 Torrance	Block Groups	1,320	340
6509.02 BG 2 Torrance	Block Groups	2,245	535
6509.02 BG 3 Torrance	Block Groups	2,595	730
6510.01 BG 1 Torrance	Block Groups	995	280
6510.01 BG 2 Torrance	Block Groups	1,190	265
6510.01 BG 3 Torrance	Block Groups	2,780	805
6510.01 BG 4 Torrance	Block Groups	760	445
6510.02 BG 1 Torrance	Block Groups	1,110	480
6510.02 BG 2 Torrance	Block Groups	1,210	95
6510.02 BG 3 Torrance	Block Groups	970	240
6510.02 BG 4 Torrance	Block Groups	1,205	395
6511.01 BG 1 Torrance	Block Groups	2,925	650
6511.01 BG 2 Torrance	Block Groups	2,445	945
6511.02 BG 1 Torrance	Block Groups	1,700	645
6511.02 BG 2 Torrance	Block Groups	1,745	675
6512.01 BG 1 Torrance	Block Groups	940	400
6512.01 BG 2 Torrance	Block Groups	1,225	200
6512.01 BG 3 Torrance	Block Groups	760	10
6512.01 BG 4 Torrance	Block Groups	995	220
6512.01 BG 5 Torrance	Block Groups	1,155	185
6512.21 BG 1 Torrance	Block Groups	3,275	1,125
6512.22 BG 1 Torrance	Block Groups	2,790	850
6512.22 BG 2 Torrance	Block Groups	3,315	1,270
6513.02 BG 1 Torrance	Block Groups	980	550
6513.02 BG 2 Torrance	Block Groups	1,845	635
6513.02 BG 3 Torrance	Block Groups	855	110
6513.02 BG 4 Torrance	Block Groups	760	300

6513.02 BG 5 Torrance	Block Groups	830	205	
6513.02 BG 6 Torrance	Block Groups	780	70	
6513.04 BG 1 Torrance	Block Groups	970	205	
6513.04 BG 2 Torrance	Block Groups	1,045	195	
6513.04 BG 3 Torrance	Block Groups	1,650	235	
6513.04 BG 4 Torrance	Block Groups	665	40	
6513.04 BG 5 Torrance	Block Groups	795	30	
6514.01 BG 1 Torrance	Block Groups	1,235	445	
6514.01 BG 2 Torrance	Block Groups	1,215	355	
6514.02 BG 1 Torrance	Block Groups	1,425	725	
6514.02 BG 2 Torrance	Block Groups	1,280	490	
6514.02 BG 3 Torrance	Block Groups	2,130	495	
6514.02 BG 4 Torrance	Block Groups	960	475	
Grand Total:		79,375	24,065	30.32 % Low/Mod

# Walnut

#### Identification

Project No.: 600804-18 Jurisdiction: Walnut

Project Title: Senior Citizen Activities

Operating Agency: City of Walnut
Subrecipient Type: Participating City

Eligibility

Activity Code: 05A Senior Services

Eligibility Citation: 570.201(e)

National Objective: LMC Low/Mod Limited Clientele

Natl. Obj. Citation 570.208(a)(2) (i)(A)

#### Performance Measurements

Objective: Suitable Living Environment
Outcome: Availability/Accessibility

#### Goals and Measurements

Priority Need: CD - Senior Programs
Proposed Accomplishments (Quantity): 300
Performance Indicator: People (General)

Funding

HUD Formula Grant Funding Source: CDBG Amount: \$16,357

# **Project Summary**

This continuing project provides seniors ages 55 and older with bus transportation to various city sponsored events and excursions throughout the year, It also offers a support group for grieving seniors coping with loss through sessions that offer discussion, processing exercises, and guest speakers at the City of Walnut Senior Center.

#### Service Area

 Region
 Type
 Population
 Low/Mod Pop

 Walnut
 City/Community
 26,608
 7,086

Grand Total: 26,608 7,086 26.63 % Low/Mod

#### Identification

Project No.: D99589-18 Jurisdiction: Walnut

Project Title: Single Family Rehabilitation

Operating Agency: City of Walnut
Subrecipient Type: Participating City

Eligibility

Activity Code: 14A Rehabilitation: Single-Unit Residential

Eligibility Citation: 570.202

National Objective: LMH Low/Mod Housing

**Natl. Obj. Citation** 570.208(a)(3)

Performance Measurements

Objective: Decent Housing
Outcome: Affordability

Goals and Measurements

Priority Need: Housing

Proposed Accomplishments (Quantity): 7
Performance Indicator: Housing Units

**Funding** 

**HUD Formula Grant Funding Source:** CDBG **Amount:** \$173,929

#### **Project Summary**

This continuing project provides grants and/or loans to owner-occupied single family detached residential dwellings. Rehabilitation activities include, but are not be limited to, safety, health, and code violations corrections, improvements to increase energy efficiency, water use efficiency, removal of materials and architectural barriers, and the performance of lead-based paint and asbestos hazard evaluations and remediation.

Service Area

 Region
 Type
 Population
 Low/Mod Pop

 Walnut
 City/Community
 26,608
 7,086

Grand Total: 26,608 7,086 26.63 % Low/Mod

# West Hollywood

#### Identification

Project No.: 601984-18 Jurisdiction: West Hollywood

Project Title: Curb/Sidewalk Construction - Phase VIII

Operating Agency: City of West Hollywood Subrecipient Type: Participating City

Eligibility

Activity Code: 03L Sidewalks

Eligibility Citation: 570.201(c)

National Objective: LMC Low/Mod Limited Clientele

**Natl. Obj. Citation** 570.208(a)(2) (i)(A)

Performance Measurements

Objective: Suitable Living Environment
Outcome: Availability/Accessibility

Goals and Measurements

Priority Need: Special Needs/Non-

Homeless

Proposed Accomplishments (Quantity): 1,140
Performance Indicator: People (General)

**Funding** 

**HUD Formula Grant Funding Source:** CDBG **Amount:** \$197,248

## **Project Summary**

This new project funds the Curb/Sidewalk Construction - Phase VI project which provides for the removal of physical barriers by constructing permanent curb cuts and repairs to existing sidewalks with gaps or root damage. These improvements will remove safety hazards and barriers to basic mobility for severely disabled adults and the elderly and prevent disabled persons from using unsafe alternatives such as driveway curb cuts designed specifically for vehicular access.

#### Service Area

RegionTypePopulationLow/Mod Pop7004.00 West HollywoodCensus Tract4,9902,630

Grand Total: 4,990 2,630 52.71 % Low/Mod

#### Identification

Project No.: D96835-18 Jurisdiction: West Hollywood

Project Title: Programs for the Homeless

Operating Agency: City of West Hollywood

Subrecipient Type: Participating City

**Eligibility** 

Activity Code: 03T Operating Costs of Homeless/AIDS Patients Programs

Eligibility Citation: 570.201(e)

National Objective: LMC Low/Mod Limited Clientele

Natl. Obj. Citation 570.208(a)(2) (i)(A)

Performance Measurements

Objective: Suitable Living Environment
Outcome: Availability/Accessibility

Goals and Measurements

Priority Need: Homelessness

Proposed Accomplishments (Quantity): 200 Performance Indicator: People (General)

**Funding** 

HUD Formula Grant Funding Source: CDBG Amount: \$33,368

# **Project Summary**

This is a continuing project that provides outreach, social services, and shelter to homeless adults from the West Hollywood community. The shelter is an overnight facility which provides comprehensive case management, emergency and transitional shelter, meals, and access to trauma therapy and psychiatry.

#### Service Area

RegionTypePopulationLow/Mod PopWest HollywoodCity/Community34,35018,600

Grand Total: 34,350 18,600 54.15 % Low/Mod

# Westlake Village

#### Identification

Project No.: 601184-18 Jurisdiction: Westlake Village

Project Title: Single Family Residential Rehabilitation Program

Operating Agency: City of Westlake Village
Subrecipient Type: Participating City

**Eligibility** 

Activity Code: 14A Rehabilitation: Single-Unit Residential

Eligibility Citation: 570.202

National Objective: LMH Low/Mod Housing

**Natl. Obj. Citation** 570.208(a)(3)

Performance Measurements

Objective: Decent Housing
Outcome: Affordability

Goals and Measurements

Priority Need: Housing

Proposed Accomplishments (Quantity): 4
Performance Indicator: Housing Units

**Funding** 

HUD Formula Grant Funding Source: CDBG Amount: \$24,254

# **Project Summary**

This continuing project provides grants up to \$5,000 to single family owner-occupied household, including those occupying manufactured and mobile-homes, to fund improvements such as roof repairs, non-conforming water heaters, painting, plumbing, built-in Energy Star appliances, and electrical repairs to comply with current building codes.

Location

Name: Westlake Village City Hall
Address: 31200 Oakcrest Dr

City: Westlake Village ZIP: 91361

Service Area

RegionTypePopulationLow/Mod PopWestlake VillageCity/Community7,3432,118

Grand Total: 7,343 2,118 28.84 % Low/Mod

# Countywide



# County Business Loan Program

#### Identification

Project No.: 600712-18 Jurisdiction: County Business Loan Program

Project Title: County Economic Development Loan Program

Operating Agency: Economic and Housing Development Division

Subrecipient Type: Division of CDC

Eligibility

Activity Code: 18A ED Direct: Direct Financial Assistance to For Profit Business

Eligibility Citation: 570.203(b)

National Objective: LMJ Low/Mod Jobs

Natl. Obj. Citation 570.208(a)(4) (i)

Performance Measurements

Objective: Creating Economic Opportunity
Outcome: Availability/Accessibility

Goals and Measurements

Priority Need: CD - Economic

Development

Proposed Accomplishments (Quantity): 1

Performance Indicator: Jobs

**Funding** 

**HUD Formula Grant Funding Source:** County Loan Programs **Amount:** \$300,000

#### **Project Summary**

The County Business Loan Program provides financial support to small- and medium-sized businesses through a revolving loan fund for the retention and/or creation of low- and moderate-income jobs.

#### Service Area

Region District 1 - Unincorporated	<u>Type</u> Unincorporated District	Population 259,039	Low/Mod Pop 173,249	
District 2 - Unincorporated	Unincorporated District	234,479	154,899	
District 3 - Unincorporated	Unincorporated District	26,449	5,071	
District 4 - Unincorporated	Unincorporated District	202,050	90,747	
District 5 - Unincorporated	Unincorporated District	302,654	112,829	
Grand Total:		1,024,671	536,795	52.39 % Low/Mod

# Countywide

#### Identification

Project No.: 601129-18 Jurisdiction: Countywide

**Project Title:** Fair Housing Assistance Program

Operating Agency: Housing Rights Center

Subrecipient Type: CBO

**Eligibility** 

Activity Code: 21D Fair Housing Activities

Eligibility Citation: 570.206

National Objective: EXE Exempt

Natl. Obj. Citation N/A

Performance Measurements

Objective: Decent Housing
Outcome: Availability/Accessibility

Goals and Measurements

Priority Need: Housing

Proposed Accomplishments (Quantity): 0

Performance Indicator: Other

**Funding** 

HUD Formula Grant Funding Source: CDBG Amount: \$200,000

#### **Project Summary**

This project affirmatively furthers fair housing in the Los Angeles Urban County through a program of informational, educational, counseling and investigative services which are designed to promote fair housing. The Agency works on the strategies identified in "Fair Housing in the Los Angeles Urban County: A five-Year Strategic Plan for Fiscal Years 2013-2018", "2011 Analysis of Impediments to Fair Housing Choice Update", and pursue funding opportunities from the Department of Housing and Urban Development's (HUD's) annual Notice of Funding Availability (NOFA) for HUD's Discretionary Programs (Super NOFA), specifically under the Fair Housing Initiative Program (FHIP).

## Service Area

Region	<u>Type</u>	<u>Population</u>	Low/Mod Pop
Agoura Hills	City/Community	19,688	3,991
Arcadia	City/Community	59,085	20,443
Avalon	City/Community	3,790	2,170
Azusa	City/Community	43,284	25,334
Bell	City/Community	33,845	25,918
Bell Gardens	City/Community	41,975	32,685
Beverly Hills	City/Community	33,985	9,915
Calabasas	City/Community	19,442	4,170
Cerritos	City/Community	49,445	14,420
Claremont	City/Community	26,147	8,855
Commerce	City/Community	12,465	8,795
Covina	City/Community	44,543	20,400
Cudahy	City/Community	25,490	19,753

	<u>-</u>	-	
Culver City	City/Community	35,065	12,567
Diamond Bar	City/Community	50,862	14,146
District 1 - Unincorporated	Unincorporated District	259,039	173,249
District 2 - Unincorporated	Unincorporated District	234,479	154,899
District 3 - Unincorporated	Unincorporated District	26,449	5,071
District 4 - Unincorporated	Unincorporated District	202,050	90,747
District 5 - Unincorporated	Unincorporated District	302,654	112,829
Duarte	City/Community	19,665	9,690
El Segundo	City/Community	16,540	4,735
Hawaiian Gardens	City/Community	13,655	8,993
Hermosa Beach	City/Community	19,145	5,170
Irwindale	City/Community	1,445	845
La Canada Flintridge	City/Community	21,384	3,858
La Habra Heights	City/Community	6,468	1,703
La Mirada	City/Community	46,160	16,855
La Puente	City/Community	42,892	27,089
La Verne	City/Community	28,040	9,711
Lawndale	City/Community	32,455	20,830
Lomita	City/Community	21,234	8,839
Malibu	City/Community	10,373	2,053
Manhattan Beach	City/Community	34,875	5,335
Maywood	City/Community	25,218	19,220
Monrovia	City/Community	38,395	16,894
Rancho Palos Verdes	City/Community	37,371	7,545
Rolling Hills Estates	City/Community	11,258	1,516
San Dimas	City/Community	28,201	10,456
San Fernando	City/Community	23,545	16,050
San Gabriel	City/Community	42,325	20,895
San Marino	City/Community	13,105	1,980
Santa Fe Springs	City/Community	20,200	10,498
Sierra Madre	City/Community	10,855	3,090

Signal Hill	City/Community	9,120	4,358	
South El Monte	City/Community	23,118	15,851	
South Pasadena	City/Community	25,280	7,435	
Temple City	City/Community	33,737	14,842	
Torrance	City/Community	142,740	46,315	
Walnut	City/Community	26,608	7,086	
West Hollywood	City/Community	34,350	18,600	
Westlake Village	City/Community	7,343	2,118	
Grand Total:		2,390,882	1,110,812	46.46 % Low/Mod

#### Identification

Project No.:602003-18Jurisdiction:CountywideProject Title:Countywide Multi-Family Residential Rehabilitation FY18-19

Operating Agency: CDD Division
Subrecipient Type: Division of CDC

Eligibility

Activity Code: 14B Rehabilitation: Multi-Unit Residential

**Eligibility Citation:** 570.202

National Objective: SBS Slum/Blight Spot

**Natl. Obj. Citation** 570.208(b)(2)

Performance Measurements

Objective: Decent Housing
Outcome: Sustainability

Goals and Measurements

Priority Need: Housing

Proposed Accomplishments (Quantity): 1
Performance Indicator: Housing Units

Funding

HUD Formula Grant Funding Source: CDBG Amount: \$10,000

## **Project Summary**

This new project funds multi-family residential rehabilitation through grants to income-qualified residents of unincorporated Los Angeles County to correct health and safety code violations, lead-based paint remediation, sound insulation, and other hazardous conditions that are detrimental to the health and safety of the occupants.

#### Service Area

Grand Total:		9,568,871	5,277,048	55.15 % Low/Mod
District 5	District-Wide	1,878,145	832,797	
District 4	District-Wide	1,931,202	904,753	
District 3	District-Wide	1,891,511	969,016	
District 2	District-Wide	1,930,344	1,309,850	
District 1	District-Wide	1,937,669	1,260,632	
Region	<u>Type</u>	<u>Population</u>	Low/Mod Pop	

#### Identification

Project No.: 602009-18 Jurisdiction: Countywide

Project Title: Capacity Building LMA

Operating Agency: CDD Division
Subrecipient Type: Division of CDC

Eligibility

Activity Code: 01 Acquisition

**Eligibility Citation:** 570.201(a)

National Objective: LMA Low/Mod Area

**Natl. Obj. Citation** 570.208(a)(1)

Performance Measurements

**Objective:** Creating Economic Opportunity

Outcome: Sustainability

Goals and Measurements

Priority Need: CD - Economic

Development

Proposed Accomplishments (Quantity): 28 Performance Indicator: People (General)

**Funding** 

HUD Formula Grant Funding Source: CDBG Amount: \$97,785

## **Project Summary**

This new project will increase the capacity of public and non-profit organizations to carry out eligible neighborhood revitalization and economic development activities to benefit predominately low-and moderate-income residential areas.

#### Service Area

Region	<u>Type</u>	<u>Population</u>	Low/Mod Pop
ACTON-MINT CANYON - AGUA DULCE/LAKEVIEW/VASQUEZ ROCKS -U	City/Community	10,995	2,124
AGOURA - CALABASAS - ADJACENT/CALABASAS HIGHLANDS -U	City/Community	5,775	795
AGOURA HILLS	City/Community	20,303	2,317
ALONDRA PARK -U	City/Community	10,951	5,346
ALTADENA -U	City/Community	41,613	12,268
ARCADIA	City/Community	52,375	13,855
ATHENS-WEST ATHENS-WESTMONT -U	City/Community	40,698	27,623
AVALON	City/Community	3,115	1,307
AVOCADO HEIGHTS-BASSETT - SUP DIST 1 -U	City/Community	13,084	5,039
AVOCADO HEIGHTS-BASSETT -U	City/Community	1,938	1,340
AZUSA	City/Community	42,388	20,628
AZUSA - SUP DIST 1 -U	City/Community		
AZUSA -U	City/Community	396	123

	•	•	
BELL	City/Community	36,130	23,905
BELL GARDENS	City/Community	43,594	29,758
BEVERLY HILLS	City/Community	33,792	7,133
BRADBURY	City/Community	862	111
CALABASAS	City/Community	20,044	2,509
CASTAIC-VAL VERDE -U	City/Community	15,047	2,630
CERRITOS	City/Community	51,415	9,237
CHANNEL ISLANDS -U	City/Community	317	161
CHARTER OAK - ISLANDS -U	City/Community	7,983	1,909
CLAREMONT	City/Community	28,828	6,310
CLAREMONT - SUP DIST 1 -U	City/Community	356	52
CLAREMONT -U	City/Community	160	19
COMMERCE	City/Community	12,481	6,874
COVINA	City/Community	46,565	15,592
COVINA ISLANDS - CITRUS - SUP DIST 1 -U	City/Community	9,257	3,583
COVINA ISLANDS - CITRUS - SUP DIST 5 -U	City/Community	9,073	3,338
CUDAHY	City/Community	24,197	17,018
CULVER CITY	City/Community	38,293	10,283
DEL AIRE -U	City/Community	8,956	2,430
DIAMOND BAR	City/Community	56,237	10,725
DUARTE	City/Community	20,994	7,396
EAST ANTELOPE VALLEY - LAKE LOS ANGELES/ROOSEVELT -U	City/Community	14,669	7,292
EAST AZUSA ISLANDS - SUP DIST 1 -U	City/Community	14,887	5,220
EAST AZUSA ISLANDS - SUP DIST 5 -U	City/Community	4,540	1,258
EAST CANYON COUNTRY - LANG/SULPHUR SPRINGS -U	City/Community	2,735	257
EAST CARSON -U	City/Community	2,530	575
EAST COMPTON -U	City/Community	13,580	8,467
EAST LA MIRADA -U	City/Community	9,505	2,674
EAST LOS ANGELES - BELVEDERE/CITY TERRACE/EASTMONT -U	City/Community	125,815	84,216
EAST PASADENA -U	City/Community	9,205	2,484
EAST SAN GABRIEL -U	City/Community	20,331	7,302

EL SEGUNDO	City/Community	15,946	2,787
FLORENCE-FIRESTONE -U	City/Community	60,120	44,976
FRANKLIN CANYON -U	City/Community		
GLENDORA ISLANDS - SUP DIST 5 -U	City/Community	470	100
GLENDORA ISLANDS -U	City/Community	153	0
HACIENDA HEIGHTS -U	City/Community	53,028	15,278
HAWAIIAN GARDENS	City/Community	14,902	8,538
HERMOSA BEACH	City/Community	18,330	2,356
IRWINDALE	City/Community	1,471	560
LA CANADA FLINTRIDGE	City/Community	20,192	2,173
LA CRESCENTA-MONTROSE -U	City/Community	18,371	4,211
LA HABRA HEIGHTS	City/Community	5,402	509
LA MIRADA	City/Community	45,156	10,278
LA PUENTE	City/Community	40,977	20,362
LA RAMBLA -U	City/Community	1,637	565
LA VERNE	City/Community	31,189	6,951
LADERA HEIGHTS -U	City/Community	6,530	627
LAKEVIEW TERRACE - LAKEVIEW -U	City/Community	6	0
LAWNDALE	City/Community	31,653	15,718
LENNOX -U	City/Community	23,190	16,180
LITTLEROCK-PEARBLOSSOM-SUN VILLAGE - LONGVIEW/LLANO -U	City/Community	14,648	6,180
LOMITA	City/Community	19,852	7,090
LONG BEACH ISLANDS -U	City/Community	1,323	186
MALIBU	City/Community	12,405	1,681
MALIBU ISLANDS -U	City/Community	3,994	461
MANHATTAN BEACH	City/Community	34,025	3,251
MARINA DEL REY - SUP DIST 2 -U	City/Community	270	61
MARINA DEL REY - SUP DIST 4 -U	City/Community	8,176	1,331
MAYWOOD	City/Community	27,988	19,017
MONROVIA	City/Community	36,525	14,418
MONROVIA-ARCADIA-DUARTE - ISLANDS -U	City/Community	17,410	5,799

	•	•	
NORTH CLAREMONT ISLANDS - SUP DIST 1 -U	City/Community	406	165
NORTH CLAREMONT ISLANDS - SUP DIST 5 -U	City/Community	473	0
NORTHEAST SAN DIMAS ISLANDS -U	City/Community	1,195	191
NORTHEAST WHITTIER ISLANDS - SUP DIST 1 -U	City/Community		
NORTHEAST WHITTIER ISLANDS - SUP DIST 4 -U	City/Community	1,115	134
NORTHWEST WHITTIER - SUP DIST 1 -U	City/Community	1,305	204
NORTHWEST WHITTIER - SUP DIST 4 -U	City/Community	3,051	561
NORWALK-CERRITOS - ISLANDS -U	City/Community	289	140
OAT MOUNTAIN -U	City/Community	979	182
QUARTZ HILL - DEL SUR/GREEN VALLEY/LEONA VALLEY -U	City/Community	16,256	5,582
RANCHO PALOS VERDES	City/Community	40,790	4,455
ROLLING HILLS ESTATES	City/Community	7,657	788
ROWLAND HEIGHTS - SUP DIST 4 -U	City/Community	47,704	16,071
ROWLAND HEIGHTS -U	City/Community	2,343	610
SAN DIMAS	City/Community	33,853	6,901
SAN FERNANDO	City/Community	23,494	11,993
SAN GABRIEL	City/Community	38,545	16,907
SAN MARINO	City/Community	12,966	1,397
SANTA FE SPRINGS	City/Community	16,578	6,166
SIERRA MADRE	City/Community	10,451	1,680
SIGNAL HILL	City/Community	9,219	3,446
SOUTH ANTELOPE VALLEY -U	City/Community	8,959	3,159
SOUTH EL MONTE	City/Community	20,919	12,601
SOUTH PASADENA	City/Community	24,117	5,377
SOUTH SAN GABRIEL -U	City/Community	8,211	2,981
SOUTH SAN JOSE HILLS -U	City/Community	20,061	9,084
SOUTH SLOPE-SAN GABRIEL MTS -U	City/Community	1,047	351
SOUTH WHITTIER -U	City/Community	54,821	21,696
TEMPLE CITY	City/Community	32,796	10,677
TOPANGA CANYON -U	City/Community	6,431	1,043
TORRANCE	City/Community	136,689	33,240

VALINDA -U	City/Community	19,102	6,966	
VETERANS ADMIN CENTER-SAWTELLE -U		·		
	City/Community	146	36	
VIEW PARK-WINDSOR HILLS -U	City/Community	10,913	2,267	
WALNUT	City/Community	29,963	5,127	
WALNUT PARK -U	City/Community	16,180	8,799	
WEST ANTELOPE VALLEY - ELIZABETH LAKE/GREEN VALLEY -U	City/Community	3,656	1,100	
WEST CANYON COUNTRY - BOUQUET CANYON/FORREST PARK -U	City/Community	13,027	3,235	
WEST CARSON - HARBOR GATEWAY - SUP DIST 2 -U	City/Community	20,372	6,435	
WEST CARSON - HARBOR GATEWAY - SUP DIST 4 -U	City/Community	39	0	
WEST CHATSWORTH - SUP DIST 3 -U	City/Community	739	78	
WEST CHATSWORTH - SUP DIST 5 -U	City/Community	1,614	347	
WEST COMPTON -U	City/Community	5,411	2,751	
WEST HOLLYWOOD	City/Community	35,487	14,565	
WEST POMONA ISLANDS -U	City/Community	273	0	
WEST PUENTE VALLEY -U	City/Community	22,932	9,428	
WEST SANTA CLARITA VALLEY - STEVENSON RANCH -U	City/Community	10,361	1,077	
WEST WHITTIER-LOS NIETOS -U	City/Community	26,042	10,534	
WESTFIELD -U	City/Community	1,925	174	
WESTLAKE VILLAGE	City/Community	8,655	1,001	
WESTLAKE VILLAGE - TRIUNFO CANYON -U	City/Community	1,053	267	
WHITTIER NARROWS -U	City/Community	1,638	1,101	
WILLOWBROOK -U	City/Community	36,998	24,498	
Grand Total:		2,340,594	862,695	36.86 % Low/Mod

#### Identification

Project No.: 602010-18 Jurisdiction: Countywide

Project Title: Capacity Building LMC

Operating Agency: CDD Division
Subrecipient Type: Division of CDC

**Eligibility** 

Activity Code: 01 Acquisition

**Eligibility Citation:** 570.201(a)

National Objective: LMC Low/Mod Limited Clientele

**Natl. Obj. Citation** 570.208(a)(2)

Performance Measurements

Objective: Suitable Living Environment
Outcome: Availability/Accessibility

Goals and Measurements

Priority Need: CD - Public Facilities
Proposed Accomplishments (Quantity): 28
Performance Indicator: Public Facilities

**Funding** 

HUD Formula Grant Funding Source: CDBG Amount: \$168,777

#### **Project Summary**

This new project will increase the capacity of public and non-profit organizations to carry out eligible neighborhood revitalization and economic development activities to benefit a limited clientele of low-and moderate-income individuals.

This project will assist public and non-profit organizations that implement projects qualified as serving limited clientele of low- and moderate-income persons.

#### Service Area

Region	<u>Type</u>	<u>Population</u>	Low/Mod Pop
ACTON-MINT CANYON - AGUA DULCE/LAKEVIEW/VASQUEZ ROCKS -U	City/Community	10,995	2,124
AGOURA - CALABASAS - ADJACENT/CALABASAS HIGHLANDS -U	City/Community	5,775	795
AGOURA HILLS	City/Community	20,303	2,317
ALONDRA PARK -U	City/Community	10,951	5,346
ALTADENA -U	City/Community	41,613	12,268
ARCADIA	City/Community	52,375	13,855
ATHENS-WEST ATHENS-WESTMONT -U	City/Community	40,698	27,623
AVALON	City/Community	3,115	1,307
AVOCADO HEIGHTS-BASSETT - SUP DIST 1 -U	City/Community	13,084	5,039
AVOCADO HEIGHTS-BASSETT -U	City/Community	1,938	1,340
AZUSA	City/Community	42,388	20,628
AZUSA - SUP DIST 1 -U	City/Community		
AZUSA -U	City/Community	396	123

BELL	City/Community	36,130	23,905
BELL GARDENS	City/Community	43,594	29,758
BEVERLY HILLS	City/Community	33,792	7,133
BRADBURY	City/Community	862	111
CALABASAS	City/Community	20,044	2,509
CASTAIC-VAL VERDE -U	City/Community	15,047	2,630
CERRITOS	City/Community	51,415	9,237
CHANNEL ISLANDS -U	City/Community	317	161
CHARTER OAK - ISLANDS -U	City/Community	7,983	1,909
CLAREMONT	City/Community	28,828	6,310
CLAREMONT - SUP DIST 1 -U	City/Community	356	52
CLAREMONT -U	City/Community	160	19
COMMERCE	City/Community	12,481	6,874
COVINA	City/Community	46,565	15,592
COVINA ISLANDS - CITRUS - SUP DIST 1 -U	City/Community	9,257	3,583
COVINA ISLANDS - CITRUS - SUP DIST 5 -U	City/Community	9,073	3,338
CUDAHY	City/Community	24,197	17,018
CULVER CITY	City/Community	38,293	10,283
DEL AIRE -U	City/Community	8,956	2,430
DIAMOND BAR	City/Community	56,237	10,725
DUARTE	City/Community	20,994	7,396
EAST ANTELOPE VALLEY - LAKE LOS ANGELES/ROOSEVELT -U	City/Community	14,669	7,292
EAST AZUSA ISLANDS - SUP DIST 1 -U	City/Community	14,887	5,220
EAST AZUSA ISLANDS - SUP DIST 5 -U	City/Community	4,540	1,258
EAST CANYON COUNTRY - LANG/SULPHUR SPRINGS -U	City/Community	2,735	257
EAST CARSON -U	City/Community	2,530	575
EAST COMPTON -U	City/Community	13,580	8,467
EAST LA MIRADA -U	City/Community	9,505	2,674
EAST LOS ANGELES - BELVEDERE/CITY TERRACE/EASTMONT -U	City/Community	125,815	84,216
EAST PASADENA -U	City/Community	9,205	2,484
EAST SAN GABRIEL -U	City/Community	20,331	7,302

EL SEGUNDO	City/Community	15,946	2,787
FLORENCE-FIRESTONE -U	City/Community	60,120	44,976
FRANKLIN CANYON -U	City/Community		
GLENDORA ISLANDS - SUP DIST 5 -U	City/Community	470	100
GLENDORA ISLANDS -U	City/Community	153	0
HACIENDA HEIGHTS -U	City/Community	53,028	15,278
HAWAIIAN GARDENS	City/Community	14,902	8,538
HERMOSA BEACH	City/Community	18,330	2,356
IRWINDALE	City/Community	1,471	560
LA CANADA FLINTRIDGE	City/Community	20,192	2,173
LA CRESCENTA-MONTROSE -U	City/Community	18,371	4,211
LA HABRA HEIGHTS	City/Community	5,402	509
LA MIRADA	City/Community	45,156	10,278
LA PUENTE	City/Community	40,977	20,362
LA RAMBLA -U	City/Community	1,637	565
LA VERNE	City/Community	31,189	6,951
LADERA HEIGHTS -U	City/Community	6,530	627
LAKEVIEW TERRACE - LAKEVIEW -U	City/Community	6	0
LAWNDALE	City/Community	31,653	15,718
LENNOX -U	City/Community	23,190	16,180
LITTLEROCK-PEARBLOSSOM-SUN VILLAGE - LONGVIEW/LLANO -U	City/Community	14,648	6,180
LOMITA	City/Community	19,852	7,090
LONG BEACH ISLANDS -U	City/Community	1,323	186
MALIBU	City/Community	12,405	1,681
MALIBU ISLANDS -U	City/Community	3,994	461
MANHATTAN BEACH	City/Community	34,025	3,251
MARINA DEL REY - SUP DIST 2 -U	City/Community	270	61
MARINA DEL REY - SUP DIST 4 -U	City/Community	8,176	1,331
MAYWOOD	City/Community	27,988	19,017
MONROVIA	City/Community	36,525	14,418
MONROVIA-ARCADIA-DUARTE - ISLANDS -U	City/Community	17,410	5,799

	•	•	
NORTH CLAREMONT ISLANDS - SUP DIST 1 -U	City/Community	406	165
NORTH CLAREMONT ISLANDS - SUP DIST 5 -U	City/Community	473	0
NORTHEAST SAN DIMAS ISLANDS -U	City/Community	1,195	191
NORTHEAST WHITTIER ISLANDS - SUP DIST 1 -U	City/Community		
NORTHEAST WHITTIER ISLANDS - SUP DIST 4 -U	City/Community	1,115	134
NORTHWEST WHITTIER - SUP DIST 1 -U	City/Community	1,305	204
NORTHWEST WHITTIER - SUP DIST 4 -U	City/Community	3,051	561
NORWALK-CERRITOS - ISLANDS -U	City/Community	289	140
OAT MOUNTAIN -U	City/Community	979	182
QUARTZ HILL - DEL SUR/GREEN VALLEY/LEONA VALLEY -U	City/Community	16,256	5,582
RANCHO PALOS VERDES	City/Community	40,790	4,455
ROLLING HILLS ESTATES	City/Community	7,657	788
ROWLAND HEIGHTS - SUP DIST 4 -U	City/Community	47,704	16,071
ROWLAND HEIGHTS -U	City/Community	2,343	610
SAN DIMAS	City/Community	33,853	6,901
SAN FERNANDO	City/Community	23,494	11,993
SAN GABRIEL	City/Community	38,545	16,907
SAN MARINO	City/Community	12,966	1,397
SANTA FE SPRINGS	City/Community	16,578	6,166
SIERRA MADRE	City/Community	10,451	1,680
SIGNAL HILL	City/Community	9,219	3,446
SOUTH ANTELOPE VALLEY -U	City/Community	8,959	3,159
SOUTH EL MONTE	City/Community	20,919	12,601
SOUTH PASADENA	City/Community	24,117	5,377
SOUTH SAN GABRIEL -U	City/Community	8,211	2,981
SOUTH SAN JOSE HILLS -U	City/Community	20,061	9,084
SOUTH SLOPE-SAN GABRIEL MTS -U	City/Community	1,047	351
SOUTH WHITTIER -U	City/Community	54,821	21,696
TEMPLE CITY	City/Community	32,796	10,677
TOPANGA CANYON -U	City/Community	6,431	1,043
TORRANCE	City/Community	136,689	33,240

	•	•		
VALINDA -U	City/Community	19,102	6,966	
VETERANS ADMIN CENTER-SAWTELLE -U	City/Community	146	36	
VIEW PARK-WINDSOR HILLS -U	City/Community	10,913	2,267	
WALNUT	City/Community	29,963	5,127	
WALNUT PARK -U	City/Community	16,180	8,799	
WEST ANTELOPE VALLEY - ELIZABETH LAKE/GREEN VALLEY -U	City/Community	3,656	1,100	
WEST CANYON COUNTRY - BOUQUET CANYON/FORREST PARK -U	City/Community	13,027	3,235	
WEST CARSON - HARBOR GATEWAY - SUP DIST 2 -U	City/Community	20,372	6,435	
WEST CARSON - HARBOR GATEWAY - SUP DIST 4 -U	City/Community	39	0	
WEST CHATSWORTH - SUP DIST 3 -U	City/Community	739	78	
WEST CHATSWORTH - SUP DIST 5 -U	City/Community	1,614	347	
WEST COMPTON -U	City/Community	5,411	2,751	
WEST HOLLYWOOD	City/Community	35,487	14,565	
WEST POMONA ISLANDS -U	City/Community	273	0	
WEST PUENTE VALLEY -U	City/Community	22,932	9,428	
WEST SANTA CLARITA VALLEY - STEVENSON RANCH -U	City/Community	10,361	1,077	
WEST WHITTIER-LOS NIETOS -U	City/Community	26,042	10,534	
WESTFIELD -U	City/Community	1,925	174	
WESTLAKE VILLAGE	City/Community	8,655	1,001	
WESTLAKE VILLAGE - TRIUNFO CANYON -U	City/Community	1,053	267	
WHITTIER NARROWS -U	City/Community	1,638	1,101	
WILLOWBROOK -U	City/Community	36,998	24,498	
Grand Total:		2,340,594	862,695	36.86 % Low/Mod

#### Identification

Project No.: 602011-18 Jurisdiction: Countywide

Project Title: Capacity Building LMH

Operating Agency: CDD Division
Subrecipient Type: Division of CDC

## Eligibility

Activity Code: 01 Acquisition

**Eligibility Citation:** 570.201(a)

National Objective: LMH Low/Mod Housing

**Natl. Obj. Citation** 570.208(a)(3)

#### Performance Measurements

Objective: Decent Housing
Outcome: Affordability

# Goals and Measurements

Priority Need: Housing

Proposed Accomplishments (Quantity): 28
Performance Indicator: Housing Units

#### Funding

HUD Formula Grant Funding Source: CDBG Amount: \$196,139

#### **Project Summary**

This new project will increase the capacity of public and non-profit organizations to carry out eligible neighborhood revitalization activities by providing or improving residential structures which are occupied by low- and moderate-income households.

This project will assist public and non-profit organizations that implement projects to provide or improve housing for low- and moderate-income households.

#### Service Area

Region	<u>Type</u>	<u>Population</u>	Low/Mod Pop
ACTON-MINT CANYON - AGUA DULCE/LAKEVIEW/VASQUEZ ROCKS -U	City/Community	10,995	2,124
AGOURA - CALABASAS - ADJACENT/CALABASAS HIGHLANDS -U	City/Community	5,775	795
AGOURA HILLS	City/Community	20,303	2,317
ALONDRA PARK -U	City/Community	10,951	5,346
ALTADENA -U	City/Community	41,613	12,268
ARCADIA	City/Community	52,375	13,855
ATHENS-WEST ATHENS-WESTMONT -U	City/Community	40,698	27,623
AVALON	City/Community	3,115	1,307
AVOCADO HEIGHTS-BASSETT - SUP DIST 1 -U	City/Community	13,084	5,039
AVOCADO HEIGHTS-BASSETT -U	City/Community	1,938	1,340
AZUSA	City/Community	42,388	20,628
AZUSA - SUP DIST 1 -U	City/Community		
AZUSA -U	City/Community	396	123

BELL	City/Community	36,130	23,905
BELL GARDENS	City/Community	43,594	29,758
BEVERLY HILLS	City/Community	33,792	7,133
BRADBURY	City/Community	862	111
CALABASAS	City/Community	20,044	2,509
CASTAIC-VAL VERDE -U	City/Community	15,047	2,630
CERRITOS	City/Community	51,415	9,237
CHANNEL ISLANDS -U	City/Community	317	161
CHARTER OAK - ISLANDS -U	City/Community	7,983	1,909
CLAREMONT	City/Community	28,828	6,310
CLAREMONT - SUP DIST 1 -U	City/Community	356	52
CLAREMONT -U	City/Community	160	19
COMMERCE	City/Community	12,481	6,874
COVINA	City/Community	46,565	15,592
COVINA ISLANDS - CITRUS - SUP DIST 1 -U	City/Community	9,257	3,583
COVINA ISLANDS - CITRUS - SUP DIST 5 -U	City/Community	9,073	3,338
CUDAHY	City/Community	24,197	17,018
CULVER CITY	City/Community	38,293	10,283
DEL AIRE -U	City/Community	8,956	2,430
DIAMOND BAR	City/Community	56,237	10,725
DUARTE	City/Community	20,994	7,396
EAST ANTELOPE VALLEY - LAKE LOS ANGELES/ROOSEVELT -U	City/Community	14,669	7,292
EAST AZUSA ISLANDS - SUP DIST 1 -U	City/Community	14,887	5,220
EAST AZUSA ISLANDS - SUP DIST 5 -U	City/Community	4,540	1,258
EAST CANYON COUNTRY - LANG/SULPHUR SPRINGS -U	City/Community	2,735	257
EAST CARSON -U	City/Community	2,530	575
EAST COMPTON -U	City/Community	13,580	8,467
EAST LA MIRADA -U	City/Community	9,505	2,674
EAST LOS ANGELES - BELVEDERE/CITY TERRACE/EASTMONT -U	City/Community	125,815	84,216
EAST PASADENA -U	City/Community	9,205	2,484
EAST SAN GABRIEL -U	City/Community	20,331	7,302

	•	•	
EL SEGUNDO	City/Community	15,946	2,787
FLORENCE-FIRESTONE -U	City/Community	60,120	44,976
FRANKLIN CANYON -U	City/Community		
GLENDORA ISLANDS - SUP DIST 5 -U	City/Community	470	100
GLENDORA ISLANDS -U	City/Community	153	0
HACIENDA HEIGHTS -U	City/Community	53,028	15,278
HAWAIIAN GARDENS	City/Community	14,902	8,538
HERMOSA BEACH	City/Community	18,330	2,356
IRWINDALE	City/Community	1,471	560
LA CANADA FLINTRIDGE	City/Community	20,192	2,173
LA CRESCENTA-MONTROSE -U	City/Community	18,371	4,211
LA HABRA HEIGHTS	City/Community	5,402	509
LA MIRADA	City/Community	45,156	10,278
LA PUENTE	City/Community	40,977	20,362
LA RAMBLA -U	City/Community	1,637	565
LA VERNE	City/Community	31,189	6,951
LADERA HEIGHTS -U	City/Community	6,530	627
LAKEVIEW TERRACE - LAKEVIEW -U	City/Community	6	0
LAWNDALE	City/Community	31,653	15,718
LENNOX -U	City/Community	23,190	16,180
LITTLEROCK-PEARBLOSSOM-SUN VILLAGE - LONGVIEW/LLANO -U	City/Community	14,648	6,180
LOMITA	City/Community	19,852	7,090
LONG BEACH ISLANDS -U	City/Community	1,323	186
MALIBU	City/Community	12,405	1,681
MALIBU ISLANDS -U	City/Community	3,994	461
MANHATTAN BEACH	City/Community	34,025	3,251
MARINA DEL REY - SUP DIST 2 -U	City/Community	270	61
MARINA DEL REY - SUP DIST 4 -U	City/Community	8,176	1,331
MAYWOOD	City/Community	27,988	19,017
MONROVIA	City/Community	36,525	14,418
MONROVIA-ARCADIA-DUARTE - ISLANDS -U	City/Community	17,410	5,799

	•	•	
NORTH CLAREMONT ISLANDS - SUP DIST 1 -U	City/Community	406	165
NORTH CLAREMONT ISLANDS - SUP DIST 5 -U	City/Community	473	0
NORTHEAST SAN DIMAS ISLANDS -U	City/Community	1,195	191
NORTHEAST WHITTIER ISLANDS - SUP DIST 1 -U	City/Community		
NORTHEAST WHITTIER ISLANDS - SUP DIST 4 -U	City/Community	1,115	134
NORTHWEST WHITTIER - SUP DIST 1 -U	City/Community	1,305	204
NORTHWEST WHITTIER - SUP DIST 4 -U	City/Community	3,051	561
NORWALK-CERRITOS - ISLANDS -U	City/Community	289	140
OAT MOUNTAIN -U	City/Community	979	182
QUARTZ HILL - DEL SUR/GREEN VALLEY/LEONA VALLEY -U	City/Community	16,256	5,582
RANCHO PALOS VERDES	City/Community	40,790	4,455
ROLLING HILLS ESTATES	City/Community	7,657	788
ROWLAND HEIGHTS - SUP DIST 4 -U	City/Community	47,704	16,071
ROWLAND HEIGHTS -U	City/Community	2,343	610
SAN DIMAS	City/Community	33,853	6,901
SAN FERNANDO	City/Community	23,494	11,993
SAN GABRIEL	City/Community	38,545	16,907
SAN MARINO	City/Community	12,966	1,397
SANTA FE SPRINGS	City/Community	16,578	6,166
SIERRA MADRE	City/Community	10,451	1,680
SIGNAL HILL	City/Community	9,219	3,446
SOUTH ANTELOPE VALLEY -U	City/Community	8,959	3,159
SOUTH EL MONTE	City/Community	20,919	12,601
SOUTH PASADENA	City/Community	24,117	5,377
SOUTH SAN GABRIEL -U	City/Community	8,211	2,981
SOUTH SAN JOSE HILLS -U	City/Community	20,061	9,084
SOUTH SLOPE-SAN GABRIEL MTS -U	City/Community	1,047	351
SOUTH WHITTIER -U	City/Community	54,821	21,696
TEMPLE CITY	City/Community	32,796	10,677
TOPANGA CANYON -U	City/Community	6,431	1,043
TORRANCE	City/Community	136,689	33,240

	•	•		
VALINDA -U	City/Community	19,102	6,966	
VETERANS ADMIN CENTER-SAWTELLE -U	City/Community	146	36	
VIEW PARK-WINDSOR HILLS -U	City/Community	10,913	2,267	
WALNUT	City/Community	29,963	5,127	
WALNUT PARK -U	City/Community	16,180	8,799	
WEST ANTELOPE VALLEY - ELIZABETH LAKE/GREEN VALLEY -U	City/Community	3,656	1,100	
WEST CANYON COUNTRY - BOUQUET CANYON/FORREST PARK -U	City/Community	13,027	3,235	
WEST CARSON - HARBOR GATEWAY - SUP DIST 2 -U	City/Community	20,372	6,435	
WEST CARSON - HARBOR GATEWAY - SUP DIST 4 -U	City/Community	39	0	
WEST CHATSWORTH - SUP DIST 3 -U	City/Community	739	78	
WEST CHATSWORTH - SUP DIST 5 -U	City/Community	1,614	347	
WEST COMPTON -U	City/Community	5,411	2,751	
WEST HOLLYWOOD	City/Community	35,487	14,565	
WEST POMONA ISLANDS -U	City/Community	273	0	
WEST PUENTE VALLEY -U	City/Community	22,932	9,428	
WEST SANTA CLARITA VALLEY - STEVENSON RANCH -U	City/Community	10,361	1,077	
WEST WHITTIER-LOS NIETOS -U	City/Community	26,042	10,534	
WESTFIELD -U	City/Community	1,925	174	
WESTLAKE VILLAGE	City/Community	8,655	1,001	
WESTLAKE VILLAGE - TRIUNFO CANYON -U	City/Community	1,053	267	
WHITTIER NARROWS -U	City/Community	1,638	1,101	
WILLOWBROOK -U	City/Community	36,998	24,498	
Grand Total:		2,340,594	862,695	36.86 % Low/Mod

#### Identification

Project No.: A00950-18 Jurisdiction: Countywide

Project Title: Section 108 Project Administration

Operating Agency: CDD Division
Subrecipient Type: Division of CDC

**Eligibility** 

Activity Code: 19F Repayments of Section 108 Loan Principal

**Eligibility Citation:** 570.705(c)

National Objective: EXE Exempt

Natl. Obj. Citation N/A

Performance Measurements

Objective: N/A
Outcome: N/A

**Goals and Measurements** 

Priority Need: CD - Other

Proposed Accomplishments (Quantity):  $\,0\,$ 

Performance Indicator: Other

**Funding** 

HUD Formula Grant Funding Source: CDBG Amount: \$35,480

#### **Project Summary**

This Exhibit A provides funding for staff costs directly associated with the administration of the Section 108 loan program.

#### Identification

Project No.: E96601-18 Jurisdiction: Countywide

**Project Title:** S. Mark Taper Foundation Shelter Resource Bank

Operating Agency: Shelter Partnership, Inc.

Subrecipient Type: CBO

Eligibility

Activity Code: 03T Operating Costs of Homeless/AIDS Patients Programs

Eligibility Citation: 570.201(e)

National Objective: LMC Low/Mod Limited Clientele

Natl. Obj. Citation 570.208(a)(2) (i)(A)

Performance Measurements

Objective: Suitable Living Environment
Outcome: Availability/Accessibility

Goals and Measurements

Priority Need: Homelessness

Proposed Accomplishments (Quantity): 100,000

Performance Indicator: People (General)

**Funding** 

HUD Formula Grant Funding Source: CDBG Amount: \$170,000

#### **Project Summary**

This project provides funding to support the S. Mark Taper Foundation Shelter Resource Bank which solicits and distributes new excess merchandise orders, free of charge, to more than 200 homeless service agencies and agencies serving impoverished people each year throughout the unincoporated areas of the County of Los Angeles. The cities of Malibu (\$50,000), Arcadia (\$10,000) and Temple City (\$10,000) are also contributing to this countywide effort.

#### Service Area

Region	<u>Type</u>	<u>Population</u>	Low/Mod Pop	
District 1 - Unincorporated	Unincorporated District	259,039	173,249	
District 2 - Unincorporated	Unincorporated District	234,479	154,899	
District 3 - Unincorporated	Unincorporated District	26,449	5,071	
District 4 - Unincorporated	Unincorporated District	202,050	90,747	
District 5 - Unincorporated	Unincorporated District	302,654	112,829	
Grand Total:		1,024,671	536,795	52.39 % Low/Mod

#### Identification

Project No.: REHAB0-18 Jurisdiction: Countywide

Project Title: Rehab Administration
Operating Agency: CDD Division
Subrecipient Type: Division of CDC

Eligibility

Activity Code: 14H Rehabilitation Administration

**Eligibility Citation:** 570.202

National Objective: LMH Low/Mod Housing

**Natl. Obj. Citation** 570.208(a)(3)

Performance Measurements

Objective: Decent Housing
Outcome: Affordability

**Goals and Measurements** 

Priority Need: Housing

Proposed Accomplishments (Quantity): 34
Performance Indicator: Housing Units

**Funding** 

HUD Formula Grant Funding Source: CDBG Amount: \$58,854

#### **Project Summary**

This project will provide for the activity delivery costs directly related to carrying out housing rehabilitation activities, and will assist public and non-profit organizations that implement projects to provide or improve housing for low- and moderate-income households.

#### Service Area

Region	<u>Type</u>	<u>Population</u>	Low/Mod Pop
ACTON-MINT CANYON - AGUA DULCE/LAKEVIEW/VASQUEZ ROCKS -U	City/Community	10,995	2,124
AGOURA - CALABASAS - ADJACENT/CALABASAS HIGHLANDS -U	City/Community	5,775	795
AGOURA HILLS	City/Community	20,303	2,317
ALONDRA PARK -U	City/Community	10,951	5,346
ALTADENA -U	City/Community	41,613	12,268
ARCADIA	City/Community	52,375	13,855
ATHENS-WEST ATHENS-WESTMONT -U	City/Community	40,698	27,623
AVALON	City/Community	3,115	1,307
AVOCADO HEIGHTS-BASSETT - SUP DIST 1 -U	City/Community	13,084	5,039
AVOCADO HEIGHTS-BASSETT -U	City/Community	1,938	1,340
AZUSA	City/Community	42,388	20,628
AZUSA - SUP DIST 1 -U	City/Community		
AZUSA -U	City/Community	396	123
BELL	City/Community	36,130	23,905

BELL GARDENS	City/Community	43,594	29,758
BEVERLY HILLS	City/Community	33,792	7,133
BRADBURY	City/Community	862	111
CALABASAS	City/Community	20,044	2,509
CASTAIC-VAL VERDE -U	City/Community	15,047	2,630
CERRITOS	City/Community	51,415	9,237
CHANNEL ISLANDS -U	City/Community	317	161
CHARTER OAK - ISLANDS -U	City/Community	7,983	1,909
CLAREMONT	City/Community	28,828	6,310
CLAREMONT - SUP DIST 1 -U	City/Community	356	52
CLAREMONT -U	City/Community	160	19
COMMERCE	City/Community	12,481	6,874
COVINA	City/Community	46,565	15,592
COVINA ISLANDS - CITRUS - SUP DIST 1 -U	City/Community	9,257	3,583
COVINA ISLANDS - CITRUS - SUP DIST 5 -U	City/Community	9,073	3,338
CUDAHY	City/Community	24,197	17,018
CULVER CITY	City/Community	38,293	10,283
DEL AIRE -U	City/Community	8,956	2,430
DIAMOND BAR	City/Community	56,237	10,725
DUARTE	City/Community	20,994	7,396
EAST ANTELOPE VALLEY - LAKE LOS ANGELES/ROOSEVELT -U	City/Community	14,669	7,292
EAST AZUSA ISLANDS - SUP DIST 1 -U	City/Community	14,887	5,220
EAST AZUSA ISLANDS - SUP DIST 5 -U	City/Community	4,540	1,258
EAST CANYON COUNTRY - LANG/SULPHUR SPRINGS -U	City/Community	2,735	257
EAST CARSON -U	City/Community	2,530	575
EAST COMPTON -U	City/Community	13,580	8,467
EAST LA MIRADA -U	City/Community	9,505	2,674
EAST LOS ANGELES - BELVEDERE/CITY TERRACE/EASTMONT -U	City/Community	125,815	84,216
EAST PASADENA -U	City/Community	9,205	2,484
EAST SAN GABRIEL -U	City/Community	20,331	7,302
EL SEGUNDO	City/Community	15,946	2,787

FLORENCE-FIRESTONE -U	City/Community	60,120	44,976
FRANKLIN CANYON -U	City/Community		
GLENDORA ISLANDS - SUP DIST 5 -U	City/Community	470	100
GLENDORA ISLANDS -U	City/Community	153	0
HACIENDA HEIGHTS -U	City/Community	53,028	15,278
HAWAIIAN GARDENS	City/Community	14,902	8,538
HERMOSA BEACH	City/Community	18,330	2,356
IRWINDALE	City/Community	1,471	560
LA CANADA FLINTRIDGE	City/Community	20,192	2,173
LA CRESCENTA-MONTROSE -U	City/Community	18,371	4,211
LA HABRA HEIGHTS	City/Community	5,402	509
LA MIRADA	City/Community	45,156	10,278
LA PUENTE	City/Community	40,977	20,362
LA RAMBLA -U	City/Community	1,637	565
LA VERNE	City/Community	31,189	6,951
LADERA HEIGHTS -U	City/Community	6,530	627
LAKEVIEW TERRACE - LAKEVIEW -U	City/Community	6	0
LAWNDALE	City/Community	31,653	15,718
LENNOX -U	City/Community	23,190	16,180
LITTLEROCK-PEARBLOSSOM-SUN VILLAGE - LONGVIEW/LLANO -U	City/Community	14,648	6,180
LOMITA	City/Community	19,852	7,090
LONG BEACH ISLANDS -U	City/Community	1,323	186
MALIBU	City/Community	12,405	1,681
MALIBU ISLANDS -U	City/Community	3,994	461
MANHATTAN BEACH	City/Community	34,025	3,251
MARINA DEL REY - SUP DIST 2 -U	City/Community	270	61
MARINA DEL REY - SUP DIST 4 -U	City/Community	8,176	1,331
MAYWOOD	City/Community	27,988	19,017
MONROVIA	City/Community	36,525	14,418
MONROVIA-ARCADIA-DUARTE - ISLANDS -U	City/Community	17,410	5,799
NORTH CLAREMONT ISLANDS - SUP DIST 1 -U	City/Community	406	165

NORTH CLAREMONT ISLANDS - SUP DIST 5 -U	City/Community	473	0
NORTHEAST SAN DIMAS ISLANDS -U	City/Community	1,195	191
NORTHEAST WHITTIER ISLANDS - SUP DIST 1 -U	City/Community		
NORTHEAST WHITTIER ISLANDS - SUP DIST 4 -U	City/Community	1,115	134
NORTHWEST WHITTIER - SUP DIST 1 -U	City/Community	1,305	204
NORTHWEST WHITTIER - SUP DIST 4 -U	City/Community	3,051	561
NORWALK-CERRITOS - ISLANDS -U	City/Community	289	140
OAT MOUNTAIN -U	City/Community	979	182
QUARTZ HILL - DEL SUR/GREEN VALLEY/LEONA VALLEY -U	City/Community	16,256	5,582
RANCHO PALOS VERDES	City/Community	40,790	4,455
ROLLING HILLS ESTATES	City/Community	7,657	788
ROWLAND HEIGHTS - SUP DIST 4 -U	City/Community	47,704	16,071
ROWLAND HEIGHTS -U	City/Community	2,343	610
SAN DIMAS	City/Community	33,853	6,901
SAN FERNANDO	City/Community	23,494	11,993
SAN GABRIEL	City/Community	38,545	16,907
SAN MARINO	City/Community	12,966	1,397
SANTA FE SPRINGS	City/Community	16,578	6,166
SIERRA MADRE	City/Community	10,451	1,680
SIGNAL HILL	City/Community	9,219	3,446
SOUTH ANTELOPE VALLEY -U	City/Community	8,959	3,159
SOUTH EL MONTE	City/Community	20,919	12,601
SOUTH PASADENA	City/Community	24,117	5,377
SOUTH SAN GABRIEL -U	City/Community	8,211	2,981
SOUTH SAN JOSE HILLS -U	City/Community	20,061	9,084
SOUTH SLOPE-SAN GABRIEL MTS -U	City/Community	1,047	351
SOUTH WHITTIER -U	City/Community	54,821	21,696
TEMPLE CITY	City/Community	32,796	10,677
TOPANGA CANYON -U	City/Community	6,431	1,043
TORRANCE	City/Community	136,689	33,240
VALINDA -U	City/Community	19,102	6,966

		,		
VETERANS ADMIN CENTER-SAWTELLE -U	City/Community	146	36	
VIEW PARK-WINDSOR HILLS -U	City/Community	10,913	2,267	
WALNUT	City/Community	29,963	5,127	
WALNUT PARK -U	City/Community	16,180	8,799	
WEST ANTELOPE VALLEY - ELIZABETH LAKE/GREEN VALLEY -U	City/Community	3,656	1,100	
WEST CANYON COUNTRY - BOUQUET CANYON/FORREST PARK -U	City/Community	13,027	3,235	
WEST CARSON - HARBOR GATEWAY - SUP DIST 2 -U	City/Community	20,372	6,435	
WEST CARSON - HARBOR GATEWAY - SUP DIST 4 -U	City/Community	39	0	
WEST CHATSWORTH - SUP DIST 3 -U	City/Community	739	78	
WEST CHATSWORTH - SUP DIST 5 -U	City/Community	1,614	347	
WEST COMPTON -U	City/Community	5,411	2,751	
WEST HOLLYWOOD	City/Community	35,487	14,565	
WEST POMONA ISLANDS -U	City/Community	273	0	
WEST PUENTE VALLEY -U	City/Community	22,932	9,428	
WEST SANTA CLARITA VALLEY - STEVENSON RANCH -U	City/Community	10,361	1,077	
WEST WHITTIER-LOS NIETOS -U	City/Community	26,042	10,534	
WESTFIELD -U	City/Community	1,925	174	
WESTLAKE VILLAGE	City/Community	8,655	1,001	
WESTLAKE VILLAGE - TRIUNFO CANYON -U	City/Community	1,053	267	
WHITTIER NARROWS -U	City/Community	1,638	1,101	
WILLOWBROOK -U	City/Community	36,998	24,498	
Grand Total:		2,340,594	862,695	36.86 % Low/Mod

# **ESG**

#### Identification

Project No.: 602012-18 Jurisdiction: ESG
Project Title: Homeless Management Information Systems (HMIS)

Operating Agency: Los Angeles Homeless Services Authority

Subrecipient Type: Other Public Agency

**Eligibility** 

Activity Code: 03T Operating Costs of Homeless/AIDS Patients Programs

**Eligibility Citation:** 576

National Objective: EXE Exempt

Natl. Obj. Citation N/A

#### Performance Measurements

Objective: Suitable Living Environment
Outcome: Availability/Accessibility

#### Goals and Measurements

Priority Need: Homelessness

Proposed Accomplishments (Quantity): 10,000

Performance Indicator: Persons who are

Homeless

#### **Funding**

HUD Formula Grant Funding Source: ESG Amount: \$116,487

#### **Project Summary**

This continuing project provides the Los Angeles Homeless Services Authority (LAHSA) with funding for the collection, evaluation, and reporting of client-level data through the Homeless Management Information System (HMIS).

LAHSA provides agencies participating in the Continuum of Care, who receive Emergency Solutions Grant (ESG) funds with project management, data migration, and data integrity services, end users training, reporting services and technical support to ensure compliance with the ESG regulations. This is a County-wide activity.

ESG funds will be used to pay for personnel and non-personnel costs.

#### Identification

Project No.: 602013-18 Jurisdiction: ESG

Project Title: Rapid Re-Housing

Operating Agency: Los Angeles Homeless Services Authority

Subrecipient Type: Other Public Agency

**Eligibility** 

Activity Code: 05Q Subsistence Payments

**Eligibility Citation:** 576

National Objective: EXE Exempt

Natl. Obj. Citation N/A

#### Performance Measurements

Objective: Suitable Living Environment
Outcome: Availability/Accessibility

#### Goals and Measurements

Priority Need: Homelessness

Proposed Accomplishments (Quantity): 500
Performance Indicator: Persons who are
Homeless

**Funding** 

HUD Formula Grant Funding Source: ESG Amount: \$375,088

#### **Project Summary**

This continuing projects provides funding for rapid-rehousing activities through the Homeless Family Solutions System located throughout the County for families who are homeless or in the homeless shelter system. Services include assessment and stabilization case management and support and advisory services such as housing search assistance, mediation, transportation, and referrals to long-term housing programs and other mainstream resources.

The program also provides financial assistance for security deposits, moving expenses, utility deposit and payment in arrears, and short-term rental assistance.

Funds will be used to pay for non-personnel costs.

#### Identification

Project No.: 602014-18 Jurisdiction: ESG

Project Title: Shelter Operations

Operating Agency: Los Angeles Homeless Services Authority

Subrecipient Type: Other Public Agency

**Eligibility** 

Activity Code: 03T Operating Costs of Homeless/AIDS Patients Programs

Eligibility Citation: 576

National Objective: EXE Exempt

Natl. Obj. Citation N/A

Performance Measurements

Objective: Suitable Living Environment
Outcome: Availability/Accessibility

Goals and Measurements

Priority Need: Homelessness

Proposed Accomplishments (Quantity): 4,000
Performance Indicator: Persons who are
Homeless

**Funding** 

HUD Formula Grant Funding Source: ESG Amount: \$1,133,649

#### **Project Summary**

This continuing funding provides funding to LAHSA and its ESG-funded subrecipients for operating costs for the program's emergency shelter and winter shelter services.

#### Identification

Project No.: 602015-18 Jurisdiction: ESG

Project Title: Street Outreach

Operating Agency: Los Angeles Homeless Services Authority

Subrecipient Type: Other Public Agency

**Eligibility** 

Activity Code: 03T Operating Costs of Homeless/AIDS Patients Programs

**Eligibility Citation:** 576

National Objective: EXE Exempt

Natl. Obj. Citation N/A

#### Performance Measurements

Objective: Suitable Living Environment
Outcome: Availability/Accessibility

#### Goals and Measurements

Priority Need: Homelessness

Proposed Accomplishments (Quantity): 2,000
Performance Indicator: Persons who are
Homeless

#### **Funding**

HUD Formula Grant Funding Source: ESG Amount: \$102,770

#### **Project Summary**

This continuing activity will ensure that LAHSA staff who are on the Emergency Response Team (ERT) are in compliance with all regulations pertinent under the Emergency Solutions Grant (ESG) program which includes monitoring of sub-recipients.

The ERT staff provides street outreach to homeless persons residing in encampments, make shift campgrounds in urban, remote and rural areas, as well as, precariously housed families residing in hotels and motels. The purpose of the ERT is to engage these identified persons with the objective of directing them to the Homeless Family Solutions Center site throughout the County or moving them into shelters.

#### Identification

Project No.: 602016-18 Jurisdiction: ESG

Project Title: Emergency Solutions Grant Administration

Operating Agency: Los Angeles Homeless Services Authority

Subrecipient Type: Other Public Agency

**Eligibility** 

Activity Code: 21A General Program Administration

**Eligibility Citation:** 576

National Objective: EXE Exempt

Natl. Obj. Citation N/A

#### Performance Measurements

Objective: Suitable Living Environment
Outcome: Availability/Accessibility

#### Goals and Measurements

Priority Need: Homelessness

Proposed Accomplishments (Quantity): 0

Performance Indicator: Other

Funding

HUD Formula Grant Funding Source: ESG Amount: \$140,107

#### **Project Summary**

This continuing activity provides funding to the Los Angeles Homeless Services Authority to ensure compliance with all regulation pertinent to the administration of the Emergency Solutions Grant (ESG) program, including monitoring of sub-recipients that receive ESG funding and submittal of information needed to comply with statutory reporting requirements.

Funds for this activity will pay for personnel and non-personnel costs.

# Float Loan

#### Identification

Project No.: 600595-18 Jurisdiction: Float Loan

Project Title: County Development Loan Program Operations

Operating Agency: Economic and Housing Development Division

Subrecipient Type: Division of CDC

Eligibility

Activity Code: 18A ED Direct: Direct Financial Assistance to For Profit Business

Eligibility Citation: 570.203(b)

National Objective: LMJ Low/Mod Jobs

Natl. Obj. Citation 570.208(a)(4) (i)(ii)(A)

Performance Measurements

Objective: Creating Economic Opportunity
Outcome: Availability/Accessibility

Goals and Measurements

Priority Need: CD - Economic

Development

Proposed Accomplishments (Quantity): 1

Performance Indicator: Jobs

**Funding** 

HUD Formula Grant Funding Source: CDBG Amount: \$20,000

#### **Project Summary**

This project provides technical assistance to businesses on access to capital including financing for real estate purchase, construction, equipment purchase, inventory financing, and working capital through the County Development Loan Program and other Community Development Commission financing programs the retention and/or creation of low- and moderate-income jobs.

#### Service Area

Region	<u>Type</u>	<u>Population</u>	Low/Mod Pop	
District 1 - Unincorporated	Unincorporated District	259,039	173,249	
District 2 - Unincorporated	Unincorporated District	234,479	154,899	
District 3 - Unincorporated	Unincorporated District	26,449	5,071	
District 4 - Unincorporated	Unincorporated District	202,050	90,747	
District 5 - Unincorporated	Unincorporated District	302,654	112,829	
Grand Total:		1,024,671	536,795	52.39 % Low/Mod

# HOME

#### Identification

Project No.: 600894-18 Jurisdiction: HOME

Project Title: HOME Administration

Operating Agency: Economic and Housing Development Division

Subrecipient Type: Division of CDC

**Eligibility** 

Activity Code: 21H HOME Administration/Planning Costs of PJs

Eligibility Citation: 92.207

National Objective: EXE Exempt

Natl. Obj. Citation N/A

Performance Measurements

Objective: Decent Housing
Outcome: Affordability

**Goals and Measurements** 

Priority Need: Housing

Proposed Accomplishments (Quantity): 0

Performance Indicator: Other

**Funding** 

**HUD Formula Grant Funding Source:** HOME **Amount:** \$1,944,900

#### **Project Summary**

Administrative and planning costs, not to exceed 10% of the HOME Program, to be used for general oversight and coordination, staff and overhead and public information. These funds may be used to support eligible project costs.

#### Service Area

<u>Type</u>	<u>Population</u>	Low/Mod Pop
City/Community	14,648	6,180
City/Community	19,852	7,090
City/Community	1,323	186
City/Community	12,405	1,681
City/Community	3,994	461
City/Community	34,025	3,251
City/Community	270	61
City/Community	8,176	1,331
City/Community	27,988	19,017
City/Community	36,525	14,418
City/Community	17,410	5,799
City/Community	406	165
City/Community	473	0
City/Community	1,195	191
	City/Community	City/Community 19,852 City/Community 1,323 City/Community 12,405 City/Community 3,994 City/Community 270 City/Community 270 City/Community 27,988 City/Community 27,988 City/Community 17,410 City/Community 406 City/Community 473

	•	•	
NORTHEAST WHITTIER ISLANDS - SUP DIST 1 -U	City/Community		
NORTHEAST WHITTIER ISLANDS - SUP DIST 4 -U	City/Community	1,115	134
NORTHWEST WHITTIER - SUP DIST 1 -U	City/Community	1,305	204
NORTHWEST WHITTIER - SUP DIST 4 -U	City/Community	3,051	561
NORWALK-CERRITOS - ISLANDS -U	City/Community	289	140
OAT MOUNTAIN -U	City/Community	979	182
QUARTZ HILL - DEL SUR/GREEN VALLEY/LEONA VALLEY -U	City/Community	16,256	5,582
RANCHO PALOS VERDES	City/Community	40,790	4,455
ROLLING HILLS ESTATES	City/Community	7,657	788
ROWLAND HEIGHTS - SUP DIST 4 -U	City/Community	47,704	16,071
ROWLAND HEIGHTS -U	City/Community	2,343	610
SAN DIMAS	City/Community	33,853	6,901
SAN FERNANDO	City/Community	23,494	11,993
SAN GABRIEL	City/Community	38,545	16,907
SAN MARINO	City/Community	12,966	1,397
SANTA FE SPRINGS	City/Community	16,578	6,166
SIERRA MADRE	City/Community	10,451	1,680
SIGNAL HILL	City/Community	9,219	3,446
SOUTH ANTELOPE VALLEY -U	City/Community	8,959	3,159
SOUTH EL MONTE	City/Community	20,919	12,601
SOUTH PASADENA	City/Community	24,117	5,377
SOUTH SAN GABRIEL -U	City/Community	8,211	2,981
SOUTH SAN JOSE HILLS -U	City/Community	20,061	9,084
SOUTH SLOPE-SAN GABRIEL MTS -U	City/Community	1,047	351
SOUTH WHITTIER -U	City/Community	54,821	21,696
TEMPLE CITY	City/Community	32,796	10,677
TOPANGA CANYON -U	City/Community	6,431	1,043
TORRANCE	City/Community	136,689	33,240
VALINDA -U	City/Community	19,102	6,966
VETERANS ADMIN CENTER-SAWTELLE -U	City/Community	146	36
VIEW PARK-WINDSOR HILLS -U	City/Community	10,913	2,267

WALNUT	City/Community	29,963	5,127
WALNUT PARK -U	City/Community	16,180	8,799
WEST ANTELOPE VALLEY - ELIZABETH LAKE/GREEN VALLEY -U	City/Community	3,656	1,100
WEST CANYON COUNTRY - BOUQUET CANYON/FORREST PARK -U	City/Community	13,027	3,235
WEST CARSON - HARBOR GATEWAY - SUP DIST 2 -U	City/Community	20,372	6,435
WEST CARSON - HARBOR GATEWAY - SUP DIST 4 -U	City/Community	39	0
WEST CHATSWORTH - SUP DIST 3 -U	City/Community	739	78
WEST CHATSWORTH - SUP DIST 5 -U	City/Community	1,614	347
WEST COMPTON -U	City/Community	5,411	2,751
WEST HOLLYWOOD	City/Community	35,487	14,565
WEST POMONA ISLANDS -U	City/Community	273	0
WEST PUENTE VALLEY -U	City/Community	22,932	9,428
WEST SANTA CLARITA VALLEY - STEVENSON RANCH -U	City/Community	10,361	1,077
WEST WHITTIER-LOS NIETOS -U	City/Community	26,042	10,534
WESTFIELD -U	City/Community	1,925	174
WESTLAKE VILLAGE	City/Community	8,655	1,001
WESTLAKE VILLAGE - TRIUNFO CANYON -U	City/Community	1,053	267
WHITTIER NARROWS -U	City/Community	1,638	1,101
WILLOWBROOK -U	City/Community	36,998	24,498
ACTON-MINT CANYON - AGUA DULCE/LAKEVIEW/VASQUEZ ROCKS -U	City/Community	10,995	2,124
AGOURA - CALABASAS - ADJACENT/CALABASAS HIGHLANDS -U	City/Community	5,775	795
AGOURA HILLS	City/Community	20,303	2,317
ALONDRA PARK -U	City/Community	10,951	5,346
ALTADENA -U	City/Community	41,613	12,268
ARCADIA	City/Community	52,375	13,855
ATHENS-WEST ATHENS-WESTMONT -U	City/Community	40,698	27,623
AVALON	City/Community	3,115	1,307
AVOCADO HEIGHTS-BASSETT - SUP DIST 1 -U	City/Community	13,084	5,039
AVOCADO HEIGHTS-BASSETT -U	City/Community	1,938	1,340
AZUSA	City/Community	42,388	20,628
AZUSA - SUP DIST 1 -U	City/Community		

AZUSA -U	City/Community	396	123
BELL	City/Community	36,130	23,905
BELL GARDENS	City/Community	43,594	29,758
BEVERLY HILLS	City/Community	33,792	7,133
BRADBURY	City/Community	862	111
CALABASAS	City/Community	20,044	2,509
CASTAIC-VAL VERDE -U	City/Community	15,047	2,630
CERRITOS	City/Community	51,415	9,237
CHANNEL ISLANDS -U	City/Community	317	161
CHARTER OAK - ISLANDS -U	City/Community	7,983	1,909
CLAREMONT	City/Community	28,828	6,310
CLAREMONT - SUP DIST 1 -U	City/Community	356	52
CLAREMONT -U	City/Community	160	19
COMMERCE	City/Community	12,481	6,874
COVINA	City/Community	46,565	15,592
COVINA ISLANDS - CITRUS - SUP DIST 1 -U	City/Community	9,257	3,583
COVINA ISLANDS - CITRUS - SUP DIST 5 -U	City/Community	9,073	3,338
CUDAHY	City/Community	24,197	17,018
CULVER CITY	City/Community	38,293	10,283
DEL AIRE -U	City/Community	8,956	2,430
DIAMOND BAR	City/Community	56,237	10,725
DUARTE	City/Community	20,994	7,396
EAST ANTELOPE VALLEY - LAKE LOS ANGELES/ROOSEVELT -U	City/Community	14,669	7,292
EAST AZUSA ISLANDS - SUP DIST 1 -U	City/Community	14,887	5,220
EAST AZUSA ISLANDS - SUP DIST 5 -U	City/Community	4,540	1,258
EAST CANYON COUNTRY - LANG/SULPHUR SPRINGS -U	City/Community	2,735	257
EAST CARSON -U	City/Community	2,530	575
EAST COMPTON -U	City/Community	13,580	8,467
EAST LA MIRADA -U	City/Community	9,505	2,674
EAST LOS ANGELES - BELVEDERE/CITY TERRACE/EASTMONT -U	City/Community	125,815	84,216
EAST PASADENA -U	City/Community	9,205	2,484

2010 2010 / (0.1011 1 1 1 1 1	opooda .	· Ojoot	•	
EAST SAN GABRIEL -U	City/Community	20,331	7,302	
EL SEGUNDO	City/Community	15,946	2,787	
FLORENCE-FIRESTONE -U	City/Community	60,120	44,976	
FRANKLIN CANYON -U	City/Community			
GLENDORA ISLANDS - SUP DIST 5 -U	City/Community	470	100	
GLENDORA ISLANDS -U	City/Community	153	0	
HACIENDA HEIGHTS -U	City/Community	53,028	15,278	
HAWAIIAN GARDENS	City/Community	14,902	8,538	
HERMOSA BEACH	City/Community	18,330	2,356	
IRWINDALE	City/Community	1,471	560	
LA CANADA FLINTRIDGE	City/Community	20,192	2,173	
LA CRESCENTA-MONTROSE -U	City/Community	18,371	4,211	
LA HABRA HEIGHTS	City/Community	5,402	509	
LA MIRADA	City/Community	45,156	10,278	
LA PUENTE	City/Community	40,977	20,362	
LA RAMBLA -U	City/Community	1,637	565	
LA VERNE	City/Community	31,189	6,951	
LADERA HEIGHTS -U	City/Community	6,530	627	
LAKEVIEW TERRACE - LAKEVIEW -U	City/Community	6	0	
LAWNDALE	City/Community	31,653	15,718	
LENNOX -U	City/Community	23,190	16,180	
Grand Total:		2,340,594	862,695	36.86 % Low/Mod

#### Identification

Project No.: 600895-18 Jurisdiction: HOME

Project Title: Single Family Rehabilitation

Operating Agency: Economic and Housing Development Division

Subrecipient Type: Division of CDC

**Eligibility** 

Activity Code: 14A Rehabilitation: Single-Unit Residential

Eligibility Citation: 92.205

National Objective: EXE Exempt

Natl. Obj. Citation N/A

Performance Measurements

Objective: Decent Housing
Outcome: Affordability

**Goals and Measurements** 

Priority Need: Housing

Proposed Accomplishments (Quantity): 20 Performance Indicator: Housing Units

**Funding** 

HUD Formula Grant Funding Source: HOME Amount: \$267,900

#### **Project Summary**

Fund 20 owner occupied single-family units to low income households to address health and safety issues.

#### Identification

Project No.: 600896-18 Jurisdiction: HOME

Project Title: Housing Development

Operating Agency: Economic and Housing Development Division

Subrecipient Type: Division of CDC

Eligibility

Activity Code: 12 Construction of Housing

**Eligibility Citation:** 92.205

National Objective: EXE Exempt

Natl. Obj. Citation N/A

Performance Measurements

Objective: Decent Housing
Outcome: Affordability

**Goals and Measurements** 

Priority Need: Housing

Proposed Accomplishments (Quantity): 63
Performance Indicator: Housing Units

**Funding** 

**HUD Formula Grant Funding Source:** HOME **Amount:** \$2,355,100

#### **Project Summary**

Financial assistance to develop affordable housing in the unincorporated area and participating cities. Funds are provided to for-profit and non-profit developers, including HOME designated Community Housing Development Organizations (CHDO's).

The goal is to complete construction on a total of 63 housing units.

#### Identification

Project No.: 601808-18 Jurisdiction: HOME

Project Title: Home Ownership Program

Operating Agency: Economic and Housing Development Division

Subrecipient Type: Division of CDC

**Eligibility** 

Activity Code: 13 Direct Homeownership Assistance

Eligibility Citation: 92.205

National Objective: EXE Exempt

Natl. Obj. Citation N/A

Performance Measurements

Objective: Decent Housing
Outcome: Affordability

**Goals and Measurements** 

Priority Need: Housing

Proposed Accomplishments (Quantity): 46
Performance Indicator: Households (General)

**Funding** 

HUD Formula Grant Funding Source: HOME Amount: \$2,956,500

**Project Summary** 

Fund 46 downpayment assistance loans to first time homebuyers.

# Section 108 Repayment

#### Identification

Project No.: A98999-18 Jurisdiction: Section 108 Repayment

Project Title: Section 108 Loan Repayment

Operating Agency: CDD Division
Subrecipient Type: Division of CDC

**Eligibility** 

Activity Code: 19F Repayments of Section 108 Loan Principal

**Eligibility Citation:** 570.705(c)

National Objective: EXE Exempt

Natl. Obj. Citation N/A

Performance Measurements

Objective: N/A
Outcome: N/A

Goals and Measurements

Priority Need: CD - Other

Proposed Accomplishments (Quantity): 0

Performance Indicator: Other

**Funding** 

HUD Formula Grant Funding Source: CDBG Amount: \$586,360

#### **Project Summary**

This Repayment Exhibit A contains CDBG funds from cities/borrowers used to repay the Section 108 loans drawn down to date against the Countywide Section 108 Loan Program (excluding Economic and Housing Development Division's Section 108 loan repayment which is described in project 600571).

2018-2023 Consolidated Plan 2018-2019 One-Year Action Plan

# **Urban County Administration**



Community Development Commission of the County of Los Angeles

### **Identification**

Project No. Not Applicable

Project Title Urban County Program Administration

**Subrecipient Type** Division of CDC

### **Eligibility**

**Activity Code** 21A General Program Administration

Eligibility Citation 570.206

National Obj. Planning and Administration

National Obj. Citation 570.208(d)(4)

## **Goals and Accomplishments**

Priority Need CD - Planning & Administration

Proposed Accomplishments (Quantity) See Activity Summary

Performance Indicator Not Applicable

## **Funding**

HUD Formula Grant Funding Source: CDBG Amount: \$4,801,014

## **Activity Summary**

The Community Development Block Grant Division of the Community Development Commission will continue to operate the Urban County Program using CDBG funds. This entails administration of the CDBG and HESG programs through which approximately 167 projects will be implemented by the Commission, as well as various subrecipients. The subrecipients include County Departments, Community Based Organizations, the Los Angeles Homeless Services Authority, and 47 Participating Cities. The Commission will continue to oversee project implementation, including monitoring and providing technical assistance to the subrecipient agency types listed above, environmental review of projects and provision of fair housing services.

## **Geography**

**Location** Countywide

2018-2023 Consolidated Plan 2018-2019 One-Year Action Plan

# **Unprogrammed Funds**



Community Development Commission of the County of Los Angeles

### <u>Identification</u>

Project No. Not Applicable

Project Title Urban County Program Unprogrammed Funds

**Subrecipient Type** Division of CDC

## **Eligibility**

**Activity Code** 22 Unprogrammed Funds

Eligibility Citation Not Applicable
National Obj. Not Applicable
National Obj. Citation Not Applicable

### **Goals and Accomplishments**

**Priority Need** Not Applicable

Proposed Accomplishments (Quantity) See Activity Summary
Performance Indicator Not Applicable

## <u>Funding</u>

HUD Formula Grant Funding Source: CDBG Amount: \$3,461,193.61

## **Activity Summary**

Unallocated 2018-2019 CDBG funds are identified in the following report for participating cities and districts. As funds are programmed during the upcoming year, the 2018-2019 Action Plan will be amended.

## LOS ANGELES URBAN COUNTY 2018-2019 UNPROGRAMMED FUNDS

JURISDICTION		UNPROGRAMMED BALANCE
		DALANCE
Participating Cities		\$0.00
Agoura Hills Arcadia		\$0.00 \$214,368.00
Arcaula Avalon		\$193,907.00
Azusa		\$195,907.00
Bell		\$0.00
Bell Gardens		\$28,902.00
Beverly Hills		\$5,027.00
Calabasas		\$112,486.00
Cerritos		\$68,522.00
Claremont		\$0.80
Commerce		\$0.90
Covina		\$6,000.00
Cudahy		\$500.00
Culver City		\$2,902.00
Diamond Bar		\$0.00
Duarte		\$88,950.00
El Segundo		\$0.00
Hawaiian Gardens		\$32,925.81
Hermosa Beach		\$0.00
Irwindale		\$9,263.00
La Canada Flintridge		\$82.00
La Habra Heights		\$36,679.00
La Mirada		\$99.00
La Puente		\$68,840.00
La Verne		\$114,675.00
Lawndale		\$400.00
Lomita		\$840.74
Malibu		\$134,589.00
Manhattan Beach		\$0.00
Maywood		\$58,476.18
Monrovia		\$0.00
Rancho Palos Verdes		\$52,529.00
Rolling Hills Estates		\$477.00
San Dimas		\$100,874.00
San Fernando		\$24,586.48
San Gabriel		\$20,630.00
San Marino		\$32,310.00
Santa Fe Springs		\$111,381.00
Sierra Madre		\$90,600.00
Signal Hill		\$48,408.00
South El Monte		\$73,675.00
South Pasadena		\$1.00
Temple City		\$0.30
Torrance		\$0.00
Walnut		\$0.00
West Hollywood		\$0.40
Westlake Village		\$12,676.00
	Subtotal	\$1,746,583.61
Supervisorial Districts		
1st District		\$995,583.00
2nd District		\$377,223.00
3rd District		\$23,788.00
4th District		\$153,669.00
5th District		\$164,347.00
	Subtotal	\$1,714,610.00
	Total Unprogrammed	\$3,461,193.61